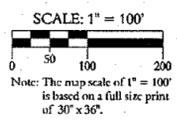
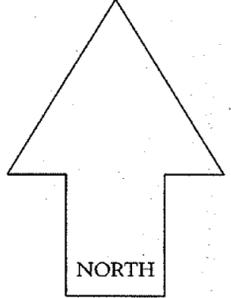
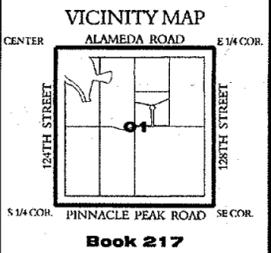


GENERAL NOTES:

- THIS IS A COMPUTER GENERATED DRAWING. FOR ANY REVISIONS PLEASE CONTACT THE SCOTTSDALE RECORDS DEPARTMENT AT (480) 312-2566.
- THE SECTION LINE BEARING AND DISTANCES ARE BASED ON THE CITY OF SCOTTSDALE GPS SURVEY OF SEPTEMBER 1991. BEARINGS ARE NAD 83 GRID. DISTANCES ARE FLATTENED TO GROUND. WHERE NO CORNER WAS FOUND THE DIMENSIONS ARE GIVEN TO CALCULATED SECTION CORNERS AND ARE NOTED AS "CALCULATED" ON THE MAP.

NOTES:



LAND
 QUARTER SECTION MAP
45-58
 SE 1/4 SEC. 11 T4N R5E

2-PP-2008
 1st: 1/25/08

SCOTTSDALE GEOGRAPHIC INFORMATION SYSTEMS
 3629 North Drinkwater Boulevard
 Scottsdale, Arizona 85251

THIS DOCUMENT IS PROVIDED FOR GENERAL INFORMATION PURPOSES ONLY. THE CITY OF SCOTTSDALE DOES NOT WARRANT ITS ACCURACY, COMPLETENESS OR SUITABILITY FOR ANY PARTICULAR PURPOSE. IT SHOULD NOT BE RELIED UPON WITHOUT FIELD VERIFICATION.

45-57

GENERAL NOTES:


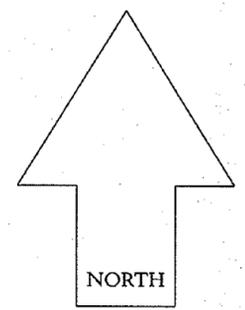
- THIS IS A COMPUTER GENERATED DRAWING. FOR ANY REVISIONS PLEASE CONTACT THE SCOTTSDALE RECORDS DEPARTMENT AT (480) 312-2355.
- THE SECTION LINE BEARING AND DISTANCES ARE BASED ON THE CITY OF SCOTTSDALE GPS SURVEY OF SEPTEMBER 1991. BEARINGS ARE TO GRID. DISTANCES ARE FLATTENED TO GROUND. WHERE NO CORNER WAS FOUND THE DIMENSIONS ARE GIVEN TO CALCULATED SECTION CORNERS AND ARE NOTED AS "CALCULATED" ON THE MAP.

LEGEND:

- RIGHT OF WAY ————
- CENTER LINE - - - - -
- CITY LIMIT LINE - · - · - ·
- WATER MAIN ————
- WATER MAIN - NOT FD - - - - -
- WATER LINE TAP ————
- FIRE HYDRANT ●
- PRESSURE REDUCING VALVE ○
- FIRE HYDRANT VALVE ⊙
- WATER VALVE ⊙
- WATER METER □
- BLOW OFF ●
- AIR RELIEF VALVE ⊙
- BACKFLOW VALVE ⊕
- WATER VAULT □
- CATHODIC PROT. TEST ⊙
- NON-POTABLE MANHOLE ⊙
- NON-POTABLE VALVE ⊕
- LOCATION UNKNOWN. ①
- JOIN EXISTING-LOCATION UNKNOWN. ②
- NOT FD PER Q.S. MAP. ③
- NOT FD PER IMP. PLANS. ④
- NOT FD PER IMP. PLANS AND/OR Q.S. MAP. ⑤
- FD IN FIELD NO REF. ⑥

VICINITY MAP

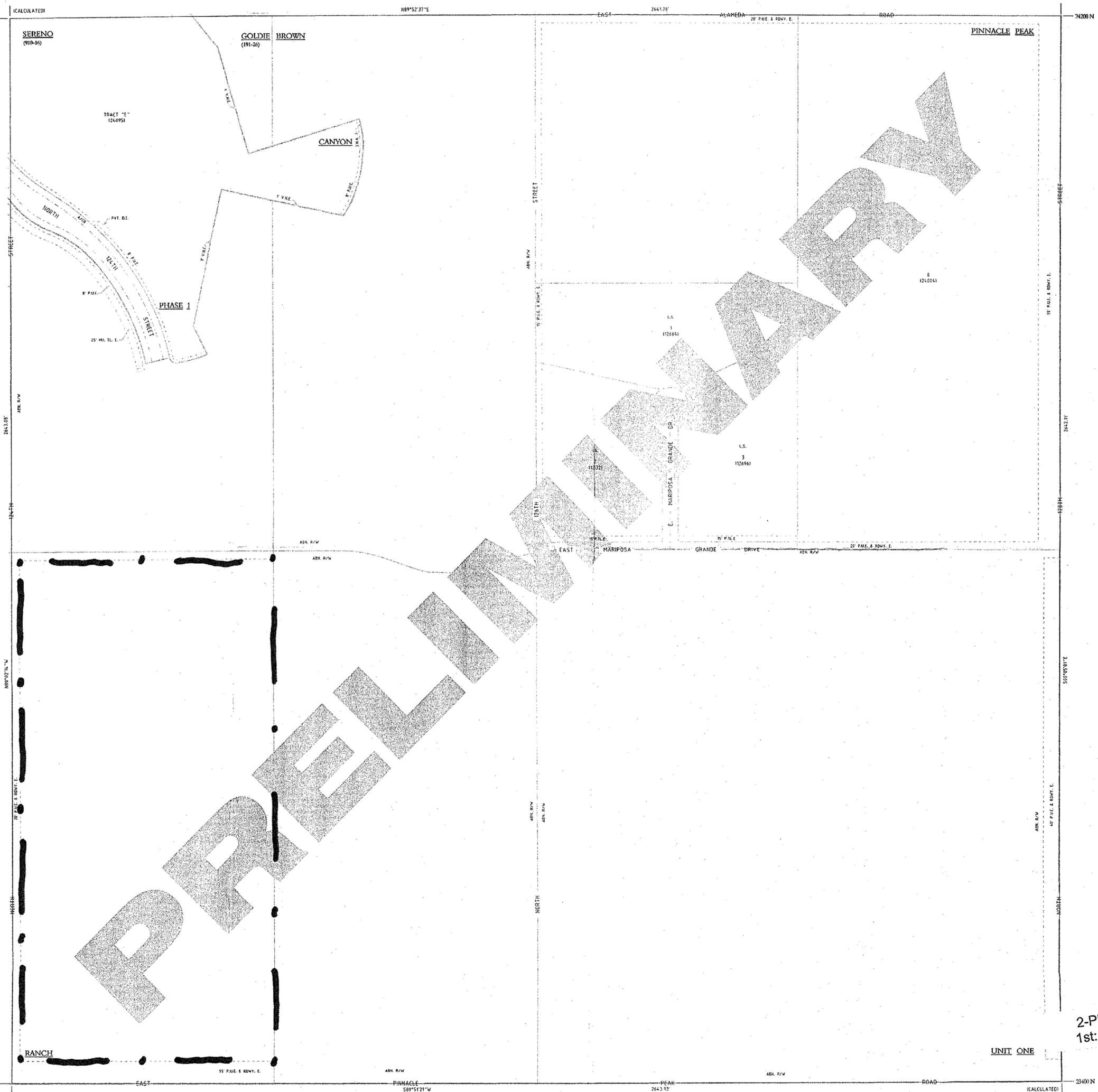
Book 217



WATER
 QUARTER SECTION MAP
45-58
 SE 1/4 SEC. 11 T4N R5E

2-PP-2008
 1st: 1/25/08

SCOTTSDALE GEOGRAPHIC INFORMATION SYSTEMS
 3629 North Drinkwater Boulevard
 Scottsdale, Arizona 85251



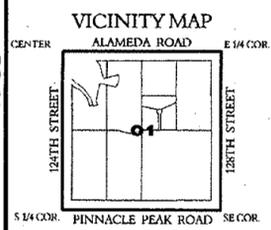
THIS DOCUMENT IS PROVIDED FOR GENERAL INFORMATION PURPOSES ONLY. THE CITY OF SCOTTSDALE DOES NOT WARRANT THE ACCURACY, COMPLETENESS OR SUITABILITY FOR ANY PARTICULAR PURPOSE. IT SHOULD NOT BE RELIED UPON WITHOUT FIELD VERIFICATION.
 THE CITY OF SCOTTSDALE
 31-AUG-2007

GENERAL NOTES:

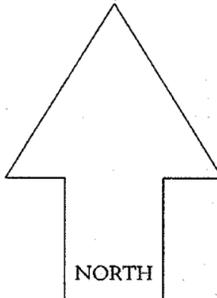
- THIS IS A COMPUTER GENERATED DRAWING. FOR ANY REVISIONS PLEASE CONTACT THE SCOTTSDALE RECORDS DEPARTMENT AT (480) 312-2356.
- THE SECTION LINE BEARINGS AND DISTANCES ARE BASED ON THE CITY OF SCOTTSDALE GPS SURVEY OF SEPTEMBER 1991. BEARINGS ARE MAG. GRID. DISTANCES ARE FLATTENED TO GROUND. WHERE NO CORNER WAS FOUND THE DIMENSIONS ARE GIVEN TO CALCULATED SECTION CORNERS AND ARE NOTED AS "CALCULATED" ON THE MAP.

LEGEND:


- RIGHT OF WAY -----
- CENTER LINE - - - - -
- CITY LIMIT LINE - - - - -
- SEWER MAIN -----
- SEWER MAIN - NOT FD -----
- SEWER LINE TAP -----
- SEWER MANHOLE ○
- SEWER CLEANOUT ●
- SEWER LIFT STATION □
- LOCATION UNKNOWN. ①
- JOIN EXISTING-LOCATION UNKNOWN. ②
- NOT FD PER Q.S. MAP. ③
- NOT FD PER IMP. PLANS. ④
- NOT FD PER IMP. PLANS AND/OR Q.S. MAP. ⑤
- FD IN FIELD NO REF. ⑥



Book 217



SCALE: 1" = 100'



Note: The map scale of 1" = 100' is based on a full size print of 30" x 36".

SEWER
QUARTER SECTION

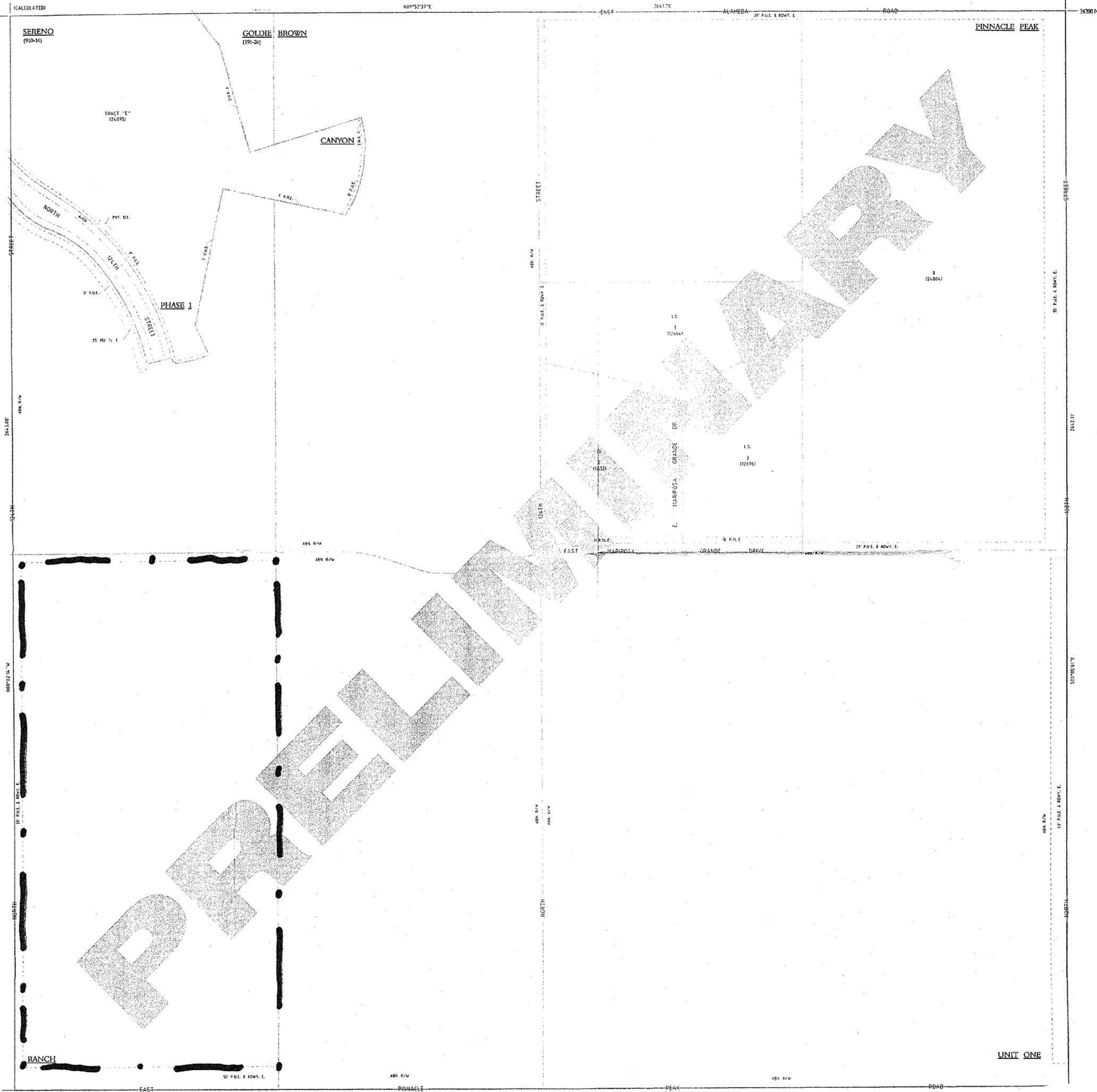
45-58

SE 1/4 SEC. 11 T4N R5E

Sewer Approval

SCOTTSDALE GEOGRAPHIC INFORMATION SYSTEMS
3639 North Drinkwater Boulevard
Scottsdale, Arizona 85251

2-PP-2008
1st: 1/25/08



THIS DOCUMENT IS PROVIDED FOR GENERAL INFORMATION PURPOSES ONLY. THE CITY OF SCOTTSDALE DOES NOT WARRANT ITS ACCURACY, COMPLETENESS OR SUITABILITY FOR ANY PARTICULAR PURPOSE. IT SHOULD NOT BE RELIED UPON WITHOUT FIELD VERIFICATION.
 THE CITY OF SCOTTSDALE
 31-AUG-2007

