The October 15, 2020 Development Review Board Meeting Agenda and Minutes can be found at

http://www.scottsdaleaz.gov/boards/development-review-board



Marked Agendas

Approved Minutes

Approved Reports

DEVELOPMENT REVIEW BOARD REPORT



Meeting Date: October 15, 2020 General Plan Element: Character and Design

General Plan Goal: Foster quality design that enhances Scottsdale as a unique

southwestern desert community.

ACTION

Axon

28-DR-2020

Request by applicant for approval of a site plan, building elevations and landscape plan for a +/- 400,000 square foot corporate office and manufacturing building on a +/- 60-acre site located at the southeast corner of N. Hayden Road and the Loop 101 highway.

SUMMARY

Staff Recommendation

Approve, subject to the attached stipulations

Key Issues

- Iconic building design
- Illuminated private art elements included in design
- Retains a key employer in Scottsdale and provides room for growth and expansion of event operations

Items for Consideration

- Conformance with Development Review Board Criteria
- Integration of Sensitive Design Principles
- Consistency with Character and Design Element of the Greater Airpark CAP
- No community input received as of the date of this report

BACKGROUND

Location: Southeast corner of Hayden Road and Loop 101

Zoning: Planned Community District (P-C)

Adjacent Uses

North: Loop 101 Freeway
East: Loop 101 Freeway
South: Office/Light Industrial

West: Vacant



Property Owner	Architect/Designer
Arizona State Land Department	Smithgroup
Applicant	Engineer
Smithgroup	Wood Patel
602-265-2200	

DEVELOPMENT PROPOSAL

This proposal is consistent with the Zoning Ordinance as well as the Character and Design element of the General Plan, and the Greater Airpark Character Area Plan (GACAP), which designates the site as Employment. The building design is a departure from traditional architecture in the Airpark area, and reflects the desire by the applicant to construct an iconic and unique addition to the area. Development south of Loop 101 is somewhat eclectic and is a good fit for a building that is "out of the norm."

The site plan proposes a combination 5-story office and single-story manufacturing building. Two access points from E. Mayo Boulevard are proposed, one serving as the main entrance to the site, the other a secondary access point for refuse collection, shipping and deliveries. The proposed building presents a unique form and color combination, designed to resemble a "starship" from the movie Star Wars, including an "observation deck" on the north-facing elevation intended to resemble a similar deck in the movie. Concrete tilt panels at the base of the office component, a metal panel exoskeleton and high-performance glazing make up a majority of the building facade. To further resemble a "starship", building design includes an illuminated art feature at the "nose" of the building that will utilize a series of swirling LED light fixtures to resemble a weapon charging. The remainder of the site is devoted primarily to surface parking, landscaping and open space. The proposed landscaping features drought-tolerant and desert-appropriate plant material including many species of native plants.

Development Review Board Criteria

Staff confirms that the development proposal generally meets the applicable Development Review Board Criteria. For a detailed analysis of the Criteria, please see Attachment #14.

STAFF RECOMMENDED ACTION

Staff recommends that the Development Review Board approve the Axon proposal per the attached stipulations, finding that the Development Review Board Criteria have been me

RESPONSIBLE DEPARTMENT

STAFF CONTACT

Planning and Development Services

Current Planning Services

Greg Bloemberg Senior Planner

480-312-4306 Email: gbloemberg@scottsdaleaz.gov

Date

APPROVED BY

/) St	10/5/2020
		• •

Greg Bloemberg, Report Author Date

10/5/2020 Date

Brad Carr, AICP, LEED-AP, Planning & Development Area Manager

Development Review Board Liaison

Phone: 480-312-7713 Email: bcarr@scottsdaleaz.gov

10/8/2020

Randy Grant, Executive Director Planning, Economic Development, and Tourism

Phone: 480-312-2664 Email: rgrant@scottsdaleaz.gov

ATTACHMENTS

- 1. **Context Aerial**
- 2. Close-up Aerial
- 3. Site Plan
- 4. Landscape Plans
- 5. Open Space Plan
- 6. **Building Elevations**
- 7. **Site Cross-Sections**
- 8. **Perspectives**
- 9. Materials and Colors Board
- 10. Private Art Details
- 11. Lighting Site Plans
- 12. Exterior Lighting Cutsheets
- 13. Applicant's Narrative
- 14. Development Review Board Criteria Analysis
- 15. Development Information
- 16. Stipulations / Zoning Ordinance Requirements
- 17. Public Comment
- 18. Zoning Map
- 19. Notification Map



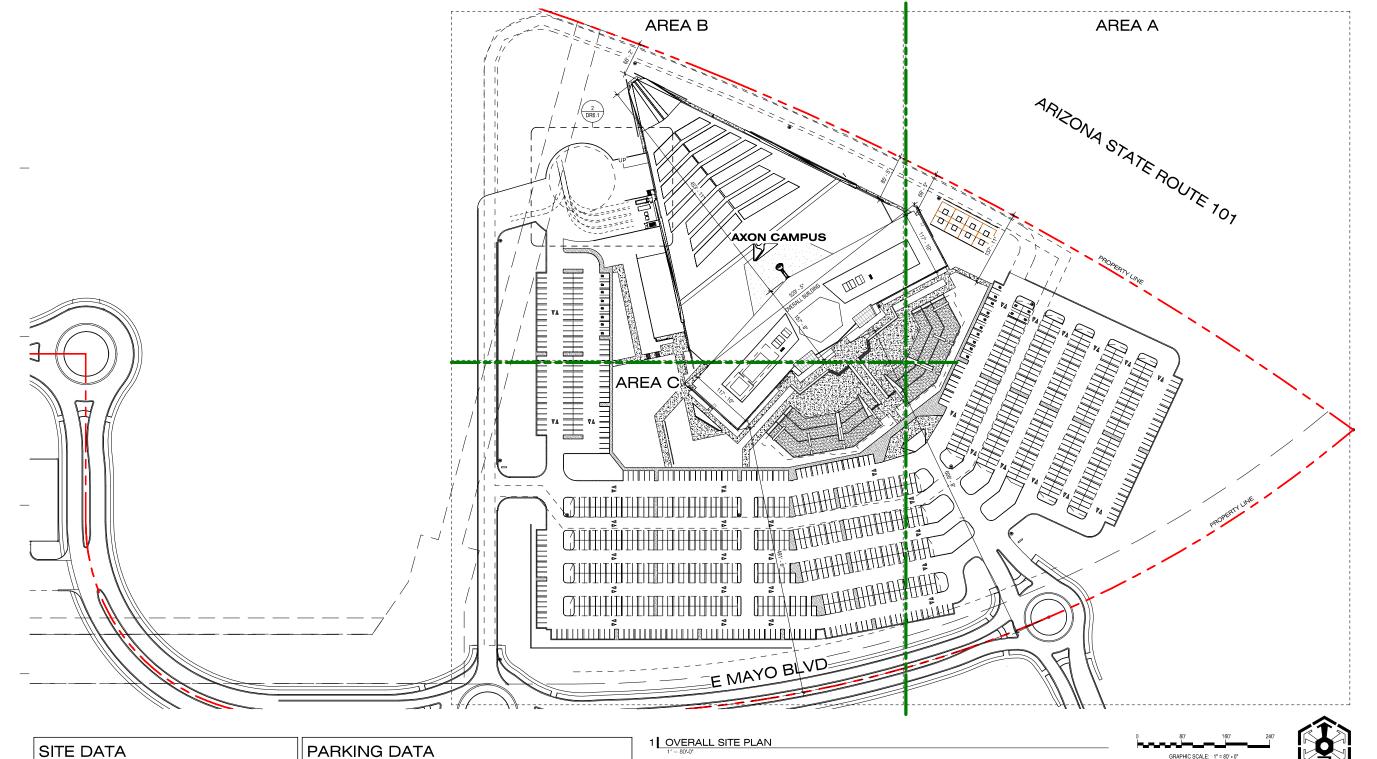
Context Aerial

28-DR-2020



Close-up Aerial

28-DR-2020







SUITE 250 PHOENIX, AZ 85004 602.265.2200 www.smithgroup.com

SMITHGROUP

NOT FOR CONSTRUCTION

SUED FOR	YR	DAT
	=	
	_	
	=	
	_	
	_	
	=	
ESIGN REVIEW	20	11SE

DR1.1

PROPERTY DESCRIPTION

ZONING DESIGNATION

SITE SIZE - GROSS / NET

FLOOR AREA RATIO (FAR)

PROPOSED SCREENING

OPEN SPACE

EXISTING USE

PROPOSED USE

GENERAL PLAN DESIGNATION

LOOP 101 AND HAYDEN BLVD SCOTTSDALE, AZ 85255

I-1 INDUSTRIAL PARK

PCD - VACANT

BUILDING AREA - GROSS / NET 401,085 SQ FT GROSS / 373,580 SQ FT NET

COMMERCIAL MIXED USE

LOCATED IN SEC 36, T4N, R4E, MARICOPA COUNTY, ARIZONA.

1,319,868 SQ FT GROSS / 1,144,189 SQ FT NET

SITE WALLS, BERMS AND PLANTS

615,950 SQ FT , SEE DR1.2

OVERALL

TOTAL

ACCESSIBLE

BICYCLE

CORPORATE OFFICE: 225,740 SF @ 300 SF EA

INDUSTRIAL - ASSEMBLY 147,840 SF @ 500 SF EA

BREAKDOWN OF OVERALL

STANDARD (COVERED)

STANDARD (UNCOVERED)

WAREHOUSE: [INC IN INDUSTRIAL]

REQUIRED

296

1049

REQUIRED

21 STANDARD, 4 VAN*

*NOTE: REDUCTION TO 2% MIN WILL BE REQUESTED PER COS ZONING CODE SECTION 9.105.C.2.A

PROVIDED

(SEE TOTAL)

(SEE TOTAL)

(SEE TOTAL)

PROVIDED

22 STANDARD, 4 VAN*

30 (20 EXTERIOR, 10 INTERIOR)

1083

776

285

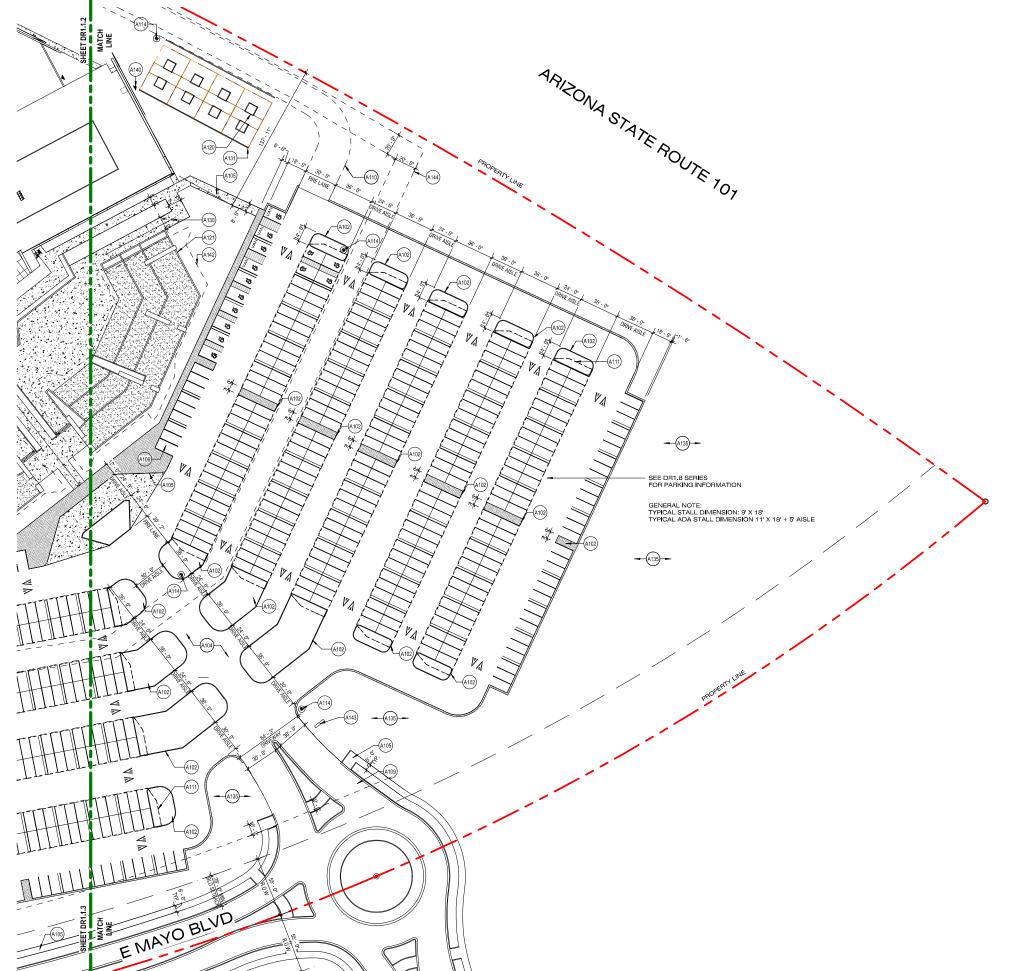
ATTACHMENT 3

22070

SHEET KEYNOTES

A102 A104 A105 A106 A109 A110 A111 A114 A120 A121 A130 A131 A135 A140 A142 A143 A144

LANDSCAPE PARKING ISLAND
ASPHALT PAVING
SIDEWALK
PAKKING SPACE: 9'-0' X 18'-0', TYPICAL
NEW CURB CUT
STABILIZED DECOMPOSED GRANITE FIRE LANE, 24' W TYPICAL
PARKING CAMPY STRUCTURE
FIRE HYDRANT
TRANSFORMER YARD
AMPHITHERITER, REFER TO LANDSCAPE
12 SLOPE
SLOPED CONCRETE SITE WALL, *8'-0' H AVERAGE
RETENTION BASIN, REFER TO CIVIL
BUILDING EGRESS
FUTURE MULTI TIERED GATHERING SPACE
MONUMENT AND DIRECTIONAL SITE SIGNAGE
UTILITY EASEMENT, REFER TO CIVIL



SMITHGROUP

455 NORTH THIRD STREET
SUITE 250
PHOENIX, AZ 85004
602.265.2200
www.smithgroup.com





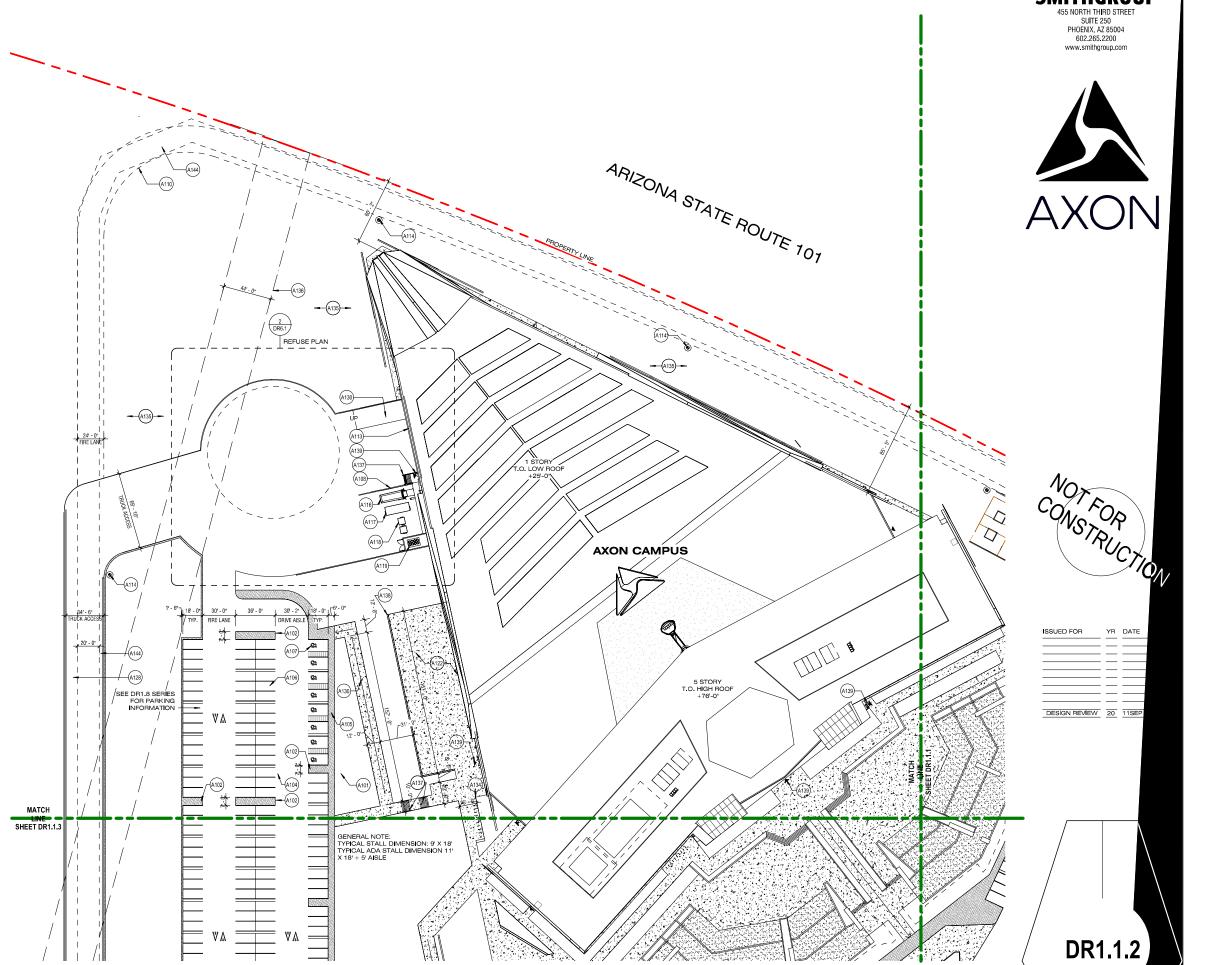
ISSUED FOR	YR	DATE
	\equiv	\equiv
	=	
DESIGN REVIEW	20	11SE



1 SITE PLAN - AREA A

GRAPHIC SCALE: 1" = 40' - 0"

A101 LANDSCAPE AREA
A102 LANDSCAPE PARKING ISLAND
A104 ASPHALT PAVINO
A105 SIDEWALK
A106 PARKING SPACE: 9-0' X 18-0', TYPICAL
A107 ADA PARKING SPACE: 9-0' X 18-0', TYPICAL
A108 REFUSE ENCLOSURE; 9-0' HIGH PAINTED CONCRETE WALL
A110 STABULZED DECOMOSED GRANTE FIRE LANE; 24' W TYPICAL
A111 LOADING DOCK AREA
A114 FIRE HYDRANT
A116 40 YARD ROLL OFF BIN
A117 40 YARD ROLL OFF BIN
A118 STABULED DECOMORED (B)
A119 55 GALLON DRUM PRODUCT WASTE (8)
A120 TRANSFORMER YARD
A121 TRANSFORMER YARD
A122 COVERED BINING PATIO
A128 TRUCK ACCESS
A130 120 SLOPE
A131 SLOPED CONCRETE SITE WALL, +8' -0"H AVERAGE
A134 BICYCLE PARKING (10)
A135 RETENTION BASIN, REFER TO CIVIL
A136 EASEMENT AT DRAINAGE CULVERT, REFER TO CIVIL
A137 STARS AND HANDRAL WITH 1-0' EXTENSION
A138 PAINTED CONCRETE WALL, HEIGHT VARIES
A139 BULLDING BYTRY
AL144 UTILITY EASEMENT, REFER TO CIVIL



1 SITE PLAN - AREA B





DR1.1.2

YR DATE

SMITHGROUP

SHEET KEYNOTES

- A101 LANDSCAPE AREA
 A102 LANDSCAPE PARKING ISLAND
 A105 SIDEWALK
 A106 PARKING SPACE: 9-0" X 18-0", TYPICAL
 A109 NEW CURB CUT
 A111 PARKING CANOPY STRUCTURE
 A114 FIRE HYDRANT
 A121 AMPHTHEATER. REFER TO LANDSCAPE
 A172 AND CLEARANCE FOR PARKING CANOPY STRUCTURE, TYPICAL EVERY (3)
 PARKING SPACES
 A128 TRUCK ACCESS

- A129 PARKING SPACES

 A128 TRUCK ACCESS

 A130 120 SLOPE

 A131 SLOPED CONORETE SITE WALL, + 6" 0" H AVERAGE

 A132 MASONRY SITE WALL +4" 0" H

 A134 BICYCLE PARKING (10)

 A135 RETENTION BASIN, REFER TO CIVIL

 A136 EASEMENT AT DRAINAGE CULVERT, REFER TO CIVIL

 A139 BULLDING ENTRY

 A141 GLIDNE GERESS

 A141 C.I.P SEAT WALL AND PLANTER

 A142 FUTURE MULT I TIERED GATHERING SPACE

 A143 MONUMENT AND DIRECTIONAL SITE SIGNAGE

 A144 UTILITY EASEMENT, REFER TO CIVIL

SMITHGROUP

455 NORTH THIRD STREET
SUITE 250
PHOENIX, AZ 85004
602.265.2200
www.smithgroup.com ©: ©: ©: SHEET DR1.1.2 MATCH LINE - (A135) -SEE DR1.8 SERIES FOR PARKING INFORM. A101) (A136) 35 - H" FIRE LANE ۷ 18' - 0" 30' - 0" 20' - 0" 17YP DRIVE AISLE 7-5 NOTFOR $\mathbb{V}_{\mathbb{A}}$ 1\$ **∀** ∧

GENERAL NOTE: TYPICAL STALL DIMENSION: 9' X 18' TYPICAL ADA STALL DIMENSION 11' X 18' + 5' AISLE

E MAYO BLVD

SEE DR1.8 SERIES FOR PARKING INFORMATIO

- (A135) -

ISSUED FOR YR DATE

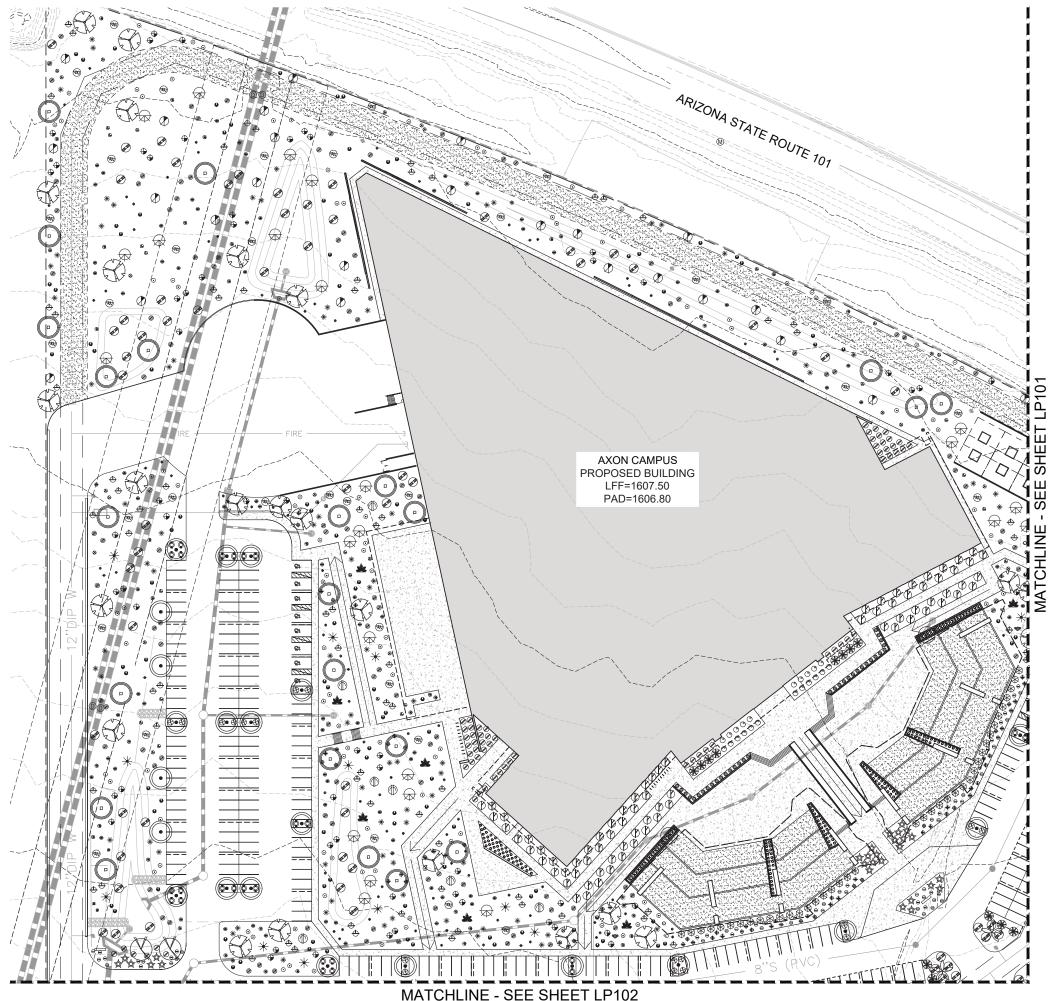
DESIGN REVIEW 20 11SEP

DR1.1.3

1 SITE PLAN - AREA C







PLANT LEGEND BOTANICAL NAME SYM. (COMMON NAME) MIN. CAL TREES EXISTING TREE TO REMAIN PROTECT-IN-PLACE VARIES ACACIA ANEURA MULGA ACACIA #25 SINGLE OLNEYA TESOTA IRONWOOD #25 1.0" CAL. LOW BASE 4'H X 3'W PARKINSONIA FLORIDUM BLUE PALO VERDE 1.0" CAL. LOW BASE 5'H X 3'W PHOENIX DACTYLIFERA DATE PALM 20' CLEAR PISTACIA LENTISCUS MASTIC TREE #25 SINGLE 1.0" CAL. 7'H X 3'W PROSOPIS HYBRID THORNLESS THORNLESS MESQUITE #25 1.25" CAL. LOW BASE 5'H X 6'W SHRUBS ANISACANTHUS THURBERI DESERT HONEYSUCKLE CALLIANDRA ERIOPHYLLA FAIRY DUSTER ENCELIA FARINOSA BRITTLEBUSH ERICAMERIA LARICIFOLIA 'AGUIRRE'
TURPENTINE BUSH

USTICIA CALIFORNICA CHUPAROSA

D LARREA TRIDENTATA CREOSOTE $\ensuremath{\mathbb{Q}}$ LEUCOPHYLLUM CANDIDUM 'THUNDER CLOUD' #5 THUNDER CLOUD SAGE LEUCOPHYLLUM LANGMANIAE 'RIO BRAVO' RIO BRAVO SAGE

RUELLIA PENINSULARIS DESERT RUELLIA SIMMONDSIA CHINENSIS
 JOJOBA

ACCENTS AGAVE AMERICANA CENTURY PLANT AGAVE WEBERI WEBER AGAVE

CARNEGIEA GIGANTEA SAGUARO SPEAR (8-13')

CARNEGIEA GIGANTEA SAGUARO MULTI ARM SPECIMEN 18' MIN. W/3 ARMS O CARNEGIEA GIGANTEA SAGUARO LARGE WITH BUTTON 15' MIN.

© CEREUS PERUVIANUS PERUVIAN APPLE CACTUS #15 © CYLINDROPUNTIA ACANTHOCARPA BUCKHORN CHOLLA

DASYLIRION WHEELERI DESERT SPOON FEROCACTUS WISLIZENI FISHOOK BARREL CACTUS FOUQUIERIA SPLENDENS

HESPERALOE FUNIFERA GIANT HESPERALOE HESPERALOE PARVIFLORA RED RED YUCCA

MUHLENBERGIA LINDHEIMERI 'AUTUMN GLOW' AUTUMN GLOW MUHLY NASSELLA TENUISSIMA MEXICAN FEATHER GRASS NOLINA MICROCARPA BEAR GRASS

OPUNTIA VIOLACEA VAR. SANTA-RITA SANTA RITA PRICKLY PEAR PACHYCEREUS MARGINATUS
 MEXICAN FENCE POST ★ YUCCA BACCATA BANANA YUCCA

GROUNDCOVER ACACIA REDOLENS 'DESERT CARPET'
TRAILING ACACIA AMBROSIA DELTOIDEA
 TRIANGLELEAF BURSAGE

DALEA FRUTESCENS BLACK DALEA EUPHORBIA RIGIDA
 GOPHER PLANT

 □ LANTANA MONTEVIDENSIS PURPLE TRAILING LANTANA TOPDRESS / DUST CONTROL LEGEND

3"-8" STONE COBBLE - 3" MIN. DEPTH. COLOR: TBD

1/2" SCREENED DECOMPOSED GRANITE - 2" MIN. DEPTH. COLOR: TBD. ALL PLANTING AREAS UNLESS OTHERWISE NOTED.

1/4" STABILIZED DECOMPOSED GRANITE - 3" MIN. DEPTH. COLOR:



CALL PRIVATE UTILITY PRIVATE UTILITIES



SMITHGROUP

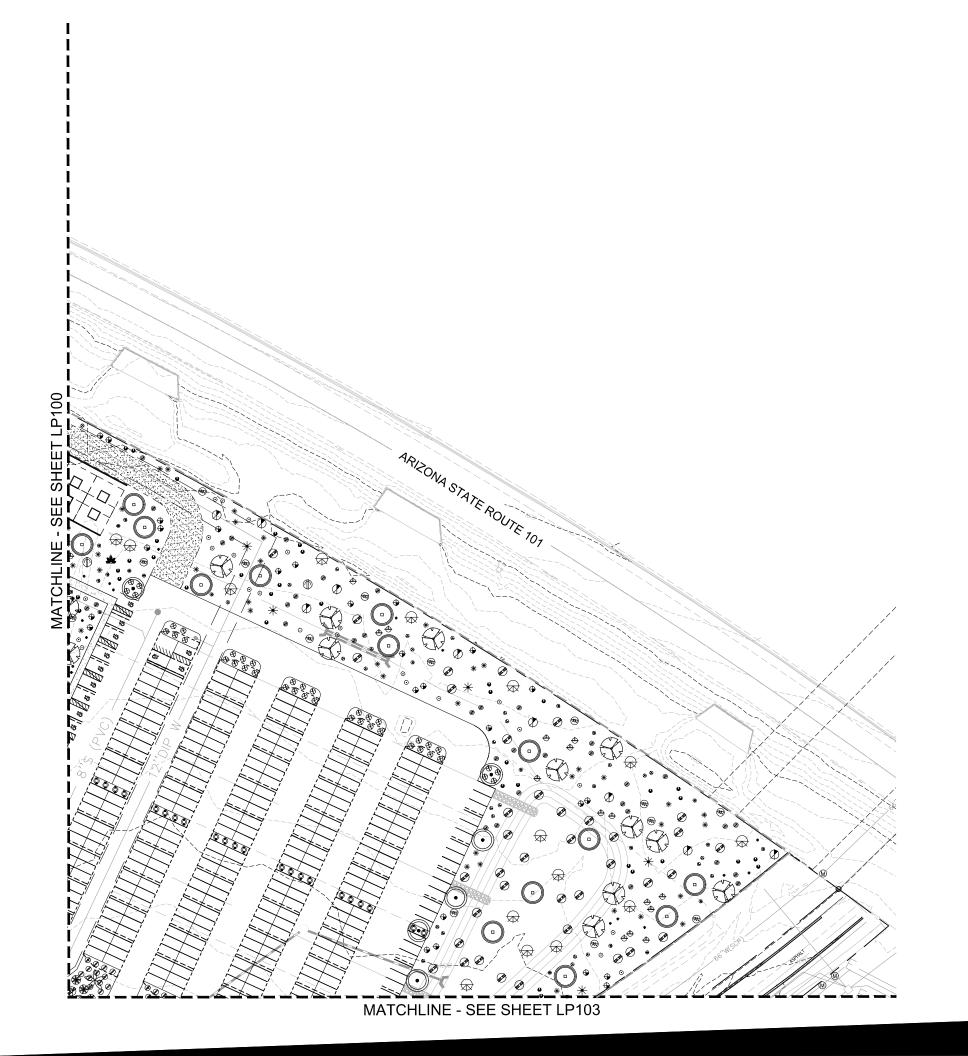
SUITE 250 602.265.2200 www.smithgroup.com





ISSUED FOR	YR	DATE
	=	
	=	





M.	BOTANICAL NAME (COMMON NAME)	SIZE	MIN. CAL HT & W
	TREES		
9	EXISTING TREE TO REMAIN PROTECT-IN-PLACE		VARIES
7	ACACIA ANEURA MULGA ACACIA	#25 SINGLE	1.0" CAL. 6'H X 2'W
(Ž	OLNEYA TESOTA	#25	1.0" CAL.
х Э	IRONWOOD PARKINSONIA FLORIDUM	H25	1.0" CAL.
	BLUE PALO VERDE PHOENIX DACTYLIFERA	LOW BASE 20' CLEAR	5'H X 3'W
7	DATE PALM PISTACIA LENTISCUS	#25	1.0" CAL.
·)	MASTIC TREE	SINGLE	7'H X 3'W
9	PROSOPIS HYBRID THORNLESS THORNLESS MESQUITE	#25 LOW BASE	1.25" CAL. 5 5'H X 6'W
_	SHRUBS ANISACANTHUS THURBERI		#5
<u>Ø</u>)	DESERT HONEYSUCKLE		
	CALLIANDRA ERIOPHYLLA FAIRY DUSTER		#5
ϵ	ENCELIA FARINOSA BRITTLEBUSH		#5
9	ERICAMERIA LARICIFOLIA 'AGUIRRE' TURPENTINE BUSH		#5
Þ	JUSTICIA CALIFORNICA		#5
	CHUPAROSA LARREA TRIDENTATA		#5
Ď	CREOSOTE LEUCOPHYLLUM CANDIDUM 'THUNDE	R CLOUD'	#5
)	THUNDER CLOUD SAGE		
P	LEUCOPHYLLUM LANGMANIAE 'RIO BF RIO BRAVO SAGE		#5
D	RUELLIA PENINSULARIS DESERT RUELLIA		#5
Þ	SIMMONDSIA CHINENSIS JOJOBA		#5
	ACCENTS		
	AGAVE AMERICANA CENTURY PLANT		#5
*	AGAVE WEBERI WEBER AGAVE		#5
9	CARNEGIEA GIGANTEA		SPEAR (8-13')
•	SAGUARO CARNEGIEA GIGANTEA		MULTI ARM SPECIMEN
_	SAGUARO CARNEGIEA GIGANTEA		18' MIN. W/3 ARMS LARGE WITH BUTTON
(:	SAGUARO		15' MIN.
D	CEREUS PERUVIANUS PERUVIAN APPLE CACTUS		#15
9	CYLINDROPUNTIA ACANTHOCARPA BUCKHORN CHOLLA		#5
*	DASYLIRION WHEELERI DESERT SPOON		#5
A	FEROCACTUS WISLIZENI		#5
<u></u>	FISHOOK BARREL CACTUS FOUQUIERIA SPLENDENS		24" BOX
	OCOTILLO HESPERALOE FUNIFERA		#5
Ø	GIANT HESPERALOE HESPERALOE PARVIFLORA RED		#5
Ŕ	RED YUCCA		
0	MUHLENBERGIA LINDHEIMERI 'AUTUM AUTUMN GLOW MUHLY	N GLOW'	#5
MAKE.	NASSELLA TENUISSIMA MEXICAN FEATHER GRASS		#5
Ď	NOLINA MICROCARPA BEAR GRASS		#5
<u>.</u>	OPUNTIA VIOLACEA VAR. SANTA-RITA		#5
<u>⊸</u>	SANTA RITA PRICKLY PEAR PACHYCEREUS MARGINATUS		#15
<u></u>	MEXICAN FENCE POST		
Ð	YUCCA BACCATA BANANA YUCCA		#5
~	GROUNDCOVER ACACIA REDOLENS 'DESERT CARPET'		#5
9	TRAILING ACACIA		#5
Ð	AMBROSIA DELTOIDEA TRIANGLELEAF BURSAGE		
•	DALEA FRUTESCENS BLACK DALEA		#5
Ð	EUPHORBIA RIGIDA GOPHER PLANT		#5
€	LANTANA MONTEVIDENSIS		#5
	PURPLE TRAILING LANTANA PDRESS / DUST CONTROL	LEGFN	D
二 资	3"-8" STONE COBBLE - 3" MIN. DEPT		
ð			
	1/2" SCREENED DECOMPOSED GRA	NUTE OF M	IN DEDTH COLOR:









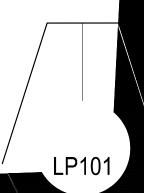
SMITHGROUP

455 NORTH THIRD STREET
SUITE 250
PHOENIX, AZ 85004
602.265.2200
www.smithgroup.com





ISSUED FOR	YR	DATE
	_	
	—	
	=	
	—	-
DESIGN REVIEW	20	11SEP



PLANT LEGEND BOTANICAL NAME SYM. (COMMON NAME) MIN. CAL HT & W SIZE TREES EXISTING TREE TO REMAIN PROTECT-IN-PLACE VARIES ACACIA ANEURA MULGA ACACIA #25 SINGLE 1.0" CAL. 6'H X 2'W OLNEYA TESOTA IRONWOOD #25 1.0" CAL. LOW BASE 4'H X 3'W PARKINSONIA FLORIDUM BLUE PALO VERDE #25 1.0" CAL. LOW BASE 5'H X 3'W PHOENIX DACTYLIFERA DATE PALM 20' CLEAR PISTACIA LENTISCUS MASTIC TREE #25 SINGLE 1.0" CAL. 7'H X 3'W PROSOPIS HYBRID THORNLESS
THORNLESS MESQUITE #25 1.25" CAL. LOW BASE 5'H X 6'W SHRUBS ANISACANTHUS THURBERI DESERT HONEYSUCKLE CALLIANDRA ERIOPHYLLA FAIRY DUSTER #5 ENCELIA FARINOSA BRITTLEBUSH #5 ERICAMERIA LARICIFOLIA 'AGUIRRE'
TURPENTINE BUSH #5 JUSTICIA CALIFORNICA CHUPAROSA LARREA TRIDENTATA CREOSOTE LEUCOPHYLLUM CANDIDUM 'THUNDER CLOUD' #5
THUNDER CLOUD SAGE LEUCOPHYLLUM LANGMANIAE 'RIO BRAVO' RIO BRAVO SAGE RUELLIA PENINSULARIS
DESERT RUELLIA SIMMONDSIA CHINENSIS JOJOBA ACCENTS AGAVE AMERICANA CENTURY PLANT AGAVE WEBERI WEBER AGAVE #5 CARNEGIEA GIGANTEA SAGUARO SPEAR (8-13') CARNEGIEA GIGANTEA SAGUARO MULTI ARM SPECIMEN 18' MIN. W/3 ARMS CARNEGIEA GIGANTEA SAGUARO LARGE WITH BUTTON 15' MIN. © CEREUS PERUVIANUS
PERUVIAN APPLE CACTUS #15

© CYLINDROPUNTIA ACANTHOCARPA BUCKHORN CHOLLA #5 * DASYLIRION WHEELERI DESERT SPOON #5 FEROCACTUS WISLIZENI
FISHOOK BARREL CACTUS #5 FOUQUIERIA SPLENDENS 24" BOX HESPERALOE FUNIFERA GIANT HESPERALOE #5

HESPERALOE PARVIFLORA RED RED YUCCA MUHLENBERGIA LINDHEIMERI 'AUTUMN GLOW'
AUTUMN GLOW MUHLY NASSELLA TENUISSIMA MEXICAN FEATHER GRASS NOLINA MICROCARPA
 BEAR GRASS OPUNTIA VIOLACEA VAR. SANTA-RITA SANTA RITA PRICKLY PEAR PACHYCEREUS MARGINATUS MEXICAN FENCE POST #15

 ₩ YUCCA BACCATA BANANA YUCCA GROUNDCOVER

ACACIA REDOLENS 'DESERT CARPET'
TRAILING ACACIA AMBROSIA DELTOIDEA
 TRIANGLELEAF BURSAGE DALEA FRUTESCENS
 BLACK DALEA EUPHORBIA RIGIDA GOPHER PLANT

⊖ LANTANA MONTEVIDENSIS PURPLE TRAILING LANTANA TOPDRESS / DUST CONTROL LEGEND

3"-8" STONE COBBLE - 3" MIN. DEPTH. COLOR: TBD

1/2" SCREENED DECOMPOSED GRANITE - 2" MIN. DEPTH. COLOR: TBD. ALL PLANTING AREAS UNLESS OTHERWISE NOTED.

CALL PRIVATE UTILITY LOCATOR TO LOCATE PRIVATE UTILITIES

1/4" STABILIZED DECOMPOSED GRANITE - 3" MIN. DEPTH. COLOR: SCALE:

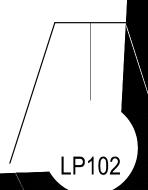
SMITHGROUP

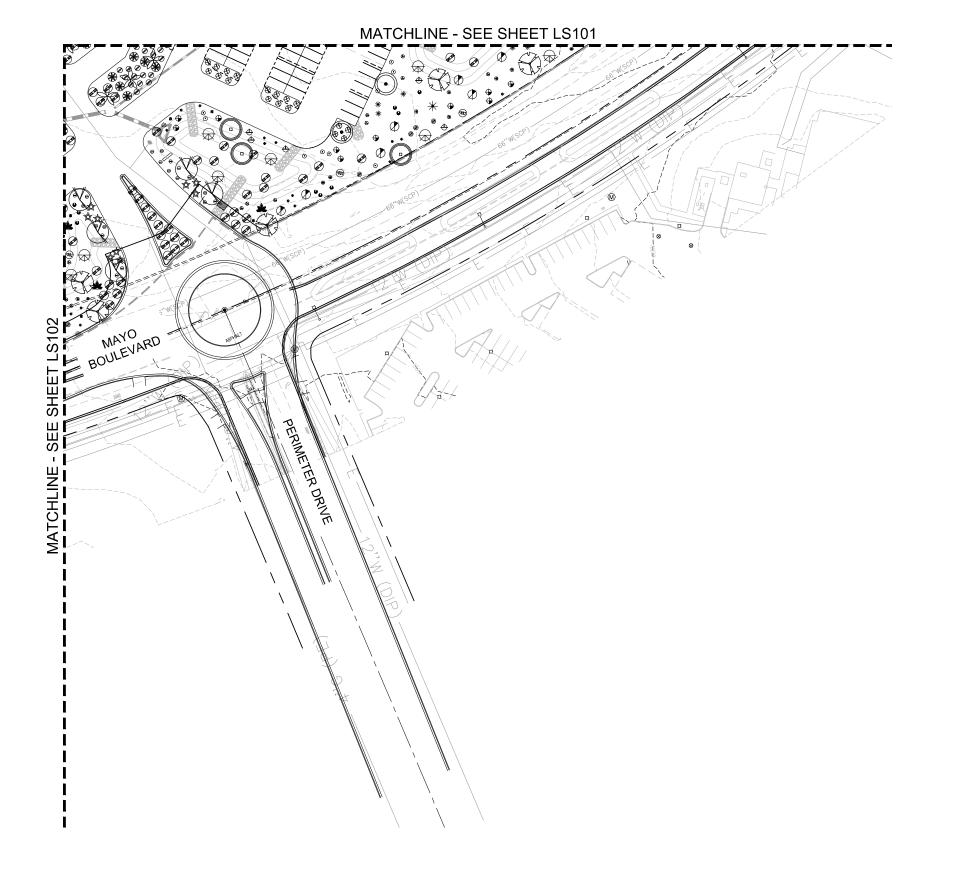
SUITE 250 PHOENIX, AZ 85004 602.265.2200 www.smithgroup.com





ISSUED FOR	YR	DAT
	_	
	_	_
	_	
	_	_
	_	_
DESIGN REVIEW	20	11SEF





PL

VI	BOTANICAL NAME (COMMON NAME)	SIZE	MIN. CAL HT & W
***	TREES	J.LL	
)	EXISTING TREE TO REMAIN PROTECT-IN-PLACE		VARIES
)	ACACIA ANEURA MULGA ACACIA	#25 SINGLE	1.0" CAL. 6'H X 2'W
Ś	OLIVEYA TEOOTA	#25	1.0" CAL.
K K	OLNEYA TESOTA IRONWOOD PARKINSONIA FLORIDUM	LOW BASE #25	4'H X 3'W 1.0" CAL
	BLUE PALO VERDE	LOW BASE	
7	PHOENIX DACTYLIFERA DATE PALM	20' CLEAR	
)	PISTACIA LENTISCUS MASTIC TREE	#25 SINGLE	1.0" CAL. 7'H X 3'W
)	PROSOPIS HYBRID THORNLESS THORNLESS MESQUITE	#25 LOW BASE	1.25" CAL. 5'H X 6'W
	SHRUBS	LOW BACE	. 3117.044
)	ANISACANTHUS THURBERI DESERT HONEYSUCKLE		#5
)	CALLIANDRA ERIOPHYLLA		#5
	FAIRY DUSTER ENCELIA FARINOSA		#5
1	BRITTLEBUSH ERICAMERIA LARICIFOLIA 'AGUIRRE'		#5
)	TURPENTINE BUSH		
÷	JUSTICIA CALIFORNICA CHUPAROSA		#5
)	LARREA TRIDENTATA CREOSOTE		#5
)	LEUCOPHYLLUM CANDIDUM 'THUNDE	R CLOUD'	#5
	THUNDER CLOUD SAGE LEUCOPHYLLUM LANGMANIAE 'RIO BF	RAVO'	#5
	RIO BRAVO SAGE RUELLIA PENINSULARIS		#5
,	DESERT RUELLIA		
)	SIMMONDSIA CHINENSIS JOJOBA		#5
	ACCENTS		#E
)	AGAVE AMERICANA CENTURY PLANT		#5
	AGAVE WEBERI WEBER AGAVE		#5
P	CARNEGIEA GIGANTEA SAGUARO		SPEAR (8-13')
)	CARNEGIEA GIGANTEA		MULTI ARM SPECIMEN
	SAGUARO CARNEGIEA GIGANTEA		18' MIN. W/3 ARMS LARGE WITH BUTTON
	SAGUARO		15' MIN.
)	CEREUS PERUVIANUS PERUVIAN APPLE CACTUS		#15
)	CYLINDROPUNTIA ACANTHOCARPA BUCKHORN CHOLLA		#5
	DASYLIRION WHEELERI		#5
ļ	DESERT SPOON FEROCACTUS WISLIZENI		#5
	FISHOOK BARREL CACTUS FOUQUIERIA SPLENDENS		24" BOX
\	OCOTILLO		
1	HESPERALOE FUNIFERA GIANT HESPERALOE		#5
Ĺ	HESPERALOE PARVIFLORA RED RED YUCCA		#5
)	MUHLENBERGIA LINDHEIMERI 'AUTUM AUTUMN GLOW MUHLY	IN GLOW'	#5
Ĺ	NASSELLA TENUISSIMA		#5
•	MEXICAN FEATHER GRASS NOLINA MICROCARPA		#5
)	BEAR GRASS		
,	OPUNTIA VIOLACEA VAR. SANTA-RITA SANTA RITA PRICKLY PEAR		#5
)	PACHYCEREUS MARGINATUS MEXICAN FENCE POST		#15
(YUCCA BACCATA BANANA YUCCA		#5
	GROUNDCOVER		
)	ACACIA REDOLENS 'DESERT CARPET' TRAILING ACACIA		#5
)	AMBROSIA DELTOIDEA		#5
	TRIANGLELEAF BURSAGE DALEA FRUTESCENS		#5
	BLACK DALEA		
+	EUPHORBIA RIGIDA GOPHER PLANT		#5
)	LANTANA MONTEVIDENSIS PURPLE TRAILING LANTANA		#5
F	PDRESS / DUST CONTROL	LEGEN	D
7	3"-8" STONE COBBLE - 3" MIN. DEPT	TH. COLOR:	TBD
	1/2" SCREENED DECOMPOSED GRA TBD. ALL PLANTING AREAS UNLES:		
	1/4" STABILIZED DECOMPOSED GR	ANITE - 3" M	IIN. DEPTH. COLOR:
	TBD 811. CALL PRIVATE UTILITY	7	





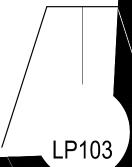
SMITHGROUP

455 NORTH THIRD STREET
SUITE 250
PHOENIX, AZ 85004
602.265.2200
www.smithgroup.com





ISSUED FOR	YR	DATE
	_	
	_	
	_	
	_	
DESIGN REVIEW	20	11SEP



4

OPEN SPACE CALCULATION

1,319,868 SQ FT (30.3 ACRES) SITE AREA (GROSS): SITE AREA (NET): 1,144,189 SQ FT (SITE - BUILDING FOOT PRINT)

REQUIRED OPEN SPACE:

FIRST FLOOR (16 FT) NET AREA x 0.10 (10%)

EVERY ADDITIONAL 10' AFTER

94' - 16' = 78' (Rounded up to 8) NET AREA x 0.04 (4%)

366,141 SQ FT 480.559 SQ FT

ARIZONA STATEROUTE 101 TOTAL REQUIRED OPEN SPACE: SITE AREA PARKING AREA PARKING LANDSCAPE AREA BUILDING FOOT PRINT LOADING ZONE ACCESS ROAD

1,320,084 SQ FT -393,030 SQ FT -68,789 SQ FT -175,895 SQ FT -66,420 SQ FT

114,419 SQ FT

TOTAL PROVIDED OPEN SPACE:

615,950 SQ FT

SMITHGROUP

SUITE 250 PHOENIX, AZ 85004

602.265.2200 www.smithgroup.com

NOTFOR

SSUED FOR	YR	DATE
	_	
	—	
	_	
	_	
	_	
	_	
	_	
DESIGN REVIEW	20	11SEP

LEGEND

PERIMETER OPEN SPACE: 266,068 SQ FT

FRONT OPEN SPACE: 86,241 SQ FT

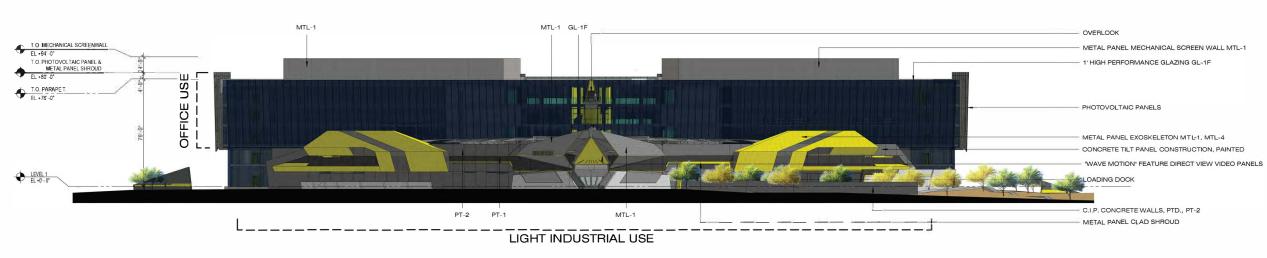
PARKING LANDSCAPE: 68,789 SQ FT

RETENTION OPEN SPACE: 194,852 SQ FT

E MAYO BLVD

AXON CAMPUS

DR1.2



1 NORTH ELEVATION

ATTACHMENT 6

NOTE: REFER TO MATERIAL BOARD FOR MATERIAL AND FINISH INFORMATION

OVERLOOK METAL PANEL EXOSKELETON MTL-2 MTL-1 PV PANEL PHOTOVOLTAIC PANELS, ROOF MOUNTED BUILDING SIGNAGE METAL WALL PANELS PHOTOVOLTAIC PANELS MTL-4 MTL-2 MTL-4 MTL-1 C-1 METAL WALL PANELS OFFICE USE LIGHT INDUSTRIAL USE

2 EAST ELEVATION

YR DATE

DESIGN REVIEW 20 11SEP

DR4.2.1

EXTERIOR ELEVATIONS

NOTE: REFER TO MATERIAL BOARD FOR MATERIAL AND FINISH INFORMATION

SMITHGROUP

455 NCRTH THIRC STREET
SUITE 250
PHOENIK, AZ 85C04
602.265.2200
www.smittgroup.com





1 WEST ELEVATION

NOTE: REFER TO MATERIAL BOARD FOR MATERIAL AND FINISH INFORVATION

NOT FOR CONSTRUCTION

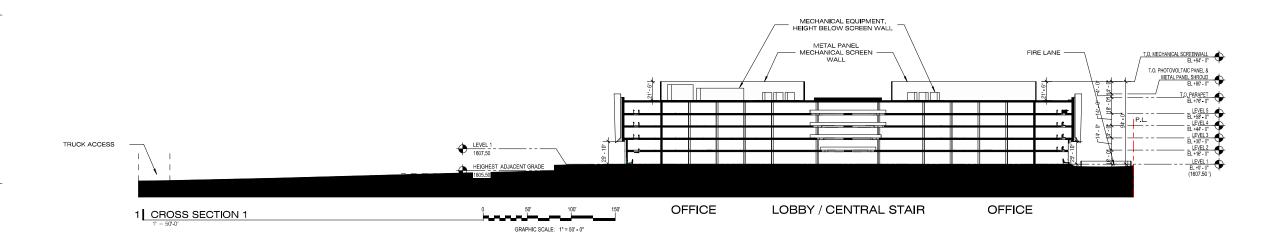


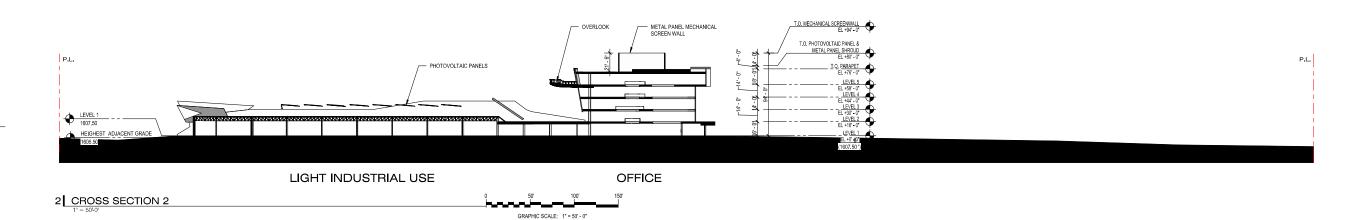
2 SOUTH ELEVATION

DESIGN REVIEW 20 11SEF

DR4.2.2







NOTFOR CONSTRUCTION

ISSUED FOR	YR	DATE
	=	
	_	
	\equiv	
	\equiv	
DESIGN REVIEW	20	11SEP

SMITHGROUP



CONCEPTUAL AMPHITHEATRE DESIGN 22070

SMITHGROUP 455 NORTH THIRD STREET SUITE 250 PHOENIX, AZ 85004 602.265.2200 www.smithgroup.com





NORTHEAST PERSPECTIVE (VIEW FROM 101 FREEWAY)



SOUTHEAST PERSPECTIVE



SOUTH PERSPECTIVE



SOUTHWEST PERSPECTIVE



WEST PERSPECTIVE



NORTHWEST PERSPECTIVE



DR5.1.1







PHASE: BASE





SENATE CONCEPTUAL PHASING
THE SENATE CONCEPT ALLOWS PHASED GROWTH TO RESPOND TO THE AXON CAMPUS' NEEDS. THE FIRST PHASE: BASE IS THE TIERED.
LANDSCAFED PLAZA IN THE INITIAL BUILD. THIS PLAZA MAY INCORPORATE THE INITIAL CONCERTE MONOLITHS, PHASE 2 THAT COULD HAVE
TENSILE SHADE FABRIC STRETCHED BETWEEN THEM (PHASE 3)TO CREATE A SERIES OF SHADED OUTDOOR SPACES FOR STAFF AND EVENTS. THE
NEXT PHASE. PHASE 4, COULD ENTAIL THE ADDITION OF A SECOND LEVEL STRUCTURE TO ACCOMMODATE INCREASED CAPACITY, AND ULTIMATELY
THE FULL FUTURISTIC FORM CLAD IN METAL PANEL TO MATCH THE FIRST BUILDING WOULD BE THE FINAL PHASE.





PHASE 3

PHASE 4

PHASE 2



PHASE: FINAL

DR5.1.3















SSUED FOR	VD	DATE
ISSUED FOR	-	DATE
	=	
	=	
	_	
	\equiv	
	_	
DESIGN REVIEW	20	11SEP

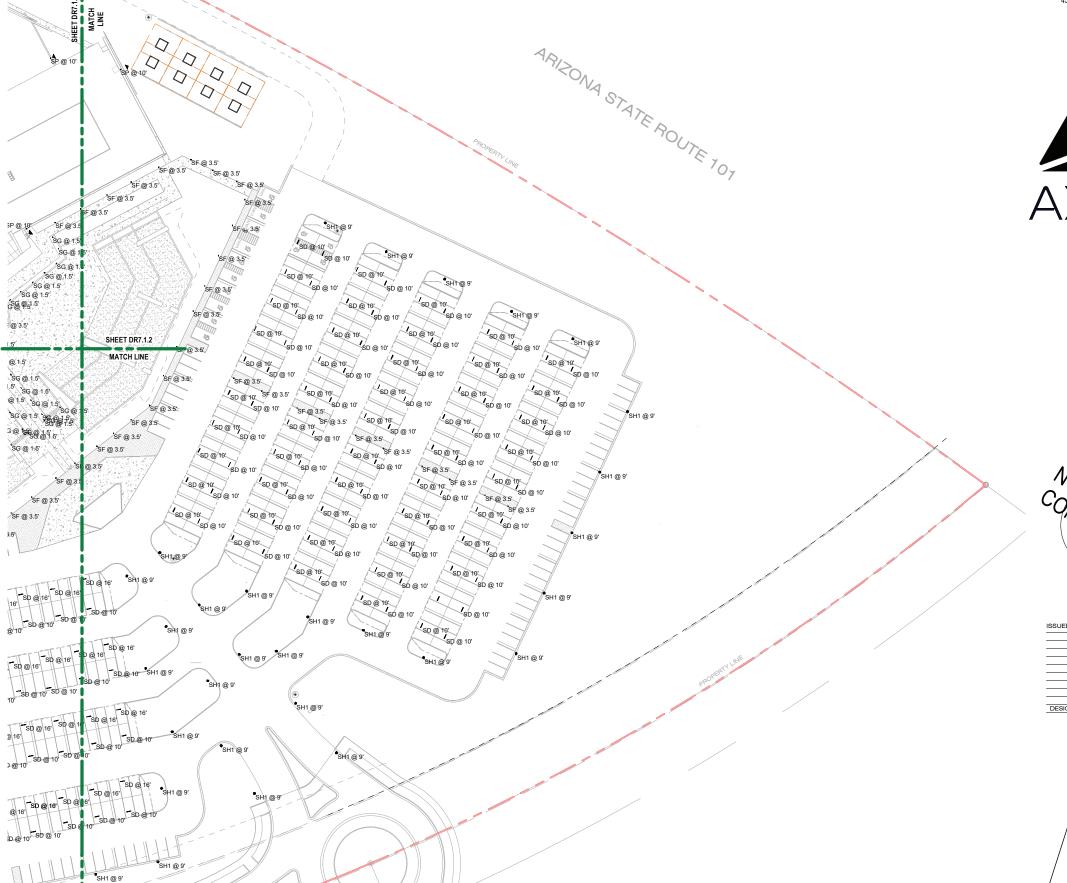


22070

Plot Date:

SHEET NOTES

- A. EXTERIOR ACCENT LIGHTING FIXTURE TYPE 'SR IS NOT SHOWN ON PLAN. FIXTURE TYPE 'SR IS INTENDED FOR GENERAL ARCHITECTURAL ACCENT LIGHTING ONLY AND DOES NOT CONTRIBUTE TO SITE LIGHTING LEVELS. REFER TO SHEET DR6.4, BUILDING ACCENT LIGHTING, FOR ADDITIONAL INFORMATION.
- EXTERIOR ACCENT LIGHTING FIXTURE TYPE 'SS' IS NOT SHOWN ON PLAN. FIXTURE TYPE 'SS' IS MOUNTED TO UNDERSIDE OF OVERLOOK PLATFORM FOR LIGHTING OF AXON ICON AND DOES NOT CONTRIBUTE TO SITE LIGHTING LEVELS. REFER TO SHEET DRS. 4, BUILDING ACCENT LIGHTING, FOR ADDITIONAL INFORMATION



1 SITE LIGHTING PLAN A





SH1 @ 9'

E MAYO BLVD

SMITHGROUP
455 NORTH THIRD STREET

455 NORTH THIRD STREI SUITE 250 PHOENIX, AZ 85004 602.265.2200 www.smithgroup.com

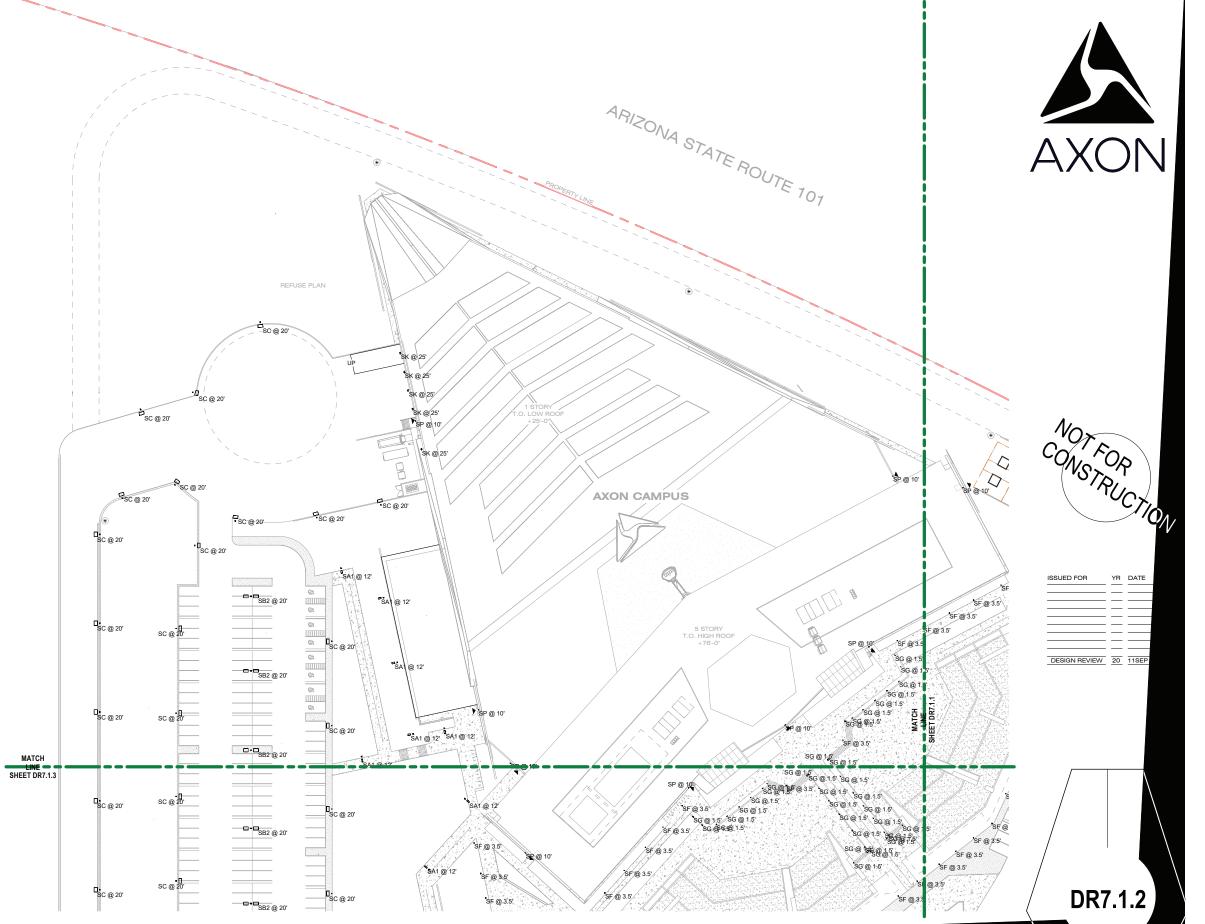




ISSUED FOR	YR	DATE
	_	
	_	
	_	
	_	
DESIGN REVIEW	20	11SEP
	_	



- A. EXTERIOR ACCENT LIGHTING FIXTURE TYPE 'SR IS NOT SHOWN ON PLAN. FIXTURE TYPE 'SR' IS INTENDED FOR GENERAL ARCHITECTURAL ACCENT LIGHTING ONLY AND DOES NOT CONTRIBUTE TO SITE LIGHTING LEVELS. REFER TO SHEET DR6.4, BUILDING ACCENT LIGHTING, FOR ADDITIONAL INFORMATION.
- EXTERIOR ACCENT LIGHTING FIXTURE TYPE 'SS' IS NOT SHOWN ON PLAN. FIXTURE TYPE 'SS' IS MOUNTED TO UNDERSIDE OF OVERLOOK PLATFORM FOR LIGHTING OF AXON ICON AND DOES NOT CONTRIBUTE TO SITE LIGHTING LEVELS. REFER TO SHEET DR6.4, BUILDING ACCENT LIGHTING, FOR ADDITIONAL INFORMATION



1 SITE LIGHTING PLAN B

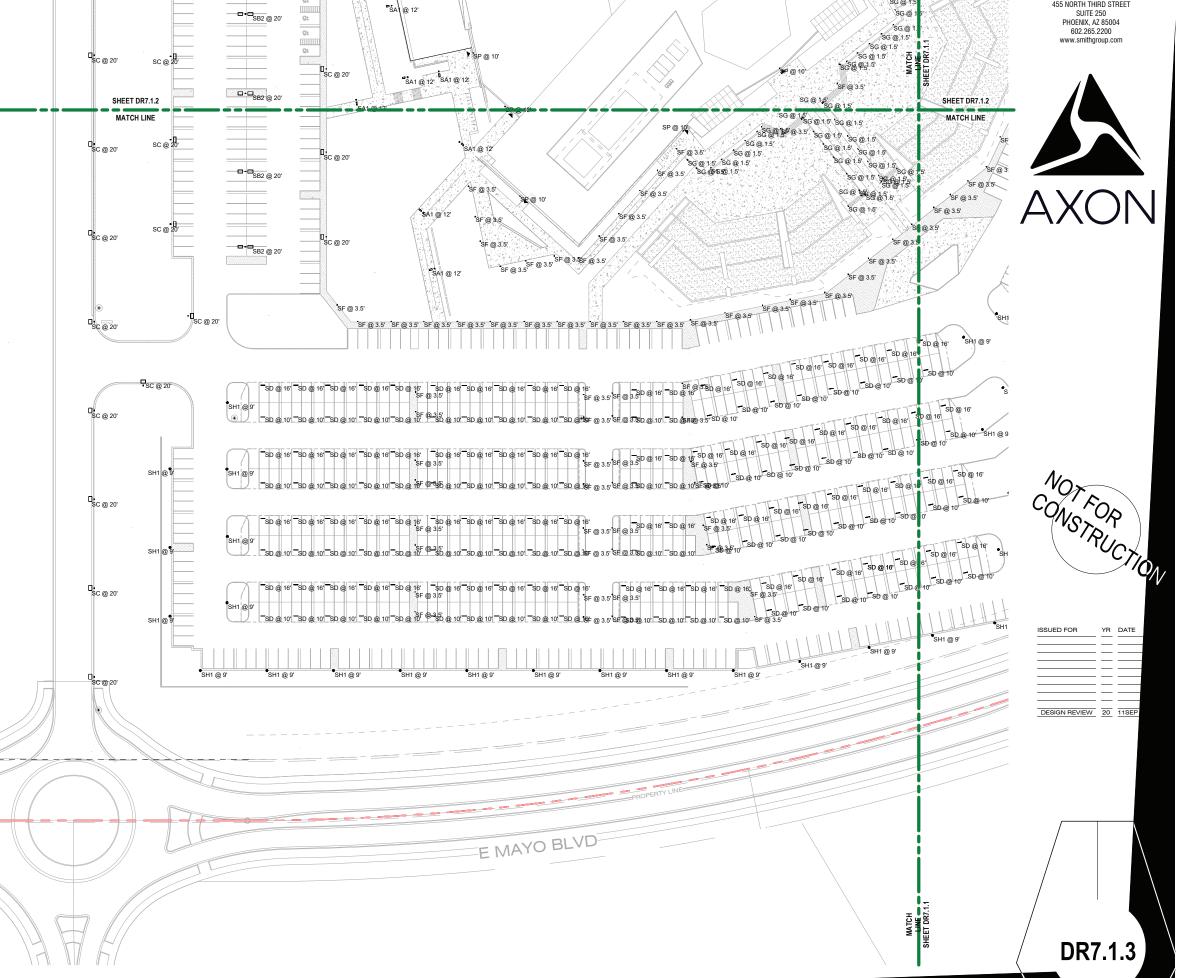




SMITHGROUP SUITE 250 PHOENIX, AZ 85004 602.265.2200 www.smithgroup.com



- EXTERIOR ACCENT LIGHTING FIXTURE TYPE 'SR IS NOT SHOWN ON PLAN. FIXTURE TYPE 'SR IS INTENDED FOR GENERAL ARCHITECTURAL ACCENT LIGHTING ONLY AND DOES NOT CONTRIBUTE TO SITE LIGHTING LEVELS, REFER TO SHEET DRE 4, BUILDING ACCENT LIGHTING, FOR ADDITIONAL INFORMATION.
- EXTERIOR ACCENT LIGHTING FIXTURE TYPE 'SS' IS NOT SHOWN ON PLAN. FIXTURE TYPE 'SS' IS MOUNTED TO UNDERSIDE OF OVERLOOK PLATFORM FOR LIGHTING OF AXON ICON AND DOES NOT CONTRIBUTE TO SITE LIGHTING LEVELS. REFER TO SHEET DR6.4, BUILDING ACCENT LIGHTING, FOR ADDITIONAL INFORMATION



1 SITE LIGHTING PLAN C





SMITHGROUP SUITE 250 PHOENIX, AZ 85004

602.265.2200

www.smithgroup.com

SITE LIGHTING PLAN O

DR7.1.3

SHEET NOTES

- A. EXTERIOR ACCENT LIGHTING FIXTURE TYPE 'SR' IS NOT SHOWN ON PLAN. FIXTURE TYPE 'SR' IS INTENDED FOR GENERAL ARCHITECTURAL ACCENT LIGHTING ONLY AND DOES NOT CONTRIBUTE TO SITE LIGHTING LEVELS. REFER TO SHEET DR64, BUILDING ACCENT LIGHTING, FOR ADDITIONAL INFORMATION.
- B. EXTERIOR ACCENT LIGHTING FIXTURE TYPE 'SS' IS NOT SHOWN ON PLAN. FIXTURE TYPE 'SS' IS MOUNTED TO UNDERSIDE OF OVERLOOK PLATFORM FOR LIGHTING OF AXON ICON AND DOES NOT CONTRIBUTE TO SITE LIGHTING LEVELS. REFER TO SHEET DRG.4, BUILDING ACCENT LIGHTING, FOR ADDITIONAL INFORMATION

Schedule										
Symbol	Label	QTY	Manufacturer	Catalog Number	Description	Lamp	Filename	Lumens per Lamp	LLF	Wattage
	SA1	9	SELUX Corporation	AV4-R3W-SA-0 -L1-0 40-(POWER CORD LENGTH)-(FINISH)-(VOLTAGE) / SSS 12'-0" ON 3" CONCRETE BASE	Avanza 450 w/ 0 Tilt	LED	AV4-S1-0 -L105-R3W- 30-120.ies	3565	0.91	56
0	SB2	5	SELUX Corporation	(2) AV6-R5-L2-0 -L105-40-(POWER CORD LENGTH)-(FINISH)-(VOLTAGE) / SSS 17.5' W/2.5' BASE	Twin-head Avanza 600 Typ V w/ 0 Tilt	LED	AV6-S1-0 -L105-R5-30- -120.IES	6450	0.91	214
	sc	29	SELUX Corporation	AV6-R3W-L1-0 -L105-40-(POWER CORD LENGTH)-(FINISH)-(VOLTAGE) / SSS 17.5' W/2.5' BASE	Avanza 600 w/ 0 Tilt	LED	AV6-S1-0 -L105-R3W- 30-120.ies	6418	0.91	107
	SD	266	AXIS LIGHTING	WBSLED 750 80 40 S 4' (FINISH) UNV DP 1 SC	AXIS LIGHTING WET BEAM DIRECT LED LUMINAIRE WITH WHITE REFLECTOR AND WHITE TRANSLUCENT LENS	LED	WBSLED-750-80-35- S.ies	2975	0.91	33
	SF	95	SELUX Corporation	IBL-3.5-2Q90-40-(FINISH)-(VOLTAGE)	Cast gray aluminum housing, clear plastic enclosure	LED	IBL-X-2Q90-30-XX-120- -DS.ies	1083	0.91	14.12
	SG	36	COLE LIGHTING	L612W-(FINISH)-4K	3-3/4"L. X 14"W. X 4"H. LED STEPLIGHT 8 MODULES WITH 3 4000K LEDS WITH CLEAR TEMPERED GLASS LENS	LED	L612_L12125007.IES	147	0.91	8.88
	SH1	48	SELUX Corporation	MEXRL-R3-5G530-40-(FINISH)-UNV / SSS 9'-0" ON 3" CONCRETE BASE	MODULAR EXELIA LED. TYPE 3	LED	EXRL-X-R3-5G530-30- XX-UNV.ies	4686	0.91	50
	SK	5	SELUX Corporation	AV6-R3W-SW-0 -L105-40-(POWER CORD LENGTH)-(FINISH)-(VOLTAGE)	Wall mount Avanza 600 w/ 0 Tilt	LED	AV6-S1-0 -L105-R3W- 30-120.ies	6418	0.91	107
	SP	10	BEGA	33361-K4 (FINISH)	WALL MOUNT	LED	33361_BEGA_IES.ies	1726	0.91	19.5
	SR	ACCENT LIGHTING	KELVIX	SW3 (LENGTH) 40K (BENDING) (FEED POINT) (FEED LENGTH) - USING A MODIFIED FIXTURE OF 580nm	LED NEON RIBBON LIGHT	LED	Signwave 3 - 4000K - 1 meter.IES	480	0.91	12
	SS	ACCENT LIGHTING	Aculux	AX2SQ A G2 15LM 40K 80CRI 35D ZT MVOLT + 2SQAPIN BD (FLANGE STYLE/FINISH) WET	2" SQUARE ADJUSTABLE ACULUX 18W LED, FLOOD OPTIC	LED	AX2SQ_A_G2_15LM_30 K_80CRI_35D_FPC_120 _+_2SQAPIN_BD_WET. ies	947	0.91	17.29



455 NORTH THIRD STREE SUITE 250 PHOENIX, AZ 85004 602.265.2200 www.smithgroup.com





ISSUED FOR	YR	DATE
	_	
	_	
	=	
DESIGN REVIEW	20	11SEF



EXTERIOR ACCENT LIGHTING FIXTURE TYPE 'SR' IS NOT SHOWN ON PLAN. FIXTURE TYPE 'SR' IS INTENDED FOR GENERAL ARCHITECTURAL ACCENT LIGHTING OBLY AND DOES NOT CONTRIBUTE TO SITE LIGHTING LEVELS. REFER TO SHEET DR6.4, BUILDING ACCENT LIGHTING, FOR ADDITIONAL INFORMATION.

12 1.2 1.6 12 0.1 00 0 00 0 0 0 0 0 0

0 0 1 6 8 0 3 0 1 0 3 1 2

0.0 1.7 8.0 0.1 0.1 0.0 0.0 0.0 0.1 0.2 0.6 50 15 21 53 51 50 50 50 50 50 50 50 50 50 51 52 42 42

4 4 1 26 34 35 22 28 2 24 35 4 1 9.6 27 47 21 9.0 62 86 24 32 45 84 29 31 37 5.7 25 84 3 1 31 22 22 24 19 28 66 31 51 28 20 42 56 45 1.5 04 1.1 46 59 36 36 18 0.7 20 21 0.5 12 31 48 37 30 77 32 28 70 28 19 21 1.8 3.7 43 22 05 03 1.1 63 61 3.5 1.1 0.4 0.2 0.5 0.8 66

E MAYO BLVD

9 26 32 28 31 38 25 ,5 41 27 34 28 1.2 0.5 0.6 1.3 0.8 0.3 0.2 0.5 0.6 0.2 0.1 0.1 0.3 22 4.6 8 32 4 25 29 34 22 26 32 28 32 49 1.6 5.7 1.7 63 3.6 1.3 5.6 22 3.3 1.1 52 5 (5.1 5.4 1.4 5.9 6 21 25 21 20 29 22 7 7 8 36 38 80 49 10 31 64 5.4 24 5.9 4.0 63 3.2 5.5 5.1 6.1 5.2 5.2 5.6

9 2.1 5.1 4.5 2.8 4.0 2.2 5.4 2.6 1.5 1.6 0.9 0.7 2.2 2.9 2.1 0.9 0.8 6 2 3 5 3 4 5 2 0 3 5 2 1 2 7 3 7 2 7 1 7 1 7 5 7 5 5 7 0 7 1 7 6 4 5 3 7 1.4 1.4 1.3 1.1 1.2 1.1 3 1.5 1.5 2.2 2.5 1.3 1.0 2.4 3.4 0.9 0 1 1.1 1.3 1.3 1.4 1.8 1.8 2.4 3.5 2.5 3.2 3.8 17 1.7 6.0 6.0 2.0 0.

8 2.4 3.3 4.2 1.3 1.1 1.1 1.7 5.6 5.5 5.4 5.4 5.5 5.9 1.4 1.1 4 0.9 0.8 0.8 0.6 0.4 0.5 0.6 1.0 1.1 0.6 0.4 1.7 4.3 5.5 3.6 4 05 0,7 1,0 0,7 0,4 0,9 0 5,0 4,2 1,6 0,3 1,5 4.4 0.6

5 21 40 45 24 04 11 1 1 45 48

6 2.4 64 6.0 1.6

1.4 0.3 5.1 06 30 00 00 00 0,0 0.0 0.0 0.0 x o.o o.o o.o o.o o.o o.o o.o o.o x **∖**0.0 t.0 t.0 t.0 t.0 t.0 t.0 t.0 t.0 t.0

1 00 00 00 00 00 00 00 00 SHEET DR7.220 00 00 00 07 01 01 03 08 22 27 /19 89 46 71 12 26 34 25 80 34 12 16 30 28 81 88 13 07 14 32 44 37 79 19 08 10 20 43 54 22 04 01 00 1 to 1 to 6 to to to to 6 to 60 to 6 4 th du to da ao ao 10 to to to do do to to to 2 to a 1 to 1 to 1 1.4 4.7 37 30 20 1.2 to 1 16 54 33 55 46 12 1.1 1/27 33 20 78 20 0 8 08 21 63 42 58 45 1.1 1.1 33 40 34 73 20 to to 2 23 27 35 0 40 01 12 61 40 00 00 00 00 27 04 02 01 02 05 25 65 23 27 23 15 11 41 56 16 47 72 11 12 55 71 34 36 16 08 10 34 78 79 21 21 12 13/54 70 24 30 15 06 03 02 13 43/66 0,0032 00 0,100 00 00 00 00 00 00 00 00 108 04 01 01 01 03 07 27 8 30 78 32 10 11,37 48 34 68 18 07 14 29 24 47 79 15 07 10 22 25 21 79 42 1.1 10 25 26 33 78 13 04 02 02 07 14

0 00 00 00 00 00 27 02 0 00 00 00 00 00 00 01 03 10 5 15 6 32 47 18 11 20 72 34 38 35 13 10 26 78 32 48 27 00 00 14 73 34 35 37 12 08 20 49 33 77 85 07 03 02 04 22 1 \$ 62 62 61/60.00 00 00 00 00 00 00 01 01 02 10 12 30 50 57 13 10 12 15 15 17 11 12 28 57 25 78 52 00 00 12 50 51 16 152 11 12 13 17 16 78 17 04 02 03 23 57 1 01 01 00 00 00 01 1 01 01 01 01 01 02 03 06 09 12 35 39 13 23 32 18 39 54 33 13 29 30 16 20 47 22 10 20 28 20 22 58 29 13 27 26 47 27 47 13 03 02 09 47 1 1 91 01 91 91 91 01 01 01 01 02 03 10 17 1.8 10 06 07 08 10 4.8 73 78 23 73 13 1.4 66 59 28 33 15 09 1.1 52 78 \$3.32 77 1.1 1.5 76 53 27 28 13 05 02 02 1.3 42/ h b to 1 02 02 02 03 03 03 02 06 16 25 51 28 25 05 03 03 05 (x 18 17 29 51 13 16 23 23 48 79 15 07 1. 23 30 56 77 14 08 74 26 24 56 79 12 03 02 02 06 7 2 03 03 04 05 06 07 10 08 05 13 42 39 49 50 18 04 02 02 02 02 04 05 10 27 22 17/58 34/17 22/21 09 09 31 36 18 22 21 09 12 45 35 17 24/22 07 03 02 04 03/02 6 07 08 09 13 14 18 20 27 10 21 52 50 34 30 13 02 02 02 02 03 05 09 12 09 16 58 36 47 46 1.1 06 14 50 47 14 08 15 54 44 30 41 1.1 04 02 05 22 1/ 4 \$7 \$8 \$5 \$6 \$3 \$1 - 5 \$3 \$10 \$7 \$6 8 8 6 \$5 \$8 21 \$6 23 \$7 \$5 \$6 \$4 \$1 \$4 \$0 \$ \$6 \$2 \$2 \$7 \$5 \$6 \$2 \$7 \$5 \$4 \$2 \$6 4 28 31 22 28 31 24 4 3 10 34 3 10 50 3 52 54 7.7 30 30 50 55 5.1 50 4 5.5 4.2 54 50 4 53 5.7 21 25 20 58 32 32 57 36 7.3 7.0 7.9 50 50 50 7.1 40 58 50 50 70 4 50 70 \$ 34 74 34 34 - 28 \$1 39 7.3 to 6 3 3 357 29 to 44 52 35 57 to 2 08 74 to 6 02 03 7.1 to 64 34 08 fo 20 22 37, 34 7.2 26 38 20 20 4.5 26 06 02 02 00 1 27 57 25 1.9 25 1.7 1 4 1.5 1.5 1.1 05 04 0.8 53 59 4.3 24 1.7 0.5 02 0.8 0.3 0.3 0.3 0.4 0.9 88 52 1.9 1.0 3.1 0.6 5.7 1.8 0.8 1.0 40 7.3 5.3 4.0 1.6 0.7 0.3 0.2 0.6 1.2 1/1.5 1 1.6 17 1.7 1.7 1.6 21 1.2 22 3.5 24 0.9 0.4 0.6 1.3 1.7 1.9 0.8 0.5 0.6 1.3 1.2 0.8 0.7 1.5 21 1.8 20 1.8 0.5 0.9 3.5 6.1 4.5 1.2 0.4 0.6 1.7 2.4 4.4 2.8 1.5 0.4 0.2 0.3 2.6 3.9 1 23-20 37 32 33 37 39 27 38 27 3.1 0.9 0.8 0.7 0.7 40 0.3 0.3 0.7 1.7 40 0.3 3.3 1.1 5.7 61 3.9 1.1 0.4 0.2 0.3 0.8 21 2.5 0.9 0.3 1.5 28 5.3 27 1.6 0.6 0.2 0.2 10 5.0 \$2

EXTERIOR ACCENT LIGHTING FIXTURE TYPE 'SS' IS NOT SHOWN ON PLAN. FIXTURE TYPE 'SS' IS MOUNTED TO UNDERSIDE OF OVERLOOK PLATFORM FOR LIGHTING OF AXON ICON AND DOES NOT CONTRIBUTE TO SITE LIGHTING LEVELS. REFER TO SHEET DR6.4, BUILDING ACCENT

SMITHGROUP SUITE 250 PHOENIX, AZ 85004 602.265.2200 0.0 \$.0 5.0 5.1 5.1 \$.0 5.0 \$ ARIZONA STATE ROUTE TOT 5.1 t.3 t.2 t.1 0.0 t.0 t.0 t.

www.smithgroup.com



NOT FOR PORTE IN THE PROPERTY OF THE PORTE IN THE PORTE I

DESIGN REVIEW 20 11SEP

E MAYO BLYO

1 SITE PHOTOMETRIC PLAN A





SITE PHOTOMETRIC PLAN

DR7.2.1

SUITE 250 PHOENIX, AZ 85004 602.265.2200 www.smithgroup.com

Statistics

0.1 0.1 0.2 0.2 0.3 0.2 0.7 0.6 0.4 0.3 0.3 0.3 0.3 0.5 0.8 1.2 1.2 1 5.2 5.4 5.7 1.6 2.3 2.2 3.0 2.3 1.2 5.6 5.4 5.3 5.4 5.7 1.1 1.7 1.9 1 0.2 0.4 0.6 1.4 1.8 2.4 3.1 2.5 1.9 1.4 1.1 0.5 0.4 0.5 0.8 1.3 2.1 2.7 2.8 .1 0.2 0.6 1.0 1.4 1.6 1.9 1.6 1.5 1.4 1.1 0.7 0.4 0.3 0.4 0.7 1.5 2.5 3.5 3.7 0.1 0.3 0.8 1.4 1.3 1.2 1.0 0.7 0.6 0.6 0.5 0.4 0.3 0.2 0.3 0.5 1.5 2.7 4.4 5.2

3.2 2.9 2.8 2.3 1.6 1.3 1.2 1.2 1.2 1.2 1.3 1.5 2.1 2.3 2.4 2.7 2.8 3.7 3.3 2.8 2.0 1.2

2.8 3.2 3.2 3.1 2.3 2.1 1.8 1.9 2.1 2.4 3.4 2.9 2.7 2.7 2.4 3.3 2.9 2.9 2.0 1.2 0.7

2.4 3.6 4.0 3.5 3.2 2.4 2.3 2.1 2.2 3.1 3.0 3.2 2.2 1.3 1.4 1.4 0.6 0.6 0.5 0.6 0.4 0.2

3.1 2.3 1.5 0.8 0.6 0.5 0.5 0.5 0.4 0.3 0.2 0.1 0.1 0.1 0.1 0.1 0.1 0.1 0.1 0.2 0.2 0

3.0 2.8 1.4 5.9 5.6 5.6 5.6 5.4 5.2 5.2 5.1 5.1 5.1 5.1 5.2 5.2 5.1 5.1 5.1 5.1 5.1 5.1

3.1 2.5 1.8 1.2 1.4 1.3 5.8 5.6 5.4 5.3 5.2 5.2 5.1 5.2 5.4 5.4 5.4 5.3 5.1 5.1 5.1 5.1 5.1

2.3 2.3 2.2 1.9 2.6 2.3 1.5 0.9 0.6 04 0.5 1.1 3.7 40 2.9 1.6 07 0.3 0.1 0.1 0.1 0.0

1.8 2.1 2.1 2.4 4.4 3.9 1.8 1.2 5.8 5.6 1.1 2.5 3.4 3.3 2.9 2.8 1.8 5.3 5.1 5.1 5.0 5.0 5

<u>5.7 1.5</u> 1.4 1.7 1.8 2.9 5.7 5.0 2.2 1.1 5.8 5.8 1.2 1.4 1.4 5.9 1.5 3.1 4.3 5.3 5.1 5.1 5.0 5.0 5.0 1.7 1.8 1.7 1.5 1.6 2.9 5.7 5.0 2.2 1.2 0.8 1.0 1.3 1.0 0.5 0 2 0.5 2 3 4.1 0 3 0.1 0.0 0.0 0.0 0.0

2.6 2.4 2.0 1.7 1.7 2.4 4.6 4.0 2.0 1.4 1.1 1.3 1.5 1.6 0.7 0.2 0.5 1.9 2.8 0.5 0.0 0.0 0.0 0.0 0.0 0.0 0.0

2.8 3.1 7.9 7.4 7.6 2.1 3. 2.9 2.0 7.3 7.1 7.5 2.2 2.5 7.4 0.2 7.4 7.1 7.6 0.5 0.1 0.0 0.0 0.0 0.0 0

3.2 2.8 1.9 1.4 1.5 1.7 3.0 2.7 1.6 1.2 1.1 1.5 2.5 2.7 2.0 0.2 0.3 0.8 1.5 0.7 0.1 0.0 0.0 0.0 0.0 0.0

26 23 1.9 1.5 1.6 23 32 30 22 1.3 1.0 1.5 27 27 1.9 0.2 0.2 0.7 1.9 24 0.2 0.0 0.0 0.0 0.0 0.0

1.7 2.0 1.7 1.5 1.6 2.4 5.2 4.4 2.1 1.4 1.1 1.5 2.3 2.7 1.6 0.2 0.1 0.5 2.2 4.4 0.3 0.0 0.0 0.0 0.0 0.0

0.9 1.9 1.6 1.2 1.3 2.8 7.0 5.7 2.2 1.1 0.9 1.4 1.8 1.9 0.9 0.2 0.1 0.3 1.6 4.1 1.2 0.0 0.0 0.0 0.0 0.0 0.0

1.2 2.0 1.6 1.4 1.5 2.6 5.3 4.7 2.1 1.3 1.1 1.4 1.9 1.2 0.6 0.1 0.1 0.3 1.3 2.4 1.0 0.1 0.0 0.0 0.1 0.1 0.1

2.3 2.2 1.9 1.5 1.6 2.4 3.8 3.5 2.2 1.4 1.3 1.5 1.8 1.4 0.7 0.1 0.1 0.2 0.7 1.4 0.6 0.1 0.0 0.0 0.1 0.3 0.3

3.2 2.6 1.9 1.3 1.5 1.8 2.8 2.6 1.7 1.3 1.1 1.5 2.1 2.1 1.1 0.2 0.1 0.2 0.5 0.9 0.6 0.2 0.0 0.1 0.2 0.7 2.

29 35 19 13 13 16 25 24 15 11 11 16 24 30 18 01 01 01 03 11 18 05 01 01 02 09 40

3.2 2.6 1.9 1.3 1.5 2.1 2.9 2.7 2.0 1.3 1.0 1.5 2.8 3.2 1.2 0.1 0.1 0.1 0.3 1.4 2.9 2.2 0.2 0.4 1.0 2.0 2.0 0

2.3 2.2 1.8 1.5 1.6 2.3 4.9 4.3 2.0 1.4 1.1 1.5 2.4 3.1 1.9 0.2 0.1 0.1 0.2 1.0 3.9 3.1 1.6 3.6 4.5 2.9 1.9 0.

1.2 2.0 1.6 1.3 1.4 2.9 6.6 5.7 2.2 1.2 1.0 1.5 2.2 2.3 1.3 0.2 0.1 0.2 0.3 1.0 3.1 3.8 1.5 2.0 1.5 1.5 0.9 0.4 0.

10 20 16 14 1.5 27 56 4.9 22 1.3 1.1 14 1.8 1.7 10 14 38 39 23 13 48 16 56 5.5 52 52 53 5.1

1.8 2.0 1.8 1.6 1.7 2.5 4.1 3.8 2.1 1.5 1.3 1.5 2.1 1.5 1.5 2.3 3.2 2.8 2.0 1.2 1.1 0.6 0.2 0.1 0.1 0.1 0.2 0.5 2.1 8.4 3

26 24 20 1.4 1.6 1.9 29 27 1.9 1.3 1.2 1.6 20 2.1 1.5 1.2 1.1 0.7 0.7 0.5 0.4 0.3 0.1 0.1 0.1 0.1 0.2 1.9 1.6 3.0 2

3.1 3.1 7.9 7.3 7.5 2.1 3.0 2.7 2.0 7.3 7.0 7.5 2.5 3.0 2.1 5.2 5.1 5.0 5.0 5.1 5.1 5.1 5.1 5.1 5.1 5.1 7.2 3.7 2.8 7.3 2.6 2.4 2.0 1.5 1.6 2.3 4.8 4.2 2.0 1.4 1.1 1.5 2.7 2.9 1.9 b.1 b.0 b.0 b.0 b.0 b.0 b.0 b.1 b.1 b.3 2.7 3.1 1.2 5 2.2

18 20 17 13 14 29 63 54 23 12 10 15 23 28 16 51 50 50 50 50 50 51 51 53 56 16 14 55 6

10 19 16 14 15 28 56 49 23 13 11 15 19 19 09 01 00 00 00 00 00 01 05 08 07 07 05 12 01 0

1.1 20 1.7 1.6 1.7 2.5 43 3.9 2.1 1.5 1.3 1/4 1.9 1.3 0.6 0.1 0.0 0.0 0.0 0.0 0.1 0.4 1.5 1.8 0.6 0.2 0.1 0.2 0.2 0.4 0.9

2.1 2.1 1.9 1.4 1.6 2.0 3.0 2.8 1.9 1.4 1.2 1.4 1.8 1.3 0.6 0.1 0.0 0.0 0.0 0.1 0.3 1.2 3.7 3.0 0.3 0.1 0.1 0.2 0.2 0.6 2.7 3.0

3.1 2.6 2.0 1.4 1.5 1.7 2.9 2.7 1.6 1.3 1.2 1.5 2.0 2.0 1.0 0.1 0.0 0.0 0.1 0.3 1.1 2.6 3.7 0.9 0.1 0.0 0.0 2.9 0.5 0.4 1.1 1.8 0.4

27 33 18 13 1.5 23 33 30 21 1.3 1.1 1.6 24 29 1.7 0.1 0.0 0.1 0.1 0.4 1.3 24 1.5 0.1 0.0 0.0 0.0 0.5 0.6 0.2 0.3 0.4 0.2 0.0

30 26 1.7 1.4 1.5 2.4 5.1 4.4 2.0 1.3 1.0 1.4 2.6 3.0 1.6 0.1 0.0 0.1 0.1 0.1 0.3 0.6 0.7 0.4 0.1 0.0 0.0 0.0 0.1 1.6 0.1 0.1 0.1 0.1 0.1 0.0 0.0

2.4 2.8 2.9 2.3 2.7 1.9 1.2 1.1 1.7 2.0 1.5 0.7 0.4 0.3 0.2 0.2 0.2 0.2 0.3 0.3 0.2 0

00 0.0 0.0 0.0 0.0 0.1 0.1 0.1 0.2 0.2 0.3 1.7 3.2 2.3 1.1 0.4 0.1 0.1 0.0 0.0 0.0 0.0 0.0 0.1 0.2 0.4 1.0 2.4 4.2 5.8 6.3 00 0.0 0.0 0.1 0.1 0.2 0.3 1.4 1.5 1.1 0.7 2.8 2.9 2.1 1.0 0.3 0.1 0.0 0.0 0.0 0.0 0.0 0.0 0.1 0.1 0.3 0.8 2.1 3.7 5.7 6.1

00 0.1 0.1 0.3 0.8 20 26 28 26 1.9 1.7 2.8 23 1.8 0.8 0.2 0.1 0.0 0.0 0.0 0.0 0.0 0.0 0.1 0.1 0.3 0.7 1.7 3.3 5.4 7.5 0/1 0/2 0/3 0/6 1.5 2.2 2.7 3.1 2.3 1.8 1.4 1.7 1.7 1.3 0/6 0/2 0/1 0/1 0/0 0/0 0/0 0/0 0/0 0/1 0/1 0/2 0/5 1.4 2.8 4.5 1/2

\$2 \$2 \$4 \$9 \$1.3 \$1.8 \$20 \$1.8 \$1.7 \$1.5 \$1.3 \$1.1 \$1.3 \$5.8 \$5.4 \$5.2 \$5.1 \$5.1 \$5.0 \$5.0 \$5.0 \$5.0 \$5.0 \$5.1 \$5.2 \$5.5 \$5.0 \$5.8

12 0.3 0.4 0.5 0.6 0.7 0.9 1.2 1.4 2.2 2.3 1.9 1.4 0.9 0.6 0.4 0.2 0.1 0.1 0.1 0.1 0.1 0.1 0.1 0.1 0.1 0.2 0.2 0.3 0.4 0.7 14 23 3.3 3 1 04 0.7 1.2 1.6 2.0 2.2 2.4 2.1 1.8 1.8 2.1 3.3 3.1 2.5 1.9 1.3 0.8 0.5 0.5 0.5 0.5 0.5 0.5 0.7 1.1 1.4 1.5 1.7 1.8 2.4 2.9 3.0 2.7

0.5 1.1 1.9 2.0 2.4 2.8 2.6 26 1.6

0.6 1.1 1.7 2.4 2.6 2.5 0.5 1.2 2.0 2.3 1.6

0.4 1.1 2.0 2.8

0.3 1.0 2.4 3.1 0.4 1.1 2.1 2.

0.5 1.1 1.9 2.0

0.5 1.0 1.4 1.4

0.5 1.0 1.6 1.0

0.5 1.0 1.5 1.6

105 11 20 2

0.4 1.1 2.1 2. 0.3 1.1 2.4 3.

0.4 1.2 2.1 2.9

0.5 1.1 1.9 2

0.5 1.0 1.4 1.4

0.5 10 16 1 0.5 1.0 1.5 1.

0.5 1.1 2.0 2.

0.4 1.1 2.1 2.

0.3 1.1 2.4 3.

0.4 1.2 2.1 2.9

0.5 1.1 1.9 2.0

0.5 1.0 1.4 1. MATCH 10.5 1.0 1.6 1.

0.4 1.1 2.1 2.9

0.3 1.1 2.4 3.1

0.4 1.2 2.1 2.

15 1 1 1 9 50 0.5 1.0 1.4 1.

0.5 1.0 1.6 1.0

0.5 1.0 1.5 1.

0.5 1.1 2.0 2.1

0.4 1.1 2.1 2.9

0.3 1.1 2.4 3.

0.4 1.2 2.1 2.9

SHEET DR7.2.3 0.5 1.0 1.5 1.0 1.5 1.0 1.5 1.0 1.5 1.1 2.0 2.

PROPERTY LINE - FC @ 6' AFG

SITE - FC @ GRADE

Max/Min

N/A

ARIZONA STATEROUTE 101

N/A

Avg

0.0 fc

AXON CAMPUS

+ 1.7 fc

0.0 fc 0.0 fc

NOT FOR CONSTRUCTION

o to to to to

.1 5.1 5.0 5.0 5.0 5.0 5.0 5.0 5.0

9 1.4 0.3 0.1 0.3 0.2 0.1

0 17 80 01 0 0.0 1.5 21 0.3 0.1 0.0 0.0

0.0 0 0.2 0.5 0.1 0.0 0.0 0.0 0.0

0.0 0.2 0.2 1.5 0.2 0.0 0.0 0.0 0.0 0.0

2.5 1.4 2.3 0.2 1.1 0.0 0.0 0.0 0.0 0.0 0.0 0.0

\$6 \$5 \$2 \$4 \$0 \$1 00 \$0 \$0 \$0 \$0 \$0 \$0 \$0

00 00 0.0 0.1 0.1 03 00 00 00 00 00 00 00 00 00 00 00

\$0.56 to 50 \$0 \$1 20 to 10 to 50 to 50 to

00 00 00 00 00 00 00 01 01 00 03 01 00 00 00 00 00 00 00 00

0.0 0.0

ISSUED FOR	YR	D.
		_
	_	_
	_	_
		_

DESIGN REVIEW 20 11SEP

DR7.2.2

SHEET NOTES

EXTERIOR ACCENT LIGHTING FIXTURE TYPE 'SS' IS NOT SHOWN ON PLAN. FIXTURE TYPE 'SS' IS MOUNTED TO UNDERSIDE OF OVERLOOK PLATFORM FOR LIGHTING OF AXON ICON AND DOES NOT CONTRIBUTE TO SITE LIGHTING LEVELS. REFER TO SHEET DR6.4, BUILDING ACCENT LIGHTING, FOR ADDITIONAL INFORMATION

EXTERIOR ACCENT LIGHTING FIXTURE TYPE 'SR IS NOT SHOWN ON PLAN. FIXTURE TYPE 'SR IS INTENDED FOR GENERAL ARCHITECTURAL ACCENT LIGHTING ONLY AND DOES NOT CONTRIBUTE TO SITE LIGHTING LEVELS. REFER TO SHEET DR6.4, BUILDING ACCENT LIGHTING, FOR ADDITIONAL INFORMATION.

1 SITE PHOTOMETRIC PLAN B





EXTERIOR ACCENT LIGHTING FIXTURE TYPE 'SR' IS NOT SHOWN ON PLAN. FIXTURE TYPE 'SR' IS INTENDED FOR GENERAL ARCHITECTURAL ACCENT LIGHTING ONLY AND DOES NOT CONTRIBUTE TO SITE LIGHTING LEVELS. REFER TO SHEET DRS. 4, BUILDING ACCENT LIGHTING, FOR ADDITIONAL INCORPAGING.

0.5 1.0 1.4 1.4

0.5 1.0 1.6

0.5 1.0 1.5

0.5 1.1 2.0 1

1 4 1 1 5 1 5

0.3 1.1 2.4 3 0.4 1.2 2.1 2.

0.5 1.1 1.9 2

0.5 1.0 1.6 1

0511201

104 11 21

0.3 1.1 2.4 3

0.4 1.2 2.1 2

0.5 1.1 1.9 2

0.5 1.0 1.4 1

10.5 1.0 1.6

1530351 0.5 1.1 2.0 2

0.4 1.1 2.1

0.3 1.1 2.4 3

0.4 1.2 2.1 1

0.5 1.1 1.9 2

0.5 1.0 1.4

0.5 1.0 1.6 1

0.5 1.0 1.5

0.5 1.1 2.0 2 0.4 1.1 2.1 2.9

14112531

0.5 1.2 2.1 2.3

0.4 1.1 2.1 2

13115431 0.4 1.2 2.1 2

0.5 1.1 1.9 2.

0.5 1.0 1.4 0.5 1.0 1.6 1

0.5 1.0 1.5

15 1 1 20 3 0.4 1.1 2.1 2. 0.3 1.1 2.4 3

0.4 1.2 2.1 2

0.5 1.1 1.9 2

0.5 1.0 1.4

10510161

10510151

105 11 20 2 0.4 1.1 2.1 2

0.3 1.1 2.4 3

0.4 1.2 2.1 2.

0.5 1.1 1.9 2

0.5 1.0 1.4 1 1530363

0.4 1.0 1.5 1

0.5 1.1 1.9 1

0.3 1.1 2.1 1 0.3 1.0 2.4 3.0 0.3 1.1 2.0 2.

104101618

0.3 0.7 1.0 1 b.2 b.5 b.7 b.5 0.2 0.2 0.3 0.3

14 12 52 59 53

0.5 1.0 1.4

EXTERIOR ACCENT LIGHTING FIXTURE TYPE 'SS' IS NOT SHOWN ON PLAN. FIXTURE TYPE 'SS' IS MOUNTED TO UNDERSIDE OF OVERLOOK PLATFORM FOR LIGHTING OF AXON ICON AND DOES NOT CONTRIBUTE TO SITE LIGHTING LEVELS. REFER TO SHEET DR6.4, BUILDING ACCENT LIGHTING, FOR ADDITIONAL INFORMATION

1.7 2.0 1.7 1.5 1.6 2.4 5.2 4.4 2.1 1.4 1.1 1.5 2.3 2.7 1.6 0.2 0.1 0.5 2.2 4.4 1.3 0.0 0.0 0.0 0.0 0.0 0.9 1.9 1.6 1.2 1.3 2.8 7.0 5.7 2.2 1.1 0.9 1.4 1.8 1.9 0.9 0.2 0.1 0.3 1.6 4.1 12 0.0 0.0 0.0 0.0 0.0 0.0 0.0 1.2 2.0 1.6 1.4 1.5 2.6 5.3 4.7 2.1 1.3 1.1 1.4 1.9 1.2 0.6 0.1 0 0 0.3 1.3 2.4 1.0 0.1 0.0 0.0 0.1 0.1 0.0 2.3 2.2 1.9 1.5 1.6 2.4 3.8 3.5 2.2 1.4 1.3 1.5 1.8 1.4 0.7 0.1 0.1 0.2 0.7 1.4 0.6 0.1 0.0 0.0 0.1 0.3 0. 3.2 2.6 1.9 1.3 1.5 1.8 2.8 2.6 1.7 1.3 1.1 1.5 2.1 2.1 1.1 0.2 0.1 0.2 0.5 0.9 0.6 0.2 0.0 0.1 0.2 0.7 2. 2.9 3.5 1.9 1.3 1.3 1.6 2.5 2.4 1.5 1.1 1.1 1.6 2.4 3.0 1.8 0.1 0.1 0.1 0.3 1.1 1.8 0.5 0.1 0.1 0.2 0.9 4.0 3.2 2.6 1.9 1.3 1.5 2.1 2.9 2.7 2.0 1.3 1.0 1.5 2.8 3.2 1.2 5.1 5.1 5.1 5.3 1.4 2.9 2.2 5.2 5.4 1.0 2.0 2.0 3 2.3 2.2 1.8 1.5 1.6 2.3 4.9 4.3 2.0 1.4 1.1 1.5 2.4 3.1 1.9 0.2 0.1 0.1 0.2 1.0 3.9 3.1 1.6 3.6 4.5 2.9 1.9 0. 12 20 1.6 1.3 1.4 2.9 6.6 5.7 22 1.2 1.0 1.5 2.2 2.3 1.3 0.2 0.1 0.2 0.3 1.0 3.1 3.8 1.5 20 1.5 1.5 0.9 0.4 0 20 1.6 1.4 1.5 27 5.6 4.9 22 1.3 1.1 1.4 1.8 1.7 10 1.4 3.8 3.9 2.3 1.3 1.8 1.6 0.6 0.5 0.2 0.2 0.3 0.1

8 20 1.8 1.6 1.7 2.5 4.1 3.8 2.1 1.5 1.3 1.5 2.1 1.5 1.5 2.8 3.2 2.8 2.0 1.2 1.1 0.6 0.2 0.1 0.1 0.1

26 24 20 14 16 19 29 27 19 13 12 16 20 21 15 12 11 07 07 05 04 03 01 01 01 01 01 02 09 16 30 24

3.1 3.1 1.9 1.3 1.5 2.1 3.0 2.7 2.0 1.3 1.0 1.5 2.5 3.0 2.1 0.2 0.1 0.0 0.0 0.1 0.1 0.1 0.1 0.1 0.1 1.2 0.7 2.8 1.7

2.6 2.4 2.0 1.5 1.6 2.3 4.8 4.2 2.0 1.4 1.1 1.5 2.7 2.9 1.9 0.1 0.0 0.0 0.0 0.0 0.0 0.0 0.1 0.1 0.3 2.7 3.1 10.0 0.8

1.8 2.0 1.7 1.3 1.4 2.9 6.3 5.4 2.3 1.2 1.0 1.5 2.3 2.8 1.6 5.1 5.0 5.0 5.0 5.0 5.0 5.1 5.1 5.3 5.6 7.6 1.4 5.5 5.

1.0 1.9 1.6 1.4 1.5 2.8 5.6 4.9 2.3 1.3 1.1 1.5 1.9 1.9 5.9 5.1 5.0 5.0 5.0 5.0 5.0 5.1 5.5 5.8 5.7 5.7 5.5 1.2 5.1 5.8

11 20 17 16 17 25 43 39 21 15 13 14 19 13 06 01 00 00 00 00 01 04 15 18 06 02 01 02 02 04 0

21 24 19 14 16 20 30 28 19 14 12 14 18 13 06 01 00 00 00 01 03 12 3/30 03 01 01 02 02 06 27 \$

3.1 2.6 2.0 1.4 1.5 1.7 2.9 2.7 1.6 1.3 1.2 1.5 2.0 2.0 1.0 0.1 0.0 0.0 1.0 0.3 1.1 2.9 3.7 0.9 0.1 0.0 0.0 0.5 0.4 1 1. 1.6 0.4

2.7 3.3 1.8 1.3 1.5 2.3 3.3 3.0 2.1 1.3 1.1 1.6 2.4 2.9 1.7 0.1 0.0 0.1 0.1 0.4 1.3 24 1.5 0.1 0.0 0.0 0.0 0.5 0.6 0.2 0.3 0.4 0.2 0.1

3.0 2.6 1.7 1.4 1.5 2.4 5.1 1.4 2.0 1.3 1.0 1.4 2.6 3.0 1.6 5.1 5.0 5.1 5.1 5.1 5.3 5.6 5.1 5.4 5.1 5.0 5.0 5.0 5.0 5.0 5.0 5.0

0,6 3,5 22 24 0,0 5,1 ,0 00 00 00 00 00 00 00 0 00 01 01 02 02 03 01 00 00 00 00 00 00 00 00 00 00 00 00 01 01 03 00 00 00 00 00 00 00 00 00 00 00 00

7 5 5 4 4 7 4 5 3 6 5 3 5 8 7

SMITHGROUP

SUITE 250 PHOENIX, AZ 85004

602.265.2200

www.smithgroup.com

0 0.0 tSHEET DR7.2.20 0.0 t 0 0 0 0 0 0 1 0 2 0 2 0 1 0 1 0 2 0 7 0 1 0 0 0 0 0 0 0 0 0 0 \$2 25 65 61 61 62 60 60 19 48 61 60 64 61 62 60 60 60 60 60 60 or or or or or or or or o 0.0/1.5 1/1.6 1/1.0 bo 56 to 50 to 10 \$1 20 to 50 to 50 to 1

\$6 1.1 1.6 1.8 1.2 1.1.1.8 27 30 20 21 1.3 07 06 09 1.3 0.8 08 18 18 30 21 22 31 22 31 22 31 22 34 31 32 34 31 31 36 0.3 0.3 05 05 1.3 06 0.3 03.07 201 102 20 50 39 14 25 66 26 29 67 27 35 64 23 33 65 25 41 38 29 18 60 39 26 67 32 28 67 28 27 67 28 32 64 18 53 28 67 28 27 67 29 32 64 18 53 28 67 28 27 67 28 27 11 09 08 07 7 47 - 32 00 22 50 36 18 18 26 72 27 31 78 28 37 70 24 35 71 26 48 48 38 38 19 18 54 127 73 38 28 74 30 08 07 03 15 57 19 92 24 39 26 27 41 27 3, 40 24 29 40 26 33 37 35 20 38 34 27 41 29 27 41 27 26 47 28 29 38 18 50 06 49 14 57 35 24 39 33 17 48 38 27 26 38 28 24 32 28 34 55 27 39 76 35 25 35 21 2 13 12 1.1 1.1 07 05 10 1 81 37 06 21 51 32 13 24 57 27 30 60 20 30 60 20 30 60 20 30 60 20 31 30 31 10 81 30 27 60 32 24 60 20 31 10 81 30 27 60 32 24 60 20 32 60 27 20 05 24 63 60 18 18 29 18 19 25 20 21 25 18 20 25 18 20 25 18 20 25 18 20 25 18 20 26 21 20 26 21 20 26 21 20 26 21 20 26 20 19 26 20 20 24 18 12 20 26 21 18 20 26 21 19 24 21 19 24 21 19 24 21 19 24 21 19 24 21 19 24 21 19 24 20 19 2 1843a 06 22 50 38 H3 26 73 28 30 74 27 36 70 23 34 71 25 43 33 21 8 55 41 26 73 32 28 74 28 27 74 28 27 74 28 23 71 18 57 07 58 \$8 42 20 \$1 42 22 57 35 20 \$5 34 12 \$9 37 24 20 \$6 \$7 10 10 14 09 08 08 06 04 05 \$6 10 11 10 6 04 17 \$3 55 \$\frac{\begin{align*} \begin{align*} \begin{align*}

DESIGN REVIEW 20 11SEP

E MAYO BLVD

Statistics Max Min Avg Max/Min Ava/Min PROPERTY LINE - FC @ 6' AFG 0.0 fc 0.0 fc 0.0 fc

1 SITE PHOTOMETRIC PLAN C





DR7.2.3

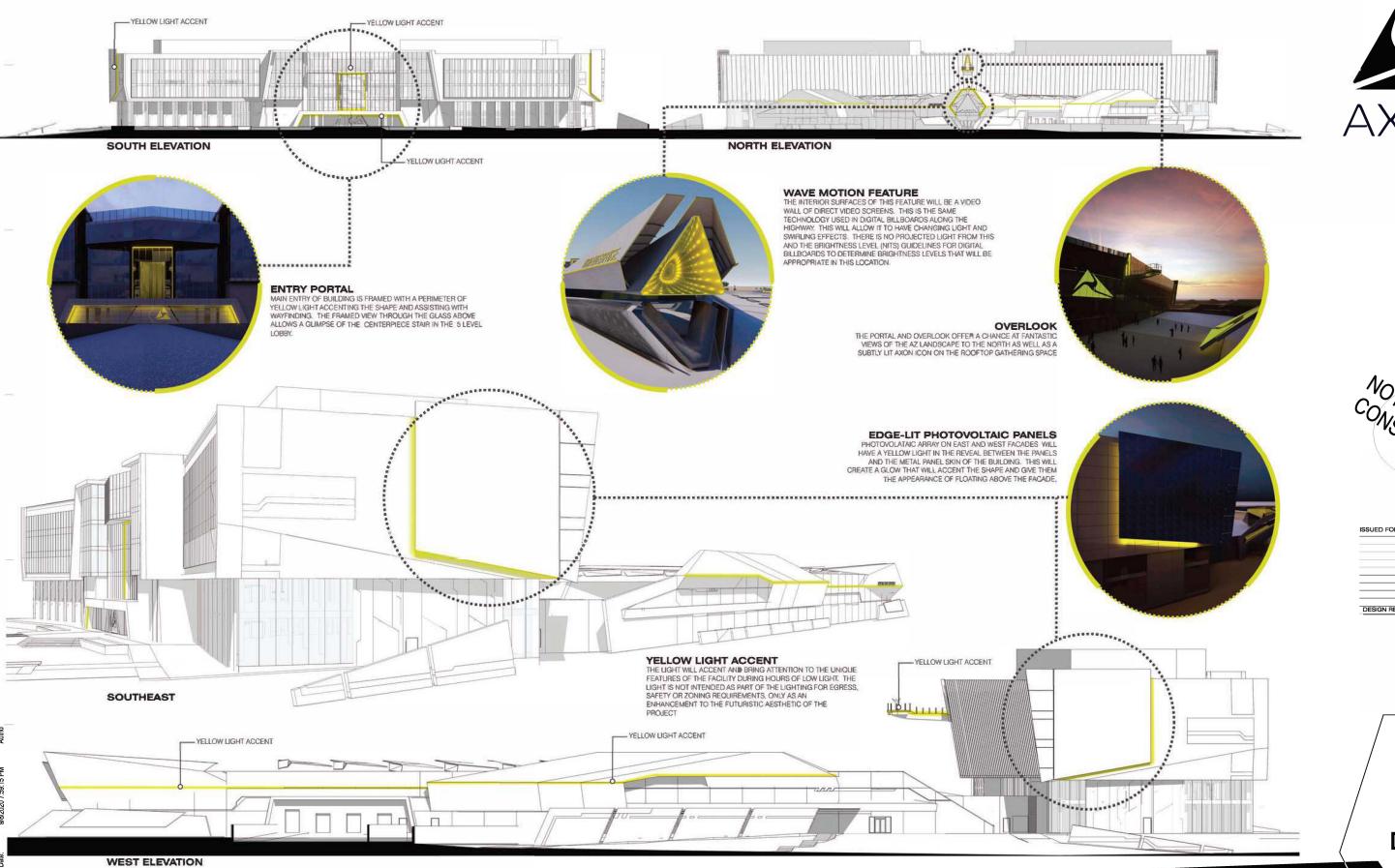
455 NORTH THIRD STREE SUITE 250 PHOENIX, AZ 85004 602.265.2200 www.smithgroup.com






SUED FOR	YR	DATE
	_	
	=	
	_	
	_	
	=	
DESIGN REVIEW	20	11SEP






ATTACHMENT 11





selux

Photometry









selux

selux

Conversion Chart		
Hounting Height	Hultiply	
10' (3.0 m)	1.27	
12' (5.7 m)	1.16	
16 (4.3 m)	1.07	
16' (4.9 m)	100	
16' (5.5 m)	0.84	

LED Information	Netural White (4000K)		Worm White (3000)		
(Bosed on RS Oprice)	1305	1,700	L105	L700	
	Perfore	nence			
Delivered Lumens	4316	2796	3600	2332	
Wettage	56	. 38	56	. 38	
Delivered Lumens per Wott	72	. 24	65	62	
	Photometric P	erformance			
Optics		Lin	101		
Distribution		710	eV		
Dark Sky / Full-Cutoff			16.		
	LED Specif	lications			
# of Emitters		1	6		
Color Temerature (CCT)	4000K 3000K			900K	
CCT Telerance (by LED Herufec- turers)		4.1			
CNI		141	80		

selux




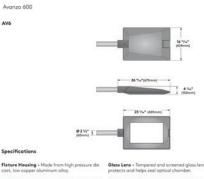
SMITHGROUP

SUITE 250 PHOENIX, AZ 85004 602.265.2200 www.smithgroup.com

NOTFOR

selux





selux

Prop 2 of 15 Select Corporation © 2000, T 645-055-1400, 800-735-8922, T 645-054-1401, www.select.si

(Pac. 800000)

In go containing effort or other the best product products, we operate the right to change, without extress, specifications or improvise that is not reported.

(All, 53,15)

when the foreign of the product. Septimization sheets facility of executions are contained an electronic sentence.


(All, 53,15)

R3N Optics / 1050mA / 4000K CCT

Conversion Chart		
Mounting Height	Multiply	
10" (3.0 m)	1.27	
12 (5.2 m)	1.86	
16 (4.5 m)	107	
16' (4.9 m)	100	
W (5.5 m)	0.64	

LED Information	Netural White (4000K)		Warm White (3000K)	
	1,105	1700	L105	1,700
	Perform	ence		
Delivered Lumens	7736	4953	6452	4151
Wattoge	107	72	107	72
Delivered Lumens per Wott	- 72	69	61	58
	Photometric Pr	rformance		
Optics	Lenses			
Distribution	Type V			
Dark Sky / Full-Cutoff	Yes			
	LED Specific	etions		
# of Emitters	22			
Color Temerature (CCT)	. 4000K 3000K			
CT Teleposes (by 170 Manufacturer)	- 75			








Salsus Corporation © 2019; T 845-554-1400, 609-735-9722, F 865-554-1401, www.selsus.co in a contraving effort to other the best product possible, we reserve the right to change, without notice, specifications or meterials that in our appriors will not other the function of the product. Springstoot in health found at new seals an one the most income warrises and supervised and other protects controlled and services are not the most income.

Floys 2 of 15
Sellus Corporation 9 2017, T461-534-1400, 500-733-922, F651-534-1601, www.selsus.ss
(Res. 002/2019)
In a continuing effort to offer the best product possible, we represent the right to durings, without notice, specificarrows or meterials that in our against an all reys
selfs, 55,34
selfs,

Salux Corporation 9 2019; T 845-554-800, 500-735-9727, F 845-554-1401, www.selux.us in a continuing effort to other the best product possible, we reserve the right to change, without notice; specifications or majorated ships in a surface and selections of the poduct. Socialization sheets found at wew-selux as one the most security of the poduct. Socialization sheets found at wew-selux as one the most security and superioris did of the printed or electronic services.



500 lm/ft 5.5 W/ft 91 lm/W 750 lm/ft 8.3 W/ft 90 lm/W

axis

BEAM4 LEL SURFACE MOUNT

Product drags and divelopment is an ingging process of disa Lipping the matter for right in their process of data Lipping to matter for right in their product information.

December 18, 2018

FILE NAME:WISS-LID-83.SPEC 1.8-00.2-63.-2.9 4T (1) 514.9-68.6-272

axis


1

OTHER MOUNTING OPTIONS

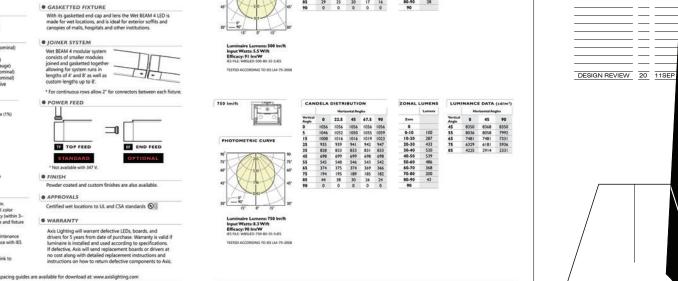
BEAM4 LED SURFACE MOUNT

| Probat therego and development is an imaginer process of the Capital Section 1 of the Capital

Ordering Guide







BEAM4 LCD SURFACE MOUNT

DR7.3.2

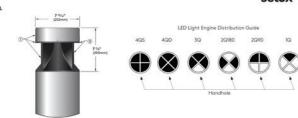
SUITE 250 PHOENIX, AZ 85004 602.265.2200 www.smithgroup.com

SMITHGROUP




NETI, 5 1002 475 IKTO 100 €

selux



ELECTRICAL SPECIFICATIONS at 120VAC-277VAC (at 347-480VAC) 2Q180/2Q90 LED CCT 76.8(70.3) 8



selux

1Q / 8W LED / 5000K CC

Canalog #: IBL.K-2090-50-XX-120-05 Report #: 197029-50 Maximum condets of 1229 or 42.5° from-Mounting Height + 4" (1.22 m) 158 Delivered Lumens 87 Lumens per Watt 80-10-08 80-10-08





selux



Catalog #: IBLX-20180-50-XX-130-05 Report #: 197024-50 Maximum candels of 1349 at 42.5° from: Mounting Height = 4* (1.22 m) 156 Delivered Lumens





NOT FOR CONSTRUCTION

SMITHGROUP

SUITE 250 PHOENIX, AZ 85004 602.265.2200 www.smithgroup.com

DESIGN REVIEW 20 11SEP

DR7.3.3


Type SG CATALOG NUMBER 612W **L600 SERIES** HOUSING WIDTHS for Recessed L803W + 4" (102mm) L606W + L609W = 10" (254mm) L612W + 1 6-1/4" (159mm) Proteomic data scalable for Significan can be developed at www.collegiforg.com/benefactor?


Jenetice box: Cast aluminum junction box.
Add suffix: J (Not available on £603 model).

Dismining: Universal voltage 0: 100 Vertex.
Add suffix: J (Not available on £603 model).

(£605,292 lm), £605-410, 756 lm),
(£605,292 lm), £605-410, 756 lm),
(£612,293 lm), £605-410, 1552 lm),
Add suffix: J (152,594 lm), £612-410, 15 Brenze faceglate: Salin finished, clear coated, Add suffix | −8 Alternate fries restor: Black or White. Add suffix | √−8 LK or | −9 WHT. For Custom color of sleath. Add suffix | √−6 Consult factory). Seasors: Photocoll. Add suffix | −PC. Occupancy Sensor: Add suffix | −PC. Buttory/Switch | −5 WHT. | −5 W C. W. Cole & Company, Inc. • 2560 N. Rosemead Boulevard • South El Monte, CA. 91733-1593 • Tel. (626) 443-2473 • Fax (626) 443-9253







NOT FOR CONSTRUCTION

SMITHGROUP


SUITE 250 PHOENIX, AZ 85004 602.265.2200 www.smithgroup.com

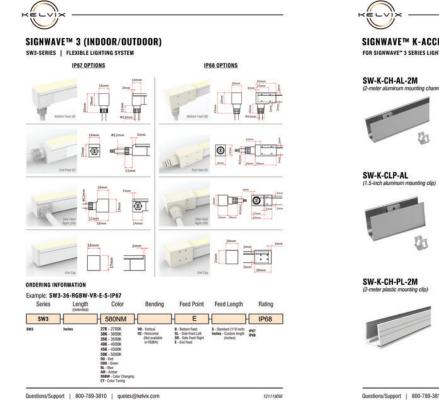
DESIGN REVIEW 20 11SEP

DR7.3.4


SHEET NOTES


- A. EXTERIOR ACCENT LIGHTING FIXTURE TYPE 'SR' IS NOT SHOWN ON PLAN. FIXTURE TYPE 'SR I'S INTENDED FOR GENERAL ARCHITECTURAL ACCENT LIGHTING ONLY AND DOES NOT CONTRIBUTE TO SITE LIGHTING LEVELS. REFER TO SHEET DR6.4, BUILDING ACCENT LIGHTING, FOR ADDITIONAL INFORMATION.
- S. EXTERIOR ACCENT LIGHTING FIXTURE TYPE 'SS' IS NOT SHOWN ON PLAN. FIXTURE TYPE 'SS' IS MOUNTED TO UNDERSIDE OF OVERLOOK PLATFORM FOR LIGHTING OF AXON ICON AND DOES NOT CONTRIBUTE TO SITE LIGHTING LEVELS. REFER TO SHEET DR6.4, BUILDING ACCENT LIGHTING, FOR ADDITIONAL INFORMATION






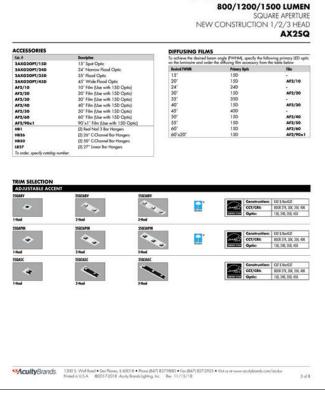
2" LED RECESSED MULTIPLE








VCULUX.



VCULUX.





SMITHGROUP

SUITE 250 PHOENIX, AZ 85004 602.265.2200 www.smithgroup.com







DEVELOPMENT REVIEW NARRATIVE

DEVELOPMENT REVIEW BOARD GUIDELINES:

A. In considering any application for development, the Development Review Board shall be guided by the following criteria:

1. The Board shall examine the design and theme of the application for consistency with the design and character components of the applicable guidelines, development standards, Design Standards and Policies Manual, master plans, character plan and General Plan.


The Axon campus has been designed with a consistent theme throughout the entire site, which conforms to the applicable guidelines, development standards, Design Standards and Policies Manual, master plans, Greater Airpark Area Plan and the General Plan. Consistency with these plans are detailed thoroughly in the rezoning narrative.

- 2. The architectural character, landscaping and site design of the proposed development shall:
 - a. Promote a desirable relationship of structures to one another, to open spaces and topography, both on the site and in the surrounding neighborhood;

The site has been designed and planned cohesively to ensure maximum compatibility between the structures, open space and landscape. The main Axon campus building is located at a central location on the site, with the parking and open space leading from the surrounding streets to the building.

b. Avoid excessive variety and monotonous repetition;

Axon has proposed a building that is interesting, varied and exciting. The materials are harmonious in color and texture but avoid monotony and the proposed colors tastefully reflect the Axon company signature look and colors. A sleek, modern look is achieved through the use of glazing, metal panels and exposed concrete. The building elevations reflect the unique, iconic design and shape that feature a central building high point which then moves to lower elevation heights as the building nears the borders of the site.



c. Recognize the unique climatic and other environmental factors of this region to respond to the Sonoran Desert environment, as specified in the **Sensitive Design Principles**:

- 1. The design character of any area should be enhanced and strengthened by new development.
 - Building design should consider the distinctive qualities and character of the surrounding context and, as appropriate, incorporate those qualities in its design.

The Axon campus building is designed to consider the qualities and character of the surrounding context and has incorporated some of these qualities into its design. The building design reflects the theme and color character of the existing commercial nature of the area, near the existing Axon building and office complexes, but the Axon campus distinguishes itself with a unique design.

This design intends to be minimally invasive to the natural feel of this area by featuring a large amount of glazing. The building color palette is muted in grey metal panels and exposed concrete, creating a desert industrial aesthetic.

- Building design should be sensitive to the evolving context of an area over time.

The Axon campus will be located in an undeveloped location near the Loop 101 Freeway and Hayden Road within the Greater Airpark Area. This area is envisioned as a mainly employment centric hub featuring industrial uses and design. The building is designed to create a lasting presence with quality materials and architectural features that incorporates existing character while solidifying the building's unique, iconic design as one-of-a-kind. The inclusion of a simple natural color palette will facilitate further cohesive development with a clean contemporary design.

- 2. Development, through appropriate siting and orientation of buildings, should recognize and preserve established major vistas, as well as protect natural features such as:
 - Scenic views of the Sonoran desert and mountains
 The site is located at the southeast corner of Hayden Road and the elevated Loop 101 Freeway. Given the proximity to the freeway overpass and on- and off-ramps, the development will not significantly alter the views of the desert from Hayden Road.
 - Archaeological and historical resources

A Cultural Review was compiled by Arizona State Land Department for the subject site in January 2020. The review reveals that no cultural resources were observed. If cultural resources are found during the course of construction, appropriate measure will be taken to ensure that any archeological, paleontological or historical objects are reported to the Director of the Arizona State Museum pursuant to A.R.S. §41-844.

- 3. Development should be sensitive to existing topography and landscaping.
 - A design should respond to the unique terrain of the site by blending with the natural shape and texture of the land while minimizing disturbances to the natural environment.

The building is designed to reflect natural changes in the desert environment and elevations, including rock formations and mountains. The Axon campus building design is inspired by space and science fiction and blends both this modern and contemporary concept with the character of the existing buildings around the site and the mountain and rugged terrain of the Sonoran desert. Additionally, the rounded triangular building shape mirrors the configuration of the parcel itself.

4. Development should protect the character of the Sonoran desert by preserving and restoring natural habitats and ecological processes.

The site is planned to be planted with native trees, shrubs and bushes. This will protect the character of the Sonoran desert and restore natural habitats. The native Sonoran desert plants included in the planting palette are as follows:

Blue Palo Verde and Ironwood Trees, Chuparosa and Creosote shrubs,

Century Plants, Saguaro cacti, Ocotillo accents and Triangle Leaf Bursage and Black Dalea groundcover.

- 5. The design of the public realm, including streetscapes, parks, plazas and civic amenities, is an opportunity to provide identity to the community and to convey its design expectations.
 - Streetscapes should provide continuity among adjacent uses through use of cohesive landscaping, decorative paving, street furniture, public art and integrated infrastructure elements.

The streetscape will provide continuity by improving Mayo Boulevard and the roundabout at Perimeter Drive. This portion of improvements does not include Hayden Road streetscape but a cohesive landscape palette is proposed for the north side of Mayo Boulevard, including native desert trees and shrubs consistent with existing nearby landscaping.

6. Developments should integrate alternative modes of transportation, including bicycles and bus access, within the pedestrian network that encourage social contact and interaction within the community.

The site is located at the southeast corner of Hayden Road and the Loop 101 Freeway with convenient access to an existing Pedestrian / Bicycle Corridor. The site is located close to nearby multi-family residential development, providing easy access for multi-modal transportation for employees residing close to the site.

- 7. Development should show consideration for the pedestrian by providing landscaping and shading elements as well as inviting access connections to adjacent developments.
 - Design elements should be included to reflect a human scale, such as the use of shelter and shade for the pedestrian and a variety of building masses.

The proposed development will be well landscaped and reflect the human scale from Hayden Road and Mayo Boulevard. As the building nears the Loop 101 Freeway, the building scale is enlarged, providing scale to the vehicles traveling on the Freeway.

The building mass will be broken up into a variety of heights and materials including metal and glass panels and painted different shades of grey with Axon Yellow accents. The front (south) of the building, facing Mayo Boulevard, will consist of glass and grey metal panels mixed with concrete. The combination of colors and material create a unique, modern, architecturally interesting and appealing design.

- 8. Buildings should be designed with a logical hierarchy of masses:
 - To control the visual impact of a building's height and size

The highest point of the Axon building is located at the entrance, facing the parking lot and ensuring appropriate access to the building. The building moves to lower elevation heights as the building gets narrower. The impact of the building height will be similar to that of nearby freeway elevations.

- To highlight important building volumes and features, such as the building entry.

As described above, the important features of the building will be accented by changes in the building height - the tallest section of the building at the building entrance and widest section. Other features of the building include an observation deck on the northwest side of the building entrance portion overlooking the manufacturing portion of the building.

- 9. The design of the built environment should respond to the desert environment:
 - Interior spaces should be extended into the outdoors both physically and visually when appropriate

The Axon campus building is designed to unite the interior and exterior building spaces. This includes the extension of the observation deck from the 5th floor and the inclusion of an atrium on the ground level, which opens up the building from the ground floor up to the fifth floor. An amphitheater is also planned at the front (southeast) of the building, along with tiered event space and an outdoor dining patio on the west side of the building.

- Materials with colors and coarse textures associated with this region should be utilized.

The hardscape planned for the exterior of the site will incorporate the colors and textures of the region, including plain gray concrete, finished in light broom and integral color concrete with a light acid etch finish. Raised planters are proposed in the tiered event space, which will feature native desert plants, bringing the surrounding character of the desert into the project design.

The landscape colors are generally uniform in native shades of green with some accents provided by flowering ground covers and shrubs.

- A variety of textures and natural materials should be used to provide visual interest and richness, particularly at the pedestrian level. Materials should be used honestly and reflect their inherent qualities

The materials and textures provided will be used in their natural state, including metal and concrete panels. The panels will either be used with a natural finish or be painted a complimentary neutral color to provide richness and visual interest. Because the site is intended to function as a campus, pedestrian experience is key to ground floor design to convey a desert industrial aesthetic that pays homage to Axon's technical nature and Scottsdale's natural desert beauty.

- Features such as shade structures, deep roof overhangs and recessed windows should be incorporated.

Shade will be provided via roof overhangs, angled architecture and a shade structure over the tiered event space.

- 10. Developments should strive to incorporate sustainable and healthy building practices and products.
 - Design strategies and building techniques, which minimize environmental impact, reduce energy consumption, and endure over time, should be utilized.

The site has been designed to incorporate a xeriscape landscape palette to minimize water usage. Additional sustainability features of the building include high performance glazing, photovoltaic (solar) panels, and low to no VOC interior materials and finishes. The large amounts of glass provided on the exterior of the building will ensure an abundance of daylight into the internal spaces, which will reduce lighting and energy usage.

- 11. Landscape design should respond to the desert environment by utilizing a variety of mature landscape materials indigenous to the arid region.
 - The character of the area should be emphasized through the careful selection of planting materials in terms of scale, density, and arrangement

The landscape palette is a mixture of native desert trees (Ironwood, Blue Palo Verde), shrubs (Creosote, Chuparosa), accents (Century Plant,

Ocotillo, Saguaro) and ground cover (Black Dalea, Triangle Leaf Bursage) intermixed with hybrid trees and plants bred for the Sonoran desert environment (Thornless Mesquite, Pink Dawn Chitalpa). The arrangement and density of the plants has been carefully planned to provide groundcover and shade but reflect natural groupings and plantings.

- The landscaping should complement the built environment while relating to the various uses.

The planned landscape planting around the building is orderly and organized, with raised planters around the building base and tiered event space. As the landscape is distanced further from the building, it is arranged to reflect the natural environment and plant groupings and densities.

- 12. Site design should incorporate techniques for efficient water use by providing desert adapted landscaping and preserving native plants.
 - Water, as a landscape element, should be used judiciously
 The landscape palette has been carefully curated with the natural
 Sonoran desert in mind native, low water usage plants have been
 chosen for the site. Water usage for landscape will be minimal and the
 water provided to the site for landscape will be used judiciously.
 - Water features should be placed in locations with high pedestrian activity.

A water feature has been designed for the Axon campus site, at the front of the building entrance, which will have the highest density of pedestrian activity. The water feature will adhere to City of Scottsdale Code of Ordinances Article VII Division I Section 49-242 for Water Conservation.

- 13. The extent and quality of lighting should be integrally designed as part of the built environment.
 - A balance should occur between the ambient light levels and designated focal lighting needs.

The lighting for the Axon campus has been designed to balance between the ambient light levels and designated focal lighting needs while serving as a unique design element to the iconic feature building in Axon signature Yellow. - Lighting should be designed to minimize glare and invasive overflow, to conserve energy, and to reflect the character of the area.

The site lighting has been designed to minimize glare and invasive overflow. The lighting will be designed to be no more intense than light from the adjacent Loop 101 Freeway.

- 14. Signage should consider the distinctive qualities and character of the surrounding context in terms of size, color, location and illumination.
 - Signage should be designed to be complementary to the architecture, landscaping and design theme for the site, with due consideration for visibility and legibility.

The Axon campus signage will be designed to be both unique and identifying as well as tasteful and considerate of the character of the surrounding area. Future signage will be integrated with the overall design aesthetic including materials and colors.

- d. Conform to the recommendations and guidelines in the **Environmentally Sensitive Lands (ESL) Ordinance**, in **the ESL Overlay District**; and
 The Axon campus site is not located in the ESL Overlay District.
- e. Incorporate unique or characteristic architectural features, including building height, size, shape, color, texture, setback or architectural details, in the **Historic Property Overlay District**.

The Axon campus site is not located in the Historic Property Overlay District and does not have any existing buildings on the site.

3. Ingress, egress, internal traffic circulation, off-street parking facilities, loading and service

areas and pedestrian ways shall be so designed as to promote safety and convenience.

As shown in the Pedestrian Circulation Plan and Vehicular Circulation Plan, vehicular access to the site comes from Hayden Road, along Mayo Boulevard and into two separate entries, which lead directly to the vehicular parking locations. Pedestrian circulation will lead from the paring areas directly into the building from all sides of the building.

The Axon campus loading and service area is situated on the north side of the building, away from the pedestrian uses and in a distinct and safe designated location.

4. If provided, mechanical equipment, appurtenances and utilities, and their associated screening shall be integral to the building design.

Mechanical equipment is provided and screened in a manner that blends into the building design with the use of grey metal panels, similar to those used on the lower elevations of the building. Portions of mechanical equipment adjacent to the Loop 101 Freeway will not be screened as the freeways itself will act as the screening.

- 5. Within the Downtown Area, building and site design shall:
 - a. Demonstrate conformance with the **Downtown Plan Urban Design & Architectural Guidelines**;
 - b. Incorporate urban and architectural design that address human scale and incorporate pedestrian-oriented environment at the street level;
 - c. Reflect contemporary and historic interpretations of Sonoran Desert architectural traditions, by subdividing the overall massing into smaller elements, expressing small scale details, and recessing fenestrations;
 - d. Reflect the design features and materials of the urban neighborhoods in which the development is located; and
 - e. Address building mass, height, materials, and intensity transitions between adjacent/abutting Type 1 and Type 2 Areas, and adjacent/abutting Type 2 Areas and existing development outside the Downtown Area.

The proposed Axon campus site is not located within the Downtown Area.

- 6. The location of artwork provided in accordance with the Cultural Improvement Program or Public Art Program shall address the following criteria:
 - a. Accessibility to the public;
 - b. Location near pedestrian circulation routes consistent with existing or future development or natural features;
 - c. Location near the primary pedestrian or vehicular entrance of a development;
 - d. Location in conformance with the Design Standards and Policies Manual for locations affecting existing utilities, public utility easements, and vehicular sight distance requirements; and
 - e. Location in conformance to standards for public safety.

The proposed Axon campus is not utilizing the PDB Overlay District zoning in Scottsdale.

B. The burden is on the applicant to address all applicable criteria in this section.

This narrative addressed the above criteria applicable to the Axon campus development.

DESIGN GUIDELINES FOR OFFICE DEVELOPMENT

The following Design Guidelines for Office Development have been addressed for the proposed Axon campus development:

Site Design and Planning:

Natural and Built Site Characteristics

Topography - Grading / Drainage

1. Site planning should respond to the natural characteristics of a site such as topography/ drainage patterns, existing vegetation, and visual resources. Proposed development (i.e. buildings, parking, and other features) should be designed and adapted to the specific site as opposed to altering the character and form of the site to accommodate development.

The site is graded uniquely due to its proximity to the Loop 101 Freeway as well as a drainage channel currently being constructed. These present some constraints to grading the site but our civil engineers have designed the site so as to not interfere significantly with the existing grading conditions. Drainage will be implemented through numerous runoff basins and landscape islands. The landscape palette will include various Sonoran desert plant species that will effectively provide soil erosion control and stabilization. The building itself is a one-of-a-kind, iconic design intended to provide corporate identity of Axon at this location.

Vegetation

The vegetation provided will include a variety of native plant species such as Ironwood and Blue Palo Verde trees, Ocotillo and Saguaro cacti. Only desert-appropriate vegetation has been planned for the site and will be placed in strategic, natural locations and densities.

2. The orientation of buildings and outdoor spaces should consider the effect of sun angles and other climatic conditions and the preservation of views.

The Axon campus building is oriented at a diagonal so no one side of the building will receive the full effect of the sun on either east or west and the building architecture includes angles and building overhangs to protect southwest facing walls and windows from the sun. The location of the site, at the southeast corner of the Loop 101 and Hayden Road, ensures that the location of the building will not block views of the desert to the north as the Freeway on-and off-ramps and overpass exist in this location. Additionally, the building will be built to preserve the views to the direct east of the site.

Outdoor space is planned for the entryway of the building, with tiered event space covered by a shade canopy and additional covered outdoor dining space on the west side of the building. An atrium has been included inside the building, connecting the ground level to the fifth level of the building, providing employees the sensation of being outside.

Response to Context

- 3. Build upon the established development pattern of the surrounding area. The site is located at the intersection of Hayden Road and the Loop 101 Freeway, surrounded by various commercial and industrial uses and buildings and vacant parcels. The building reflects that character of the built environment, using greys, metal, glass and concrete materials that have been utilized by other existing buildings close to the site. The plant palette has been planned with native desert plant species, pulled from southwestern Arizona.
- 4. Site plans should demonstrate an understanding of how the new development will be served by utility systems. The development team should work proactively with utility providers to coordinate and locate to the developments advantage any above ground equipment and related improvements considering that the best location(s) for such equipment is not always the one that is most convenient or least expensive. Below grade equipment vaults should be considered in some contexts if a grade level solution that is visually unobtrusive cannot be achieved. The utility locations for this site have been planned and are provided on the landscape plans and provided for on the Preliminary Improvement Plan.
- 5. Locate above ground utility equipment and related improvements away from visually featured areas of the landscape and where possible 30 to 50 feet back from important intersections. Where possible, group or co-locate equipment to more effectively provide accessibility and screening.
 Utility locations have been carefully planned and are located away from important intersections.
- 6. The site plan design should demonstrate a coordinated approach with the site plans of adjacent development (existing or planned).

 The Axon campus site is designed with a similar approach as other sites in the vicinity. The main building will be separated from the surrounding uses and lots by the perimeter drive (Mayo Boulevard), parking and landscape. Mayo

Boulevard is a shared access drive from Hayden Road and services the neighborhood and commercial buildings to the south.

The site has been designed to separate refuse, loading, etc. from the pedestrian and employee access to the building. Loading and refuse is located off of a separate drive which does not conflict with pedestrian uses. Additional phases of the site, including potential civic uses and future Axon buildings have been planned for with street alignments off of Hayden Road.

7. Not all development contexts are suitable for continuation in some development proposals nor do all areas or uses within in a community always present opportunities for interface. In situations where the continuation of an existing pattern of development is not desirable or is not feasible, the applicant should establish and document in the project narrative why the proposed design alternative is preferred and how the project will benefit the neighborhood and the community.

The site is situated in an ideal location for the Axon campus uses - other commercial uses exist in the area, and the close confines of the Loop 101 Freeway make the site undesirable for residential uses.

- 8. Unless constrained otherwise, buildings should have a strong relationship to the street including a functional public entrance that is also a visual focus for the building. In place of street oriented public entrance, a strong pedestrian connection that establishes a sense of a formal public entry may be substituted. The building will not necessarily be used or accessed by the general public. The entryway of the building is strongly defined with a water feature, arcaded entryway and interior Axon logo, all of which promotes intuition of a formal entrance.
- 9. Where appropriate buildings should be used to help enclosure and define exterior spaces that are human scaled and furnished to encourage human use. The Axon campus building will include an exterior tiered amphitheater and seating area, shaded by a canopy, for employee and company use. This area will be accented with landscape planters and a water feature, tastefully designed at human scale and encourage human use.
- 10. The siting of buildings and parking areas should reinforce existing desirable spatial characteristics such as a common setback, rhythms or patterns established by building masses and their relationship to the street and to each other

(illustration). Parking in front setbacks is generally discouraged especially in areas with high pedestrian activity or potential.

The building and the parking relate to each other appropriately, separated by obvious drives and landscape islands. The parking and parking lot aisles all lead to the building entrance and parking is located behind the landscape setbacks from the perimeter streets.

Circulation and Parking

11. The circulation and parking areas of adjoining sites should be coordinated to the extent possible in the interest of efficiency and to reduce the dominance of the private automobile on the community landscape. Simultaneously, pedestrian movement should be reinforced and supported by site plans wherever possible in the interest of enhancing the walk-ability of commercial areas. The desirability of connectivity to residential development should be evaluated on a case-by-case basis.

This site will utilize the existing street system of Mayo Boulevard, with access to Hayden Road. Additional, interior access road will be constructed around the building and through the site, ensuring that the appropriate vehicles are able to access their designated locations, without pedestrian conflicts.

- 12. Developments that exceed the parking required by City code or recognized industry standard are discouraged. All projects should seek opportunities and incorporate design features or transportation management strategies that strive to reduce automobile use (i.e. enhanced accessibility to public transit, enhanced pedestrian connectivity, trip reduction programs).
 - Although the development at this phase will exceed the required number of parking spaces (1,049 required and 1,083 provided), the 34 extra vehicular parking spaces ensure that all employees have parking and that parking for the Axon campus will not spill over into the adjacent neighborhood or other commercial uses. Additionally, the parking provided may serve future development on the rest of the site at a later date. At this time, the site and the adjacent streets are not serviced by the Valley Metro transit system.
- 13. Site planning should work to disperse parking areas as opposed to creating singular expanses of pavement.
 - The parking is provided on the site in three separate locations, all separated from each other by landscape islands and drive aisles.

14. The use of varied paving materials (i.e. concrete pavers, stabilized granite and paving materials with textural and color variations) are encouraged to help relieve monotonous expanses of asphalt.

Five different types of paving materials and ground cover are proposed for the site including plain gray concrete in Light Broom finish, Integral Color Concrete in Light Acid Etch finish, asphalt, 3"-8" Stone Cobble and ½" Screened Decomposed Granite. These various ground covers provide textural and color variation and relieve monotony.

Pedestrian, Transit and Bicycle Facilities

18. Clearly delineated pedestrian paths (or open plazas) should connect building(s) with each other, parking areas, perimeter sidewalks and trails, and transit facilities. Developments are encouraged to make internal connections to adjoining sites whenever such connections will encourage walking over driving to the same destination.

The pedestrian paths connect to the building entrance and each other, leading from the parking areas. The surrounding uses are commercial and industrial in nature and it is unlikely that visitors to the Axon campus will also patronize the surrounding uses.

Enhanced Pedestrian Areas

23. Developments should feature an enhanced pedestrian area(s) (i.e. a plaza, patio, courtyard, linear promenade, terrace or usable landscaped area) scaled accordingly to the size and demands of the particular user or facility. Some zoning categories set forth specific requirements for such spaces.

The Axon campus will provide a tiered event space and amphitheater at the entrance of the building, complete with a shade structure, planter boxes and shade. Additional outdoor space will be provided in the form of a covered dining patio on the west side of the building. The size of the outdoor amenity spaces is appropriate for the size and the demand of the building.

25. Enhanced pedestrian areas should exhibit a higher level of design treatment incorporating seating, water features, sculpture, trash receptacles/ash urns, pedestrian scaled lighting, and other furnishings as appropriate for the specific user.

The dedicated pedestrian area has been designed to incorporate seating, a water feature, pedestrian scale lighting and landscape planters, all which will enhance the outdoor experience of the user.

Architecture

Local Influence on Design

The Greater Airpark Character Area Plan is addressed in the Rezoning portion of the narrative.

1. Building design should consider foremost the unique qualities (both natural and built) character of the surrounding area.

The building is designed to be both unique and unifying to the surrounding area. The materials and colors reflect the commercial and industrial uses surrounding the site and the distant mountain range and the desert landscape pulls from the surrounding Sonoran desert.

2. Multiple buildings on the same site or in closely related areas should share a common architectural theme and a similar vocabulary to that of nearby buildings. Precise replication or mirrored images of the same building on the same site or in the same area without adjustment for the building's unique setting and orientation are discouraged.

The Axon campus building will be the first building on the site. Future buildings are intended to share a common theme with the Axon campus, including glass facades, grey metal panels and unique, identifying signage and accents.

- 3. Architectural expressions that recall historic or current architectural styles that are unrelated or poorly adapted to the region are generally discouraged. The building is designed to reflect the current architectural character of the area.
- 4. Unless otherwise indicated by an historic local context, building designs should demonstrate a coherent response to regional preferences and influences as further delineated in the section on "Regional Context".

The regional context of the area is reflected in the design and architecture of the building.

Regional Influence on Design

5. A building's design should refer to the dominant horizontal landforms of the Sonoran Desert and the southwest. Generally, a building's profile should step in increments to achieve full height. Forms of dramatic vertical proportion should accentuate the horizontal.

The Axon campus building is designed with a tall section of the building at one point and elevation stepdowns. The majority of the building is horizontal, with slight accents protruding from the building.

9. The use of covered walkways, trellises, arcades and similar architectural shading features is encouraged where pedestrian use will be heaviest (i.e. building entries and port-a coheres, pathways between building/transit facilities, perimeter locations where pedestrian activity justifies). Avoid creating areas of redundant shade such as occurs by placing an awning beneath an extended eave

The building entrance, the most heavily accessed location on the site, will feature a pedestrian arcade, with tiered, shaded event space on each side.

11. Roof pitches should be shallow, not to exceed a pitch of 4:1 (rise to run) or flat.

The proposed roof line of the Axon campus building will either be flat or have a very slight rise, created by metal wall panels and the metal panel exoskeleton.

Scale and Proportion

12. New development should respect the predominant scale of development in the surrounding area especially the scale of development on adjoining sites.

This proposed new development will be approximately the same scale as the surrounding commercial and industrial uses. The scale is appropriate based on the location of the adjacent Loop 101 Freeway and the Hayden Road on- and off-ramps.

Architectural Detail, Material and Color

22. All sides of a building should reference consistent architectural detail and character. All site walls and screen walls should be architecturally integrated with the building or master planned area.

All four sides of the Axon campus building are consistent in architectural detail and character. This includes metal panels, a metal panel exoskeleton and glass glazing.

<u>Mechanical Systems</u>

29. HVAC and other mechanical systems must be screened in a manner that is architecturally integrated and considerate of the overall composition of the building.

The proposed HVAC and other mechanical equipment proposed for the roof will be screened with metal panels that blend into the character of the overall composition of the building.

Office Industrial, Office Warehouse and Office Aircraft Hanger

48. The exterior design of a building should reveal where possible differences in its internal function as expressions of height, massing and the composition of their elevations.

The Axon campus building will include both manufacturing uses and office uses - the office portion will be located at the southeast side of the building, built to five-stories in height. The manufacturing section of the building, angled to a point at the most northwest portion of the building, will have a be housed in a lower elevation "behind" the office use.

49. All industrial buildings, including pre-cast and sit-cast concrete structures, should incorporate sufficient architectural detail in the form of applied finishes, integral textures, patterns, colors, three dimensional recesses and projection. The building is designed to house both office and industrial uses. The industrial / manufacturing use is located at the northwest section of the building and the exterior elevations have a variety of finished including metal panels, a metal panel exoskeleton, photovoltaic panels and concrete tilt panels. The colors include various shades of grey and signature Axon yellow accents.

Landscape Design

2. Unless otherwise constrained, landscaping should reinforce the character of neighboring properties and abutting streetscapes.

The proposed landscape palette includes various native desert species of trees, shrubs, accents and groundcover, all of which come from the surrounding Sonoran desert and have been used in the surrounding developments.

3. As a general rule, low water use and drought tolerant plants are preferred. Exceptions to this would include perennial plantings in private settings and in public/quasi-public settings that are intended to provide enjoyment to the larger community.

The proposed native species of trees, including Blue Palo Verde and Ironwood, bushes, including Creosote and Chuparosa, accents, including Saguaro and Ocotillo cacti and groundcover, including Black Dalea and Triangle Leaf Bursage, are all native to southwest United States and therefore, are low water use and drought tolerant plants.

12. A combination of dense landscaping, site walls, or berming/mounding should be provided to screen parking facilities, service and loading areas,

maintenance areas, storage areas, trash enclosures, utility cabinets and other similar elements.

Landscape has been provided along the exterior of the west side of the site where the loading and refuse will be located. This section of the site will also be shielded from the view of vehicles on Hayden Road by the future uses planned for the site.

Lighting

5. Lighting should operate for only the minimum number of hours required and should then be reduced in level or turned off. The design of lighting systems should anticipate lighting levels that will vary depending on building use, hours of operation, occupancy, and seasonal changes.

The proposed lighting for the site will conform to the City of Scottsdale standards are be appropriate for the uses on site.

7. Avoid competing light levels and ensure balanced light levels on-site and between adjacent properties. The exterior lighting design must take into consideration background lighting levels, lighting from other sources, and characteristics of the surrounding area.

The lighting planned for the Axon campus will be balanced and take into consideration the background lighting levels from other sources and the characteristics of the surrounding area.

Corporate Identification / Signage

1. Business identity, either by awnings, accent bands, paint or other applied color, literal depiction of a product, decorative roof details or materials should not be the dominant architectural feature. Accent colors should be used judiciously and corporate colors should be modified in intensity and chroma to fit within the larger proposed palette of colors and materials.

The Axon logo and specific yellow color will be applied to the building as an accent rather than a dominant architectural feature. The accent color has been applied to building to provide architectural interest and is complimented by the grey tones and materials of the larger proposed palette.

5. Repetitious signage on a building front should be avoided.

Rather than provide repetitious signage on the building front, the Axon logo is strategically placed inside the building, yet visible to the outside via the glass window fronts and atrium.

SCOTTSDALE DESIGN STANDARDS & POLICIES MANUAL

The following General Considerations & Requirements from the Scottsdale Design Standards & Policies Manual, Chapter 2, Site Planning, have been addressed regarding the Axon campus development.

Additional Design Guidelines

Site Context - Terrain: The Axon campus has been designed to incorporate the natural site landscape features into the design. This includes a native desert plant palette proposed in natural groupings and densities. The site is located at the intersection of the Loop 101 Freeway and Hayden Road, therefore natural views are not readily available but open spaces for employees have been incorporated into the building and native landscape is provided in this location in landscape planters.

Site Context - Buffering for Adjacent Land Uses: The site is diagonally adjacent to a residential use across Mayo Boulevard, therefore, buffering has been employed in the site design to separate the commercial and industrial uses in the Axon building from this residential neighborhood. This includes locating the refuse and loading as far north from the residential use as possible, separating the Axon building from the neighborhood with the parking lot, landscape islands and landscape setbacks, and orienting the building so that the office and commercial portion of the Axon building is the closest to the neighborhood while the manufacturing and industrial portion of the Axon building is located adjacent to the Loop 101 Freeway.

Site Context - Airport & Airpark Development: The site is located within the Scottsdale Airport Area and the Airport Vicinity Development Short Form is provided in the formal submittal package to the City of Scottsdale.

Site Context - Site Design Standards: The mechanical roof equipment will be screened from view via metal screens that match the character and design of the Axon campus building.

Site Context - Outdoor Lighting Ambient Lighting Zones: The proposed site is located in the Suburban Area, which allows for moderate to higher density uses. The site lighting is designed to be appropriate for this location in order to provide a safe, well-lit environment.

On-Site Circulation & Parking Area Design

Emergency Access & Fire Lanes: A Fire Access Plan is provided with this formal submittal plan set and provides locations of fire lanes, FDC and hydrant locations.

Parking Areas: The parking on the site has been designed to conform to the City of Scottsdale Zoning Ordinance. The landscape materials proposed for the parking lot landscape islands are part of the native plant palette curated for this site and are heat tolerant trees, bushes, accents and groundcovers. None of the parking aisles proposed will feature dead end turnarounds and the parking surface will be comprised of asphaltic pavement.

Refuse Collection: The location of the refuse is above ground and located in a location that is easily accessible for refuse trucks. The approach will provide vertical clearance and provides a minimum 50-foot radius for turnaround.

Pedestrian Circulation Within a Development: The pedestrian circulation has been designed to clearly lead from the parking areas to the front of the building entrance and should avoid conflicts with vehicles throughout the site.

Landscape Design

Landscape Design - Design Standards: The plant palette provided will adhere to the ADWR Low Water Use / Drought Tolerant plant list. The plants proposed will not be planted in either a PUE or Emergency Vehicle Access Easement and will be planted at least 7 feet from an underground public water or sewer lines, etc. and the proposed plant palette does not include the prohibited plants listed.

The decomposed granite on the site has been proposed as installed at a minimum of 2" depth, per the design standards. Trees will not be planted to overhand vehicle lanes or within 2 feet overhand at the head of a parking stall.

DEVELOPMENT REVIEW BOARD CRITERIA ANALYSIS

Per Section 1.904. of the Zoning Ordinance, in considering any application for development, the Development Review Board shall be guided by the following criteria:

- 1. The Board shall examine the design and theme of the application for consistency with the design and character components of the applicable guidelines, development standards, Design Standards and Policies Manual, master plans, character plan and General Plan.
 - The applicant states compliance with the Scottsdale Sensitive Design Principles and Office Design Guidelines in detail as part of their project narrative. (Attachment 13)
 - Staff finds that the proposal is generally consistent with the Zoning Ordinance as well as the Character and Design element of the General Plan, and the Greater Airpark Character Area Plan (GACAP), which designates the site as Employment. Additionally, staff has found the site to be designed in general conformance with the Design Standards & Policies Manual.
- 2. The architectural character, landscaping and site design of the proposed development shall:
 - a. Promote a desirable relationship of structures to one another, to open spaces and topography, both on the site and in the surrounding neighborhood;
 - b. Avoid excessive variety and monotonous repetition;
 - c. Recognize the unique climatic and other environmental factors of this region to respond to the Sonoran Desert environment, as specified in the Sensitive Design Principles;
 - d. Conform to the recommendations and guidelines in the Environmentally Sensitive Lands (ESL) Ordinance, in the ESL Overlay District; and
 - e. Incorporate unique or characteristic architectural features, including building height, size, shape, color, texture, setback or architectural details, in the Historic Property Overlay District.
 - The applicant states the building is designed to be both unique and unifying to the surrounding area, and to unite the interior and exterior spaces. Materials and colors reflect the commercial and industrial uses surrounding the site and the distant mountain range, and the desert landscape pulls from the surrounding Sonoran Desert. Sustainability features, such as high-performance glazing, solar paneling and low to no VOC interior materials and finishes, have been incorporated into the building design. The site is thoughtfully designed to separate the delivery and service area from the main parking area.
 - Staff finds the proposed development is generally consistent with the City's Sensitive Design Principles and other design guidelines. The proposed building has a contemporary design style utilizing concrete and metal panels, accented by a metal panel exoskeleton. Though gray hues make up a majority of the building façade, "warmer" gray tones are utilized, as opposed to the slate or dark gray tones discouraged by the guidelines. Some of the paneling is yellow in color, which though a corporate color, is consistent with some of the natural desert vegetation. Photovoltaic panels are incorporated into the building design on the east and west sides of the building to promote sustainability. Unique shapes and forms, planer differentiation, and score lines provided in the tilt up panels create visual interest and help break up the mass. Most of the proposed landscaping is selected from the Arizona Department of Water Resources Low Water-Use Drought-Tolerant Plant list.

- 3. Ingress, egress, internal traffic circulation, off-street parking facilities, loading and service areas and pedestrian ways shall be designed as to promote safety and convenience.
 - The applicant states the proposed plan provides pedestrian connections from the building to the parking areas.
 - Staff finds the Ingress, egress, internal traffic circulation, off-street parking facilities, loading and service areas and pedestrian ways have been designed to promote safety and convenience. The site plan proposes a 5-story office component, and a single-story manufacturing component, with two vehicular access points at Mayo Boulevard. The delivery and service area is thoughtfully located at the northwest corner of the building, effectively separated from the main parking field where the majority of pedestrian circulation is provided. The driveway loops through the front of the site, providing 2 access points on 81st Street. Pedestrian facilities are provided from the parking area to the building entrances. Though not shown, staff will coordinate with the applicant to provide at least one pedestrian connection from the building to Mayo Boulevard.
- 4. If provided, mechanical equipment, appurtenances and utilities, and their associated screening shall be integral to the building design.
 - The applicant states the proposed mechanical equipment will be roof mounted and fully screened by metal paneling similar to the paneling used in the body of the building.
 - Staff finds the proposed mechanical equipment will be screened by metal paneling that is integral to the building design.
- 5. Within the Downtown Area, building and site design shall:
 - a. Demonstrate conformance with the Downtown Plan Urban Design & Architectural Guidelines;
 - b. Incorporate urban and architectural design that address human scale and incorporate pedestrian-oriented environment at the street level;
 - Reflect contemporary and historic interpretations of Sonoran Desert architectural traditions, by subdividing the overall massing into smaller elements, expressing small scale details, and recessing fenestrations;
 - d. Reflect the design features and materials of the urban neighborhoods in which the development is located; and
 - e. Incorporate enhanced design and aesthetics of building mass, height, materials and intensity with transitions between adjacent/abutting Type 1 and Type 2 Areas, and adjacent/abutting Type 2 Areas and existing development outside the Downtown Area.
 - This criterion is not applicable.
- 6. The location of artwork provided in accordance with the Cultural Improvement Program or Public Art Program shall address the following criteria:
 - a. Accessibility to the public;
 - b. Location near pedestrian circulation routes consistent with existing or future development or natural features;
 - c. Location near the primary pedestrian or vehicular entrance of a development;
 - d. Location in conformance with Design Standards and Policies Manual for locations affecting existing utilities, public utility easements, and vehicular sight distance requirements; and
 - e. Location in conformance to standards for public safety.
 - This criterion is not applicable.

DEVELOPMENT INFORMATION

Zoning History

The site was annexed into the City in 1963 by Ord. 169 and zoned to Single-family Residential District (R1-35). In 1986, the site was rezoned from R1-35 to the Planned Community (P-C) District with a P-C comparable zoning of I-1 as part of the Core South zoning case (11-ZN-1986). The I-1 District is intended to allow light manufacturing, aeronautical, and office uses to sustain and enhance major employment opportunities. Professional offices, laboratories, manufacturing, and warehousing are permitted as principal uses.

Community Involvement

With the submittal of the application, staff and the applicant notified all property owners within 750 feet of the site. As of the publishing of this report, staff has not received any community input regarding the application.

Context

The subject site is located at the southeast corner of N. Hayden Road and Loop 101 with freeway frontage. This is the first development for this portion of Crossroads. The proposed building is approximately 750 feet from the nearest adjacent residence. Please refer to the context graphics (attached).

Project Data

Total Building Area:

•	Existing Use:	Vacant

Proposed Use: Office/Manufacturing
Parcel Size: +/- 60 acres (net)
Office Space: 225,740 square feet
Manufacturing Space: 147,840 square feet
Warehousing Space: 27,505 square feet

Floor Area Ratio Allowed: 0.8
 Floor Area Ratio Proposed: 0.13

Building Height Allowed: 76 feet (exclusive of rooftop appurtenances; 19-ZN-

2002#8)

401,085 square feet

Building Height Proposed: 76 feet (exclusive of rooftop appurtenances)

Parking Required: 1,027 spacesParking Provided: 1,042 spaces

Open Space Required: 590,640 square feet (13.5 acres) at build-out;

cumulative

Open Space Provided: 365,904 square feet (8.4 acres) with this building

Stipulations for the Development Review Board Application: Axon

Case Number: 28-DR-2020

These stipulations are intended to protect the public health, safety, welfare, and the City of Scottsdale.

APPLICABLE DOCUMENTS AND PLANS:

- 1. Except as required by the Scottsdale Revised Code (SRC), the Design Standards and Policies Manual (DSPM), and the other stipulations herein, the site design and construction shall substantially conform to the following documents:
 - a. Architectural elements, including dimensions, materials, form, color, and texture shall be constructed to be consistent with the building elevations provided by Smithgroup, with a city staff date of 9/11/2020.
 - b. Location and configuration of all site improvements shall be consistent with the site plan provided by Smithgroup, with a city staff date of 9/11/2020, modified to accommodate required infrastructure improvements.
 - c. Landscape improvements, including quantity, size, and location shall be consistent with the preliminary landscape plan provided by Smithgroup, with a city staff date of 9/11/2020, modified to accommodate required infrastructure improvements.
 - d. The case drainage report provided by Wood Patel and accepted in concept by the Stormwater Management Department of the Planning and Development Services.

RELEVANT CASES:

Ordinance

A. At the time of review, the applicable Zoning cases for the subject site were: 13-ZN-2020 and 19-ZN-2002#6.

ARCHAEOLOGICAL RESOURCES:

Ordinance

B. Any development on the property is subject to the requirements of Scottsdale Revised Code, Chapter 46, Article VI, Section 46-134 - Discoveries of archaeological resources during construction.

ARCHITECTURAL DESIGN:

Ordinance

C. Building height shall not exceed 82 feet (exclusive of rooftop appurtenances) from the lowest floor elevation, per case 13-ZN-2020.

DRB Stipulations

- 2. All exterior window glazing shall be recessed a minimum of fifty (50) percent of the wall depth, including glass windows within any tower/clerestory elements. The amount or recess shall be measured from the face of the exterior wall to the face of the glazing, exclusive of external detailing. With the final plan submittal, the developer shall provide head, jamb and sill details clearly showing the amount of recess for all window types.
- 3. All exterior doors shall be recessed a minimum of thirty (30) percent of the wall depth, the amount of recess shall be measured from the face of the exterior wall to the face of the glazing, exclusive of external detailing. With the final plan submittal, the developer shall provide head, jamb and sill details clearly showing the amount of recess for all door types.

SITE DESIGN:

Ordinance

D. Site design to be modified as needed during construction plan submittal and review to comply with 13-ZN-2020 stipulations.

DRB Stipulations

- 4. A minimum 6-foot wide pedestrian connection shall be provided from the easternmost roundabout indicated on the site plan to the main entrance of the building.
- 5. All drive aisles that are fire lanes shall have a minimum width of twenty-four (24) feet.

LANDSCAPE DESIGN:

DRB Stipulations

- 6. Prior to the issuance of any building permit for the development project, the property owner shall submit landscape improvement plans that demonstrate how the salvaged vegetation from the site will be incorporated into the design of the landscape improvements.
- 7. Prior to the issuance of any building permit for the development project, the property owner shall submit landscape improvement plans that demonstrate the utilization of the City of Scottsdale Supplement to MAG Standard Specifications for the landscape and irrigation improvements within the public right-of-way median(s).
- 8. Landscape pots and/or raised landscape planters, with a minimum of 36 inches in diameter, a sufficient depth to support the root system of the plants located in the pots/planters, and an automatic irrigation system, shall be provided (if applicable).

EXTRIOR LIGHTING:

DRB Stipulations

- 9. With the exception of the private art features located at the "nose" of the building, the main building entrance and on the roof, all exterior luminaires shall meet all IES requirements for full cutoff and shall be aimed downward and away from property line, except for sign lighting.
- 10. Incorporate the following parking lot and site lighting into the project's design:
 - a. The maintained average horizontal luminance level, at grade on the site, shall not exceed 2.0 foot-candles. All exterior luminaires shall be included in this calculation.

- b. The maintained maximum horizontal luminance level, at grade on the site, shall not exceed 8.0 foot-candles. All exterior luminaires shall be included in this calculation.
- c. The initial vertical luminance at 6-foot above grade, along the entire property line shall not exceed 1.0 foot-candles. All exterior luminaires shall be included in this calculation.

VEHICULAR AND BICYCLE PARKING:

DRB Stipulations

11. Carport design shall be submitted for separate review and administrative approval.

AIRPORT:

DRB Stipulations

- 12. With the construction document submittal, the property owner shall submit an FAA FORM 7460-1 to the FAA for any proposed structures, appurtenances and/or individual construction cranes that penetrate the 100:1 slope. The elevation of the highest point of those structures, including the appurtenances, must be detailed on the FAA form 7460-1 submittal. The property owner shall provide Aviation staff a copy of the FAA determination letter prior to building permit issuance.
- 13. With the construction document submittal, the property owner shall submit an aircraft noise and overflight disclosure notice that is to be provided to occupants, potential homeowners, employees and/or students. The disclosure form shall be in in a form acceptable to the Scottsdale Aviation Director, prior to the issuance of any building permit, not including a native plant permit.

STREET DEDICATIONS:

Ordinance

E. Prior to the issuance of any building permit for the development project, the property owner shall make all 13-ZN-2020 stipulated right-of-way dedications to the City of Scottsdale.

STREET INFRASTRUCTURE:

Ordinance

- F. All street infrastructure improvements shall be designed and constructed in accordance with the Infrastructure Master Plans for the site, City of Scottsdale (COS) Supplement to MAG Specifications and Details, and the Design Standards and Policies Manual, and 13-ZN-2020 stipulations.
- G. Prior to the issuance of any building permit for the development project, the property owner shall submit and obtain approval of all required documents in accordance with and to construct all 13-ZN-2020 stipulations.

DRB Stipulations

14. All public sidewalks, curbs and gutters shall be integral colored concrete to match Davis, San Diego Buff.

WATER AND WASTEWATER:

Ordinance

H. Prior to the issuance of any building permit for the development project, the property owner shall submit and obtain approval of all required documents in accordance with and to construct all 13-ZN-2020 stipulations.

DRAINAGE AND FLOOD CONTROL:

DRB Stipulations

15. With the civil construction document submittal, the property owner shall submit a final drainage report that demonstrates consistency with the DSPM and the case drainage report accepted in concept by the Stormwater Manager or designee.

Subsequent submittal shall evaluate and address the following stipulations:

- Develop and submit exhibit depicting natural pre-development contours to identify locations of highest adjacent grade (HAG) and lowest adjacent grade (LAG). Note, it is important for the design team to be aware of FEMA's requirement to elevate all elechtromechanical equipment servicing subject building to regulatory flood depth (RFD).
- Design team should to consider regional Basin 53R emergency surface spillway location and associated potential for emergency surface overflow. In event of back to back major rainfall events, malfunctioning basin outfall via two barrel 60 inch pipes, or storm of magnitude greater than design standard; emergency spillway will experience surface overflow and send potentially significant discharge to the project site via existing ADOT LOOP 101 culvert crossings.
- Develop surface runoff routing summary table, which includes columns of volume required, volume provided and basin drain time.
- Submit topographic data in support of watersheds depicted on the off site drainage map. Note, offsite flows are subject to change upon review of subject topographic data.
- Depict pre and post development flows along downstream project boundary. Verify downstream capacity to receive post development flow if they are greater than pre development flows.
- 16. Demonstrate consistency with the accepted master drainage plan and report.
 - a. For any design that modifies the accepted master drainage report, the property owner shall submit a site-specific addendum to the final drainage report and plan, subject to review and acceptance by the Stormwater Manager or designee.
 - b. An addendum generated by the final drainage analysis for this site shall be added to the appendix of the final drainage report.
- 17. All headwalls and drainage structures shall be integrally colored concrete to blend with the color of the surrounding natural desert.

EASEMENTS DEDICATIONS:

Ordinance

I. Prior to the issuance of any building permit for the development project, the property owner shall dedicate all project related, per city published standards and requirements, city easements, to the City of Scottsdale on a final plat or map of dedication with associated site modifications made to accommodate.

ADDITIONAL ITEMS:

DRB Stipulations

18. Flagpoles, if provided, shall be one-piece conical tapered design and shall not exceed the height of the building.

Zimmer, Christopher

From: Rosemary Catroppa <cafeforte.az@gmail.com>

Sent: Wednesday, October 7, 2020 9:37 AM

To: Bloemberg, Greg

Subject: Proposed plans and the impact on the Stonebrook 2 community

↑ External Email: Please use caution if opening links or attachments!

Hello this is regarding my opposition to any changes regarding case #'s 716-PA-2020 / 13-ZN-2020 / 28-DR-2020.

I am a resident of the Stonebrook 2 community that will be directly impacted by the future plans regarding the case #'s above. I would like to formally note my opposition to these changes.

I would like to know why the developer is requesting a rezoning from P-C to P-CL-1. Which I believe would allow for a height increase from a 5 story to a 7 story building of which I am completely opposed. Please inform me of what steps, aside from the virtual open house, I can take in order for my opinion to be heard.

I have resided in my home in Stonebrook 2 since its inception in 1996 and have enjoyed the majestic view of the mountains from my backyard, these buildings will ruin the view which I have enjoyed for the last 24 years.

I am also concerned about the impact of traffic & the future of Mayo Blvd being rerouted. Can someone please explain to me the exact plans for the roads behind and around our development, and the forecasted impact of the traffic from these changes.

Thank You,

Rosemary Catroppa & Grace Rubel Stonebrook 2 residents since 1996

From: <u>DevelopmentReviewBoard@scottsdaleaz.gov</u>

To: <u>Development Review Board</u>

Subject: Development Review Board Public Comment (response #114)

Date: Wednesday, September 30, 2020 11:52:35 AM

Development Review Board Public Comment (response #114)

Survey Information

Site:	ScottsdaleAZ.gov	
Page Title:	Page Title: Development Review Board Public Comment	
URL: https://www.scottsdaleaz.gov/boards/development-review-board/public-comment		
Submission Time/Date:	9/30/2020 11:51:54 AM	

Survey Response

COMMENT					
Comment:	I have seen the preliminary design for the Axon development which is directly north of my neighborhood in North Scottsdale. Guy Phillips has advised me to reach out to your board regarding this project, specifically the color scheme and futuristic design. To say their current submission is in keeping with any sort of desert motif would be absurd. While there is an open meeting coming up, I do want to get this dialogue going because while we cannot stop progress, we can ask that those in charge remember that we as residents will have to look at this all day and night. The integrity of Scottsdale must be kept intact.				
Comments are limited to 8,000 characters and may be cut and pasted from another source.					
PLEASE PROVIDE YOUR NAME:					
First & Last Name:	Mary Kennett				
AND ONE OR MORE OF THE FOLLOWING ITEMS:					
Email:	mkennett94@aol.com				
Phone:	(480) 225-3756				
Address:	8149 east theresa drive, Scottsdale,				

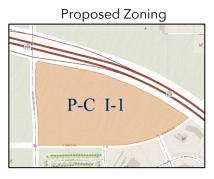
85255

Dear Neighbor:

The purpose of this letter is to invite you to attend a neighborhood open house meeting for a proposed new corporate campus expansion in the Greater Airpark area. The approximately 73.6 acre site is currently zoned Planned Community (P-C) and is located south of the Loop 101 on the east side of Hayden Road.

Our proposal is consistent with the City's General Plan and the Greater Airpark Area Plan, and includes a request to rezone from Planned Community (P-C) to Planned Community Light Industrial District (P-C I-1). The graphic below demonstrates the zoning district before and after the requested rezoning:

Existing Zoning
P-C



Additionally, we are requesting amended development standards and a development plan review. Given the ongoing COVID-19 pandemic and in compliance with current CDC and Arizona Department of Health recommendations, we are talking with neighbors over the phone and have scheduled a virtual neighborhood open house meeting to discuss the case with anyone who may have questions regarding this proposal:

Date: Tuesday, October 13, 2020

Time: 5:30 p.m.

Call In/Log In: https://global.gotomeeting.com/join/820507045

Dial In: +1 (872) 240-3212 Access Code: 820-507-045

If you would like to discuss this project in greater detail prior to or in place of the neighborhood open house meeting, I can be reached at (480) 921-2800 or via e-mail at charles@huellmantel.com. The City of Scottsdale planner assigned to the case is Greg Bloemberg, who can be reached at (480) 312-4306 or through email at gbloemberg@scottsdaleaz.gov. Our case numbers are 716-PA-2020/13-ZN-2020/28-DR-2020.

Again, please do not hesitate to contact me to discuss this proposal further. I am happy to answer any questions you may have.

Thank you.



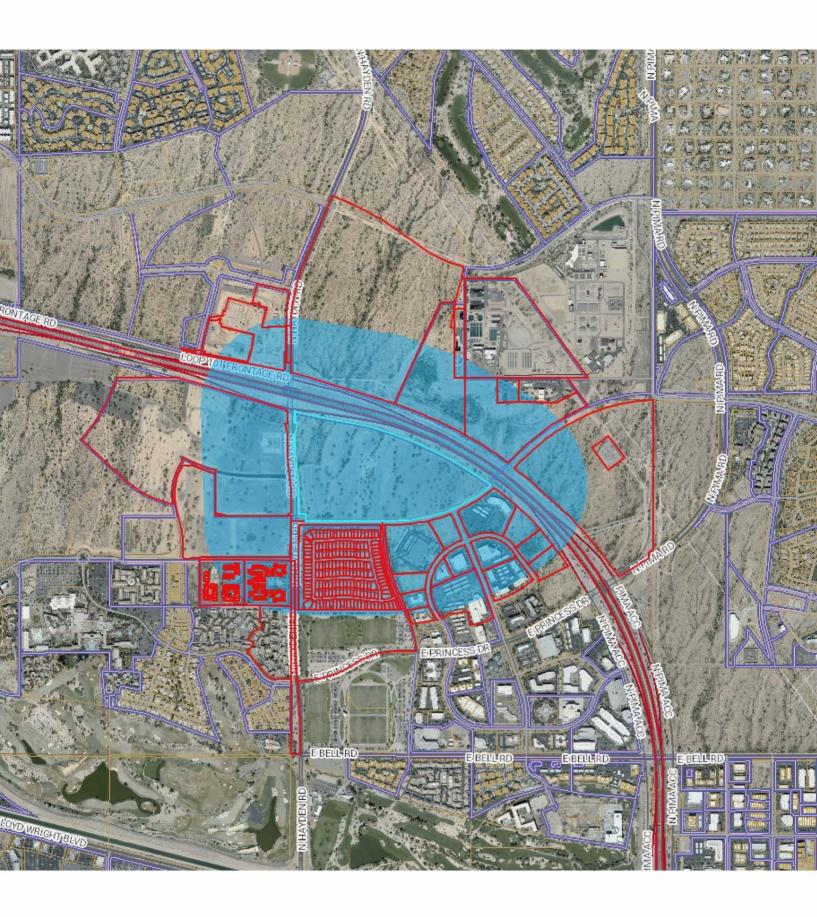


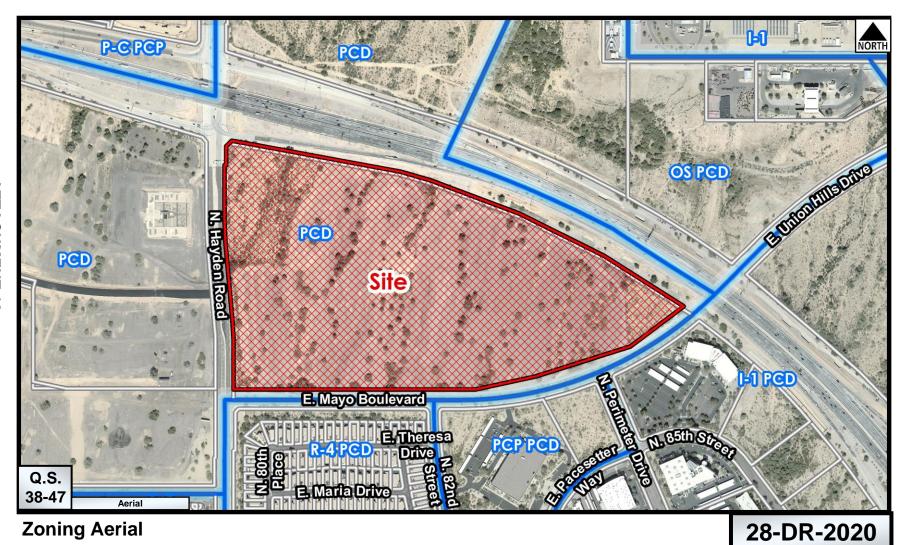
Affidavit of Posting

Required: Signed, Notarized originals. Recommended: E-mail copy to your project coordinator.					
Project Under Considera	tion Sign (White)	Public Hearing Notice Sign (Red)			
Case Number:	716-PA-20				
Project Name:					
Location: Southeast con	ner of Hayden Road and	Loop 101, Scottsdale, Arizona 85255			
Site Posting Date:	Septemb	per 18th, 2020			
Applicant Name:	Firelimant	ol C. A. Cilietes			
Sign Company Name:	III II III III III III III				
Phone Number:	480-	-585-3031			
I confirm that the site has been	n posted as indicated by the Pro	pject Manager for the case as listed above.			
Muulu HuA	Q -	-18-2020			
Applicant Signature	Date				
Return completed original notarized affidavit AND pictures to the Current Planning Office no later than 14 days after your application submittal.					
Acknowledged before me this the 18+ day of Suptember 2020 MARYBETH CONRAD MARYBETH CONRAD MARYBETH CONRAD					
MARYBETH CO Notary Public, State Maricopa Co My Commission October 25	e of Arizona NOTA	ary Public My commission expires: 10.25.20			

City of Scottsdale -- Current Planning Division

7447 E Indian School Road, Suite 105, Scottsdale, AZ 85251 • Phone: 480-312-7000 • Fax: 480-312-7088





City Notifications – Mailing List Selection Map Axon

