

Drainage Reports



TECHNICAL MEMORANDUM

To: City of Scottsdale

From: HILGARTWILSON

Date: March 13th, 2017

RE: Great Hearts Academies – Scottsdale Preparatory Field Preliminary Drainage Analysis

Introduction and Background

This technical memorandum has been prepared in support of the Great Hearts Academies (GHA) proposed athletic field (the Project) located southwest of Trailside View and 91st Street, east of Pima Road and the 101 Highway, in the City of Scottsdale (the City). Refer to Figure 1 (Vicinity Map). Specifically, this memorandum discusses the regulatory framework in which the Project will be designed in accordance with as well as preliminary drainage considerations.

Future drainage reports will be prepared in accordance with the most current version of the City of Scottsdale (COS) Design Standards & Policies Manual (DSPM) and the Flood Control District of Maricopa County's (FCDMC) current versions of the Drainage Policies and Standards (DPSM), Drainage Design Manuals (DDM) for Maricopa County, - Hydrology and - Hydraulics.

Hydrologic Flow Determination

In July 2013, T.Y. Lin prepared the *Pinnacle Peak South Area Drainage Master Study Draft* (ADMS) (T.Y. Lin 2013) on behalf of the FCDMC that details the hydrologic and hydraulic conditions of a 45 square mile drainage area extending from Frank Lloyd Wright Boulevard to Dynamite Boulevard and from Scottsdale Road into the McDowell Mountains. The primary goal of the study was to characterize regional flows using the most up to date hydrologic study of the watershed referencing the most current land uses, rainfall data, detailed topography, and analysis. The hydrologic and hydraulic analysis for the study area was completed using FLO-2D, a volume conserving, two-dimensional flood routing modeling program best suited for simulating shallow, distributary flows within a watershed. The ADMS reported a worst case scenario flow of 488 cfs entering the northwest corner of the Project via box culverts beneath, as well as overtopping, Trailside View from the north. The ADMS also reported smaller flows for the 100-year, 6-hour and 24-hour events of 217cfs and 257cfs respectively. FLO-2D results from the ADMS are included as Attachment 1.

Site Location Relative to Known FEMA Flood Hazard Zones

The property is located within the Federal Emergency Management Agency's (FEMA) Special Flood Hazard Area (SFHA) Zone AO as delineated on the FEMA Flood Insurance Rate Maps (FIRMs) panel number 04013C1320L, revised October 16, 2013, which are presented on Figure 2 (FEMA Flood Map). The SFHA Zone associated with this Project is defined below.

Zone AO:

The flood insurance rate zone that corresponds to areas subject to inundation by 1-percent annual chance (100-year storm event) shallow flooding (usually sheet flow on sloping terrain) where average depths are between one and three feet. Average flood depths derived from detailed hydraulic analyses are shown in this zone.

As the entire Project is located in a FEMA SFHA AO Zone, lowest floor elevations of nonresidential structures shall be elevated to conform to Chapter 37, Article I. Floodplain Management - Special Flood Hazard Areas, Section 37-22 of the Scottsdale Revised Ordinance Code.

Hydraulic Analysis

The 100-year water surface extents of the watercourse through the site were determined in order to identify the anticipated flooding impacts to the proposed field. The preliminary hydraulic analyses for the Project was performed using Hydraflow with parameters referenced from obtained topographic data for the Project. The top widths specified in the Hydraflow results were used to delineate the washes approximate water surface extents. The supporting hydraulic calculations are included as Attachment 2 and the estimated watersurface extents shown on Figure 3 (Drainage Summary Exhibit). It can be seen that based on the current field and parking lot layout, the worst case scenario flows crossing Trailside View do not impact the Project.

Onsite Design Requirements

The proposed Project will comply with the City's required drainage standards as well as Maricopa County Planning and Development Design guidelines and regulations. In accordance with the approved regional drainage report entitled DC Ranch Planning Unit I Part 4 Drainage Plan Study and stormwater storage waiver for the site, onsite stormwater storage is not anticipated to be required.

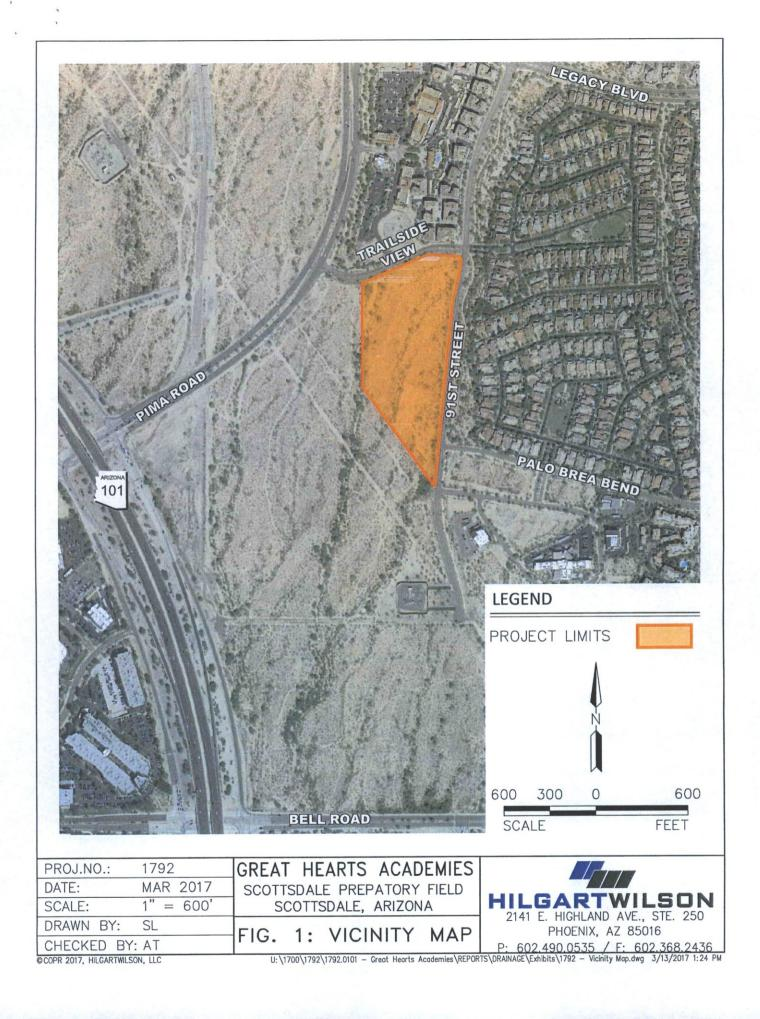
References

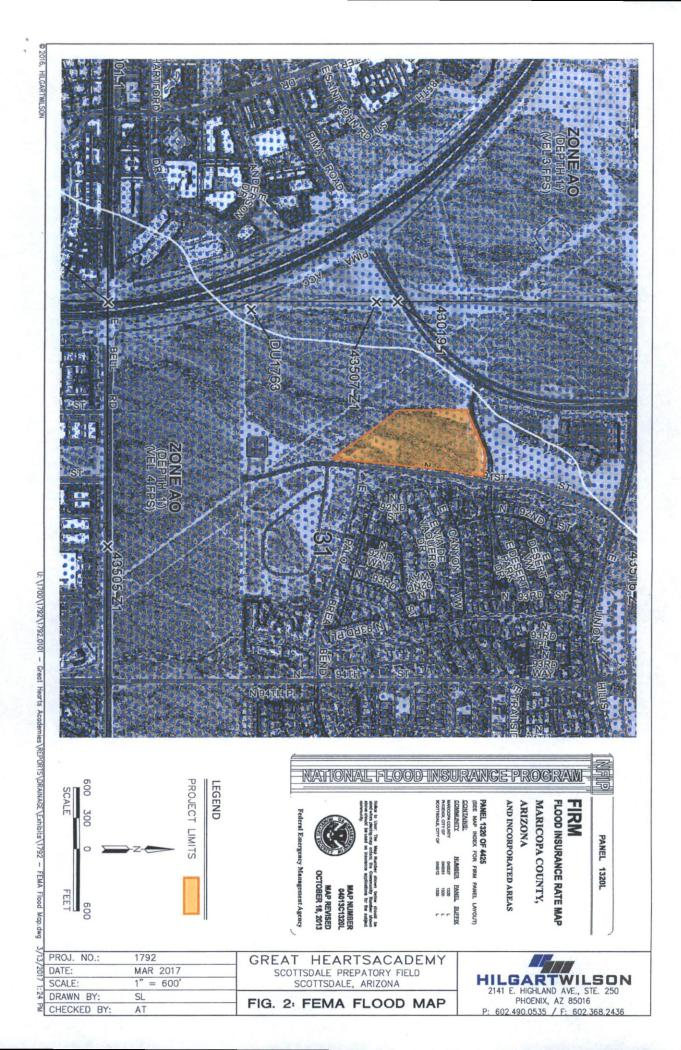
T.Y. Lin, 2013. Pinnacle Peak South Area Drainage Master Study (Draft). Phoenix, Arizona. July 2013.

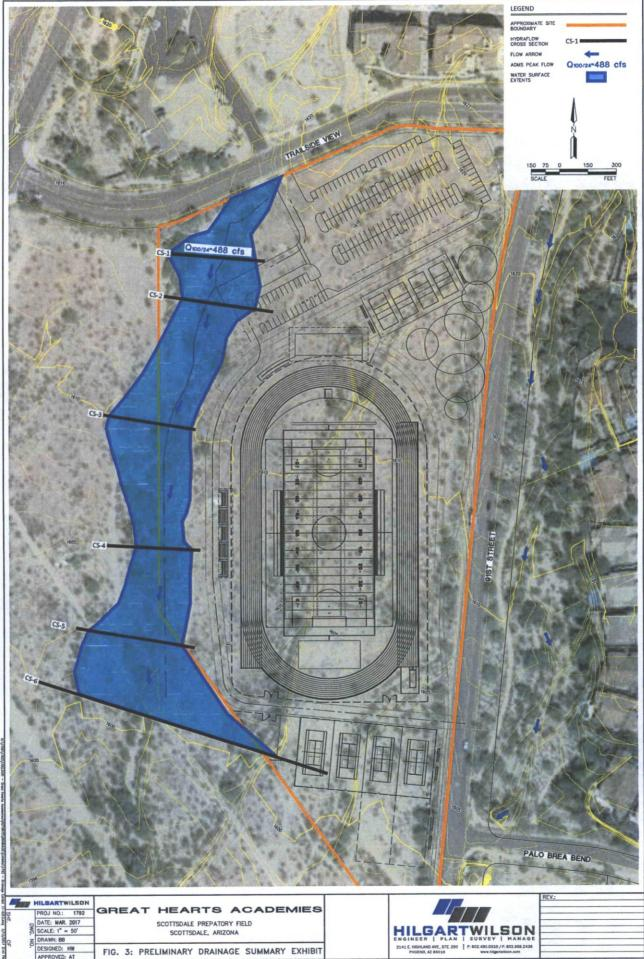
Attachments

Figure 1: Vicinity Map Figure 2: FEMA Flood Map Figure 3: Drainage Summary Exhibit Attachment 1: Pinnacle Peak South ADMS FLO-2D Results Attachment 2: Hydraflow Calculations

> HILGARTWILSON, LLC 2141 E Highland Avenue, Suite 250 Phoenix, Arizona 85016-4736 Phone: 602-490-0535









ATTACHMENT 1 PINNACLE PEAK SOUTH ADMS FLO-2D RESULTS

Flo2D Viewer

Model: 2D_PinnaclePeakSouth/100YR6HR_P

725649 1621.34 ft	725650	725651	725652	725653	725654	725655	725656	725657	725658	725659	725660	725661
1621.34 ft					120001	123035	123030	123037				125005
	1622.78 ft	1623.5 ft	1624.56 ft	1625.12 ft	1625.24 ft	1624.9 ft	1622.23 ft	1621.98 ft	4 cfs	9 cfs	13 cfs	15 cfs
726308	726309	726310	726311	726312	726313	726314	726315	726316	726317	726318	726319	726320
1622.39 ft	1622.74 ft	1623.51 ft	1624.85 ft	1625.07 ft	1625.22 ft	1624.23 ft	1621.9 ft	1621.09 ft	1 cfs	21.cfs	17 ds	13 cfs
726968	726969	726970	726971	726972	726973	726974	726975	726976	726977	726978	726979	726980
1622.26 ft	1622.56 ft	1622.93 ft	1624.5 ft	1624.94 ft	1624.81 ft	1623.31 ft	1620.62 ft	1619.34 ft	16 cfs	20 cfs	1620.22 ft 1	621.18 f
727628	727629	727630	727631	727632	727633	727634	727635	727636	727637	727638	727639	727640
1620.26 ft	1622.02 ft	1621.93 ft	1622.77 ft	1623.32 ft	1622.06 ft	1621.32 ft	1619.25 ft	4 cfs	25 cfs	3 cfs	1620.36 ft 1	621.01 f
728289	728290	728291	728292	728293	728294	728295	728296	728297	728298	728299	728300	728301
74 cfs	1618.59 ft	1620.12 ft	1620 ft	1619.62 ft	1619.6 ft	1618.69 ft	1617.58 ft	17 cfs	16 cfs	1618.56 ft	1619.86 ft 1	620.48 f
728950	728951	728952	728953	728954	728955	728956	728957	728958	728959	728960	728961	728962
77 cfs	84 cfs	2 cfs	1616.08 ft	1617.74 ft	1617.53 ft	1617.37 ft	1 cfs	21.cfs	12 cfs	1618.4 ft	1619.42 ft 1	620.03 f
729612	729613	729614	729615	729616	729617	729618	729619	729620	729621	729622	729623	729624
1616.25 ft	65 cfs	123 cfs	56 cfs	1616.48 ft	1616.77 ft	1616.75 ft	9 cfs	23 cfs	1617.2 ft	1618.4 ft	1619.12 ft	1619.8 f
730274	E 7 Parisid	730276	730277	730278	730279	730280	730281	730282	730283	730284	730285	730286
1614.99 ft	1614.86 ft	104 cfs	105 cfs	1614.42 ft	1616.42 ft	1616.23 ft	23 cfs	10 cfs	1617.1 ft	1617.98 ft	1618.68 ft 1	619.31 f
730937	730938	730939	730940	730941	730942	730943	730944	730945	730946	730947	730948	730949
1 cfs	1614.85 ft	18 cfs	153 cfs	16 cfs	1615.97 ft	1615.75 ft	28 cfs	2 cfs	1616.87 ft	1617.39 ft	1618.06 ft 1	618.64 f
731600	731601	731602	731603	731604	731605	731506	731607	731608	731609	731610	731611	731612
1613.91 ft	1614.23 ft	5 cfs	126 cfs	55 cfs	1615.46 ft	7 cfs	23 dfs	1615.79 ft	1616.46 ft	1616.75 ft	1617.02 ft 1	617.64 f
732264	732265	732266	732267	732268	732269	732270	732271	732272	732273	732274	732275	732276
1613.66 ft	1613.98 ft	6 cfs	88 cfs	62 cfs	1614.78 ft	20 cfs	14 cfs	1615.46 ft	1615.65 ft	1615.93 ft	1616.42 ft 1	.616.94 f
732928	732929	732930	732931	732932	732933	732934	732935	732936	732937	732938	732939	732940
1613.34 ft	1613.71 ft	1613.47 ft	117 cfs	10 cfs	4 cfs	24 cfs	1614.41 ft	1614.84 ft	1614.96 ft	1615.72 ft	1615.92 ft 1	616.33 f
733593	733594	733595	733596	733597	733598	733599	733600	733601	733602	733603	733604	733605
1613.05 ft	1613.33 ft	1 cfs	115 cfs	12 cfs	8 cfs	18 cfs	1614.23 ft	1 cfs	1614.71 ft	1615.54 ft	1615.5 ft 1	.615.71 f
734258	734259	734260	734261	734262	734253	734264	734265	734266	734267	734268	734269	734270
1612.71 ft	1612.82 ft	5 cfs	114 đs	12 cfs	16 cfs	10 cfs	1613.73 ft	1 cfs	1614.66 ft	1615.47 ft	1615.14 ft 1	.614.94 f
734924	734925	734926	734927	734928	734929	734930	734931	734932	734933	734934	734935	73493
1612.12 ft	1612.21 ft	9 cfs	110 cfs	13 cfs	17 cfs	2 cfs	1613.11 ft	1 cfs	1614.57 ft	1615.12 ft	1614.93 ft	1 cfs
1 1 1 1 1 1	726968 A222.26 ft 727628 A202.26 ft 728289 74 cfs 728950 77 cfs 729612 A1 cfs 730274 A1 cfs 730937 1 cfs 731600 A13.91 ft 732264 A13.66 ft 732928 A13.593	726968 726969 1622.26 ft 1622.56 ft 727628 727629 1622.02 ft 1622.02 ft 1622.02 ft 1622.02 ft 1728289 728920 728289 728920 728950 728951 7265 84 cfs 729612 729613 1616.25 ft 65 cfs 730937 730938 1614.85 ft 1614.85 ft 730937 730938 1cfs 1614.23 ft 731600 731601 1613.91 ft 1613.23 ft 732264 732265 1613.66 ft 1613.71 ft 733593 733594 1613.33 ft 1613.33 ft 734258 734259 1612.71 ft 1612.82 ft 734924 734925	7269687269997269701622.26 h1622.56 h1622.93 h162.26 h1622.02 h1621.93 h1620.26 h1622.02 h1621.93 h1620.26 h1622.02 h1621.93 h1728289728290728921174 h1618.59 h1620.12 h174 h1728951128951174 h172813129613174 h1729613129613174 h1614.61 h104 ch170971614.85 h13070171 h1614.23 h131602173097173160117316021731600731601173160217316011614.23 h5 ch1732541613.98 h6 ch1732937329297329301613.31 h1613.31 h1613.47 h173593734250173426017342541513.33 h1 ch17342557342577342601734254734257734260	ZessesZesse	7269687269707269717269721622.26 h1622.56 h1622.93 h1624.5 h1624.94 h1622.26 h1622.02 h1621.93 h1624.5 h1624.32 h1726287276297276307276311727631172832728289728.92 h1620.12 h1620.7 h1619.62 h728950728.95 h1620.12 h1620 h1619.62 h728950728.95 h1620.12 h1620.1 h1619.61 h728950728.95 h1620.12 h1620.1 h1619.61 h728950728.95 h1620.12 h1620.1 h1619.61 h728950728.95 h1620.1 h1620.1 h1619.61 h729612728.95 h1620.1 h1620.1 h1619.61 h729613728.95 h129.61 h1619.61 h1619.61 h729614616.5 h12.6 h1614.2 h1614.2 h72961565 ch104 ch105 ch1614.2 h70977730930730930730940730941106141614.61 h1616.5 h166.5 h7316017316017316027316037316047316011614.21 h5 ch125 ch55 ch732264732.92 h732.93 h732.94 h732.93 h732930732.94 h1613.71 h151.47 h137.61 h73294732.94 h732.95 h732.95 h732.95 h73295732.94 h732.95 h732.95 h73.95 h73296732.95 h734.95 h13.6	726968726969726970726971726972726972726973162226 h162256 h162293 h66245 h662494 h66246 h72628727620727630727631727632727631162026 h162027 h162193 h662277 h66333 h62206 h72828072829072829172829272893 h72895 h72895 h7285172895172895 h1620 h1610 h1610 h72895 h7285272895172895 h72895 h72895 h72895 h72895 h7285172895 h72895 h72895 h72895 h72895 h72895 h7285272895 h72895 h72895 h72895 h72895 h72895 h7285472895 h72895 h72895 h72895 h72895 h72895 h7285472895 h72895 h72895 h72895 h72895 h72895 h7295172961 h72961 h73027 h73027 h73027 h73027 h7397 h7393 h73027 h73027 h73027 h73027 h73027 h7309 h73160 h7316 h7316 h7316 h73160 h73160 h7316 h7316 h7316 h7316 h7316 h73160 h7316 h7316 h7316 h7316 h7316 h7316 h73160 h7316 h7316 h7316 h7316 h	7269687269797269707269717269717269737269737269741622.26 ft1622.56 ft1622.93 ft1634.5 ft1624.94 ft1624.51 ft1623.31 ft7276207276207276307276307276307276307276307276307276301620.26 ft1622.07 ft1623.32 ft1622.67 ft1623.32 ft1622.67 ft1623.32 ft1622.67 ft728280728290728291728292728293728293728294728295728517285172851162.67 ft1615.67 ft1616.77 ft1616.77 ft728127291372961572961573027729615730277296157291472913729514729515730277202773027730277292472972551730275730276730276730276730276730747399307399307309407304173042730437304073160173160273160373160473160773160773050731601731602731603731604731607731607731600731601731602732267322673226732267322473250732507322673226732377326873257732507325073250732507325073250732507325073250732507325073256732577325873256732567325073256	726968726970726971726972726973726974726974726974622.26 h1622.56 h1622.51 h1624.51 h1624.61 h1624.31 h1620.61 h7276287276297276307276317276327276337276347276357276287276297276307276311623.51 h1623.51 h1620.61 h1621.51 h727628728290728290728391728292728293728294728295728295726307289517289517289527289511619.62 h1619.62 h1619.62 h1619.63 h1617.57 h1618.67 h1617.57 h7266187286137295147296157296167286177296187296197296197296197266147296137295147296157296161216.67 h1616.67 h1616.77 h<	Trans TableTabl	Tander Tander Laber <br< td=""><td>72006 72607 72600 72600 72763 72697 72693 72697 72693 72697 72693 72697 72693 72697 <th< td=""><td>72998 72997 <th< td=""></th<></td></th<></td></br<>	72006 72607 72600 72600 72763 72697 72693 72697 72693 72697 72693 72697 72693 72697 <th< td=""><td>72998 72997 <th< td=""></th<></td></th<>	72998 72997 <th< td=""></th<>

1:774

0


DISCLAIMER: The Flood Control District of Maricopa County (FCD) has made every reasonable effort to obtain and maintain this data as accurately as possible. The FCD assumes no responsibility arising from the use of this information. The data and maps are provided without warranty of any kind, either expressed or implied. The FCD does not guarantee the accuracy, completeness, timeliness or correct sequencing of the data and information requested and hereby expressly disclaims any responsibility for the truth, lack of truth, validity, invalidity, accuracy, inaccuracy, errors or omissions or for the use or results obtained from the use of any said data and information. You, the viewer or user, agree to indemnify the FCD, its officers, and employees from any liability that may arise from any such data or information in its actual or altered form. Any download for commercial intent or resale of this information is prohibited except in accordance with a sublicensing agreement, and will be enforced in accordance with approved FCD policy and Arizona State Statutes 39-121-03. It is ultimately the viewer/users responsibility to verify accuracy prior to acceptance.

^{0.005 0.01 0.02} mi

Flo2D Viewer

Model: 2D_PinnaclePeakSouth/100YR24HR_P

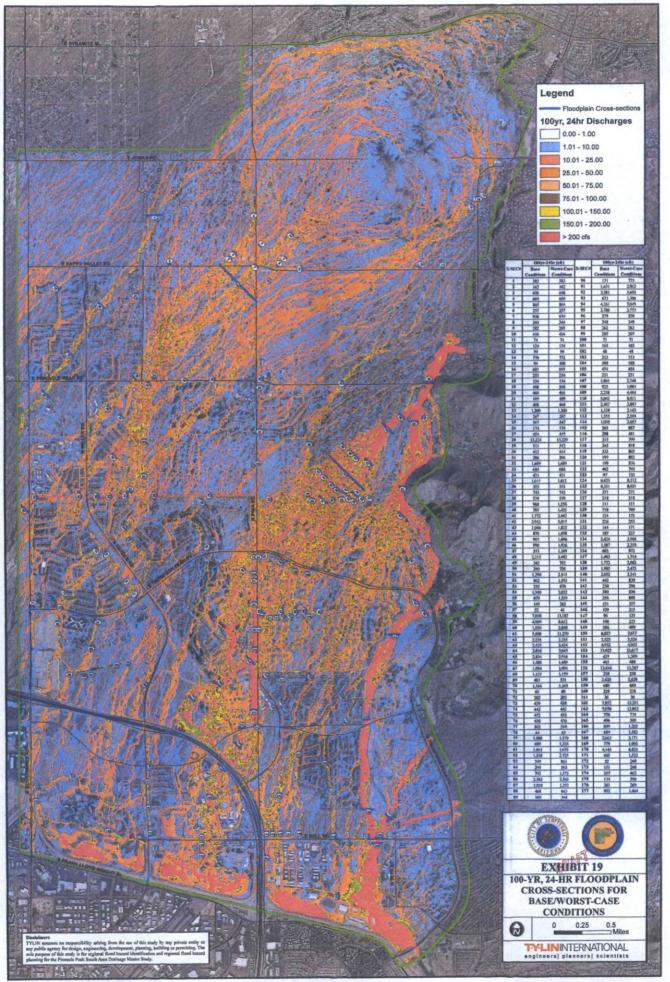
-			-		-								_		-	-	-	Contraction of the local division of the loc		-	-	-				
			0.23						-				-												30.34	
725643	725644	725645	725646	725647	725648	725649	725650	725651	725652	725653	725654	725655	725656	725657	725658	725859	7256.60	725661	725662	725663	725664	725665	725666	725667	725668	725669
2 cfs	2 cfs	2 cfs	3 ds	66 cfs	103 ch	1621.34 ft	1622.77 ft	1623.5 ft	1624.56 ft	1625.12 ft	1625.23 ft	1624.89 ft	1622.23 R	1621.98 ft	4 ds	11 ch	15 c/s	17 ch	24 cfs	25 ch	14 ds	10 cfs	25 ds	36 cfs	47 cfs	22 c/s
726302	726303	726304	726305	726306	726307	726308	726309	726310	726311	726312	726313	726314	726315	726316	726317	726318	726319	726320	726321	726322	726323	726324	726325	726325	726327	726328
2 cfs	2 cfs	2 cfs	3 cfs	134 cfs	23 cfs	1622.39 ft	1622.73 ft	1623.51 ft	1624.65 ft	1625.07 ft	1625.22 ft	1624.23 ft	1621.89 ft	1621.08 ft	4 cts	34 cts	19 cfs	15 cts	6 cfs	2 cfs	5 cfs	10 cfs	26 cfs	49 cfs	48 cfs	27 cfs
726962	726963	726964	726965	726966	726967	726968	726969	726970	726971	726972	726973	726974	726975	726976	726977	726978	726979	726980	726981	726982	726983	726984	726985	726986	726987	726988
2 cfs	1 cfs	1 cfs	1619.07 ft	135 cfs	21 cfs	1622.26 ft	1622.55 ft	1622.93 ft	16245 ft	1624.94 ft	1624.8 ft	1623.31 ft	1620.62 ft	1619.37 ft	20 cfs	23 cm	1 efs	1621.18 ft	1621.67 ft	1621.8 ft	6 cfs	10 cfs	29 cfs	59 cfs	52 cfs	22 cfs
727622	727623	727624	727625	727626	727627	727628	727629	727630	727631	727632	727633	727634	727635	727636	727637	727638	727639	727640	727641	727642	727643	727644	727645	727646	727647	727648
1616.12 ft	1617.08 ft	1 cfs	1618.79 ft	63 cfs	112 cfs	1620.26 ft	1622.02 ft	1621.92 ft	1622.77 ft	1623.32 ft	1622.06 ft	1621.32 ft	1619.24 ft	6 cfs	30 cfs	4 cfs	1620.36.ft	1621.01 ft	1621.22 ft	1620.91 ft	6 cfs	16 cfs	35 cfs	62 cfs	47 cfs	12 cfs
728283	728284	728285	728286	728287	728288	728289	728290	728291	728292	728293	728294	728295	728296	728297	728298	728299	728300	728301	728302	728303	728304	728305	728305	728307	728308	728309
1615.58 ft	1 cfs	2 cfs	4 cfs	1618.52 ft	97 cfs	86 cfs	1618.59 ft	1620.12 ft	1620 ft	1619,62 ft	1619.59 ft	1618,69 ft	1617.59 ft	22.cfs	20 cfs	1618.58 ft	1619,86 ft	1620.48 ft	1620.56 ft	1620,13 ft	9 cfs	24 cfs	45 cfs	56 cfs	36 cts	9 cfs
728944	728945	728946	728947	728948	728949	728950	728951	728952	728953	728954	728955	728956	726957	728958	728959	728960	728961	728962	728963	728964	728905	728966	728967	728968	728969	728970
1615.06 ft	2 cfs	2 cfs	1 cfs	1617.17 ft	1617.54 ft	90 cfs	98 cfs	405	1616.08 ft	1617.74 ft	1617.52 ft	1617.37 ft	1 ds	27 cfs	14 cfs	1618.4 ft	1619,41 ft	1620.03 ft	1620.03 ft	2 cfs	17 cfs	34 cfs	43 cfs	50 cfs	27 cfs	11 cfs
729606	729607	729608	729609	729610	729611	729612	729613	729614	729615	729616	729617	729618	729619	729620	729621	729622	729623	729624	729625	729626	729627	729628	729629	729630	729631	729632
1 cfs	3 cfs	1 cfs	1615.66 ft	1 cfs	8 cfs	1616.25 ft	77 cts	139 cfs	51 cfs	1616.48 ft-	1616.77 R	1616.75 ft	13 cm	27 cfs	1617.2 ft	1618.4 ft	1619.11 ft	1619.8 ft	1619.77 ft	4 cfs	23 ets	36 cfs	41 cfs	47 cfs	20 cm	11 ch
730268	730269	730270	730271	730272	730273	730274	730275	730276	730277	730278	730279	730280	730281	730282	730283	730284	730285	730286	7302.87	730288	730289	730290	730291	730292	730293	730294
1614.21 ft	3 cfs	1614.77 ft	1615.05 ft	3 cfs	6 cfs	1614.99 ft	1614.87 ft	119 cfs	129 cm	1614.42 ft	1616.42 ft	1616.26 ft	29 cfs	12 ch	1617.1 ft	1617.97 ft	1618.68 ft	1619.31 ft	1619.32 ft	5 cfs	23 (5	41 cfs	45 cfs	45 cfs	17 cfs	14 cfs
						Contraction of the last		alter chanks	A PROPERTY OF			lane sector														
730931	730932	730933	730934	730935	730936	730937	730938	730939	730940	730541	730942	730943	730944	730945	730946	730947	730948	730949	730950	730951	730952	730953	730954	730955	730956	730957
2 cfs	3 cfs	1614.39 ft	1614.37 ft	3 cts	5 cfs	1 cfs	1614.85 ft	23 ds	177 ch	18 ds	1615.97 ft	2 cfs	33 cfs	4 cfs	1616.86 ft	1617.38 ft	1618.05 ft	1618.64 ft	1618.83 ft	2 cfs	24 cfs	40 cfs	52 cfs	44 cfs	21 cfs	16 cfs
731594	731595	731596	731597	731598	731599	731600	731601	731602	731603	731604	731605	731606	731607	731608	731609	731610	731611	731612	731613	731614	731615	731616	731617	731618	731619	731620
4 cfs	1613.32 ft	1613.71 ft	1613.68 ft	4 cts	5 cfs	1613.91 ft	161423 ft	8 cts	143 ds	69 cfs	1615.47 ft	9 cf5	28 cfs	1615.8 ft	1616.45 ft	1616.74 ft	1617.02 ft	1617.63 ft	1618.12 ft	1 cfs	17 cfs	37 ds	73 cfs	39 cfs	21 cfs	21 cfs
732258	732259	732260	732261	732262	732263	732264	732265	732266	732267	732268	732269	732270	732271	732272	732273	732274	732275	732276	732277	732278	732279	732280	732281	732282	732283	732284
2 cfs	1612.83 ft	1612.9 ft	2 cfs	5 cfs	4 cfs	1613.66 ft	1613.98 ft	8 cfs	97 cfs	80 cfs	1614.79 ft	25 cfs	17 cfs	1615.46 ft	1615.65 ft	1615.92 ft	1616.41 ft	1616.94 ft	1617.51 ft	1617.78 ft	13 cfs	39 cfs	72 cfs	43 ds	26 cfs	26 cfs
732922	732923	732924	732925	732926	732927	732928	732929	732930	732931	732932	732933	732934	732935	732936	732937	732938	732939	732940	732941	732942	732943	732944	732945	732946	732947	731948
2 05	1612.11 ft	1 ds	2 cfs	5 dts	1 cfs	1613.34 ft	1613.71 ft	1613.48 ft	136 ds	14 cfs	6 cfs	28 cfs	3 cfs	1614.83 ft	1614.95 ft	1615.72 ft	1615.92 ft	1616.32 ft	1616.81 ft	1617.04 ft	12 cfs	58 cfs	55 cfs	44 cfs	35 cfs	20 cfs
733587	733588	733589	733590	733591	733592	733593	733594	733595	733596	733597	733598	733599	733600	733601	733602	733603	733604	733605	733606	733607	733608	733609	733610	733611	733612	733613
1 cfs	1611.78 ft	3 cfs	6 cfs	2 cfs	1612.64 ft	1613.06 ft	1613.33 ft	3 ds	132 ds	16 cfs	12 ch	22 cfs	1614.24 R	1614.31 ft	1614.7 ft	1615.54 ft	1615.49 ft	1615.71 ft	1615.94 ft	1616.05 ft	20 cfs	62 cfs	52 cfs	59 cfs	32 cfs	11 ds
734252	734253	734254	734255	734256	734257	734258	734259	734260	734261	734262	734263	734264	734265	734266	734267	734268	734269	734270	734271	734272	734273	734274	734275	734276	734277	734270
1611.17 ft	1611.15 ft	6 cfs	3 cfs	1611.97 ft	1612.45 R	1612.72 R	1612.83 ft	8 d's	128 cfs	16 cfs	20 cfs	13 cfs	1613.73 R	1 cħ	1614.65 R	1615.47 ft	1615.13 ft	1614.94 ft	1615.01 ft	2 cfs	44 cfs	46 cfs	80 cfs	40 cfs	10 cfs	8 cfs
734918	734919	734920	734921	734922	734923	734924	734925	734926	734927	734928	734929	734930	734931	734932	734933	734934	734935	734936	734937	734938	734939	734940	734941	734942	734943	73494
1610.67 ft	4cb	6 cfs	1 cB	1611.93 ft	1612.08 ft	1612.13 ft	1612.22 ft	13 cfs	124 ch	17 cfs	21 cB	4 cfs	1613.11 ft	1 cfs	1614.57 ft	1615.12 ft	1614.93 ft	1614.37 ft	4 cfs	9 cfs	SS cfs	68 cfs	66 cfs	21 cfs	10 cfs	5 cts
	NUMBER OF	2.80.00					States States		40								1		CONC. SHARE				1 122	Cale Incode	Conceptor Sector	



DISCLAIMER: The Flood Control District of Maricopa County (FCD) has made every reasonable effort to obtain and maintain this data as accurately as possible. The FCD assumes no responsibility arising from the use of this information. The data and maps are provided without warranty of any kind, either expressed or implied. The FCD does not guarantee the accuracy, completeness, timeliness or correct sequencing of the data and information requested and hereby expressly disclaims any responsibility for the truth, lack of truth, validity, invalidity, accuracy, inaccuracy, errors or omissions or for the use or results obtained from the use of any said data and information. You, the viewer or user, agree to indemnify the FCD, its officers, and employees from any liability that may arise from any such data or information in its actual or altered form. Any download for commercial intent or resale of this information is prohibited except in accordance with approved FCD policy and Arizona State Statutes 39-121-03. It is ultimately the viewer/users responsibility to verify accuracy prior to acceptance.

2801 W. Durango Street, Phoenix, AZ 85009

PINNACLE PEAK SOUTH ADMS





•

4

ATTACHMENT 2 HYDRAFLOW CALCULATIONS

Hydraflow Express Extension for Autodesk® AutoCAD® Civil 3D® by Autodesk, Inc.

Monday, Mar 13 2017

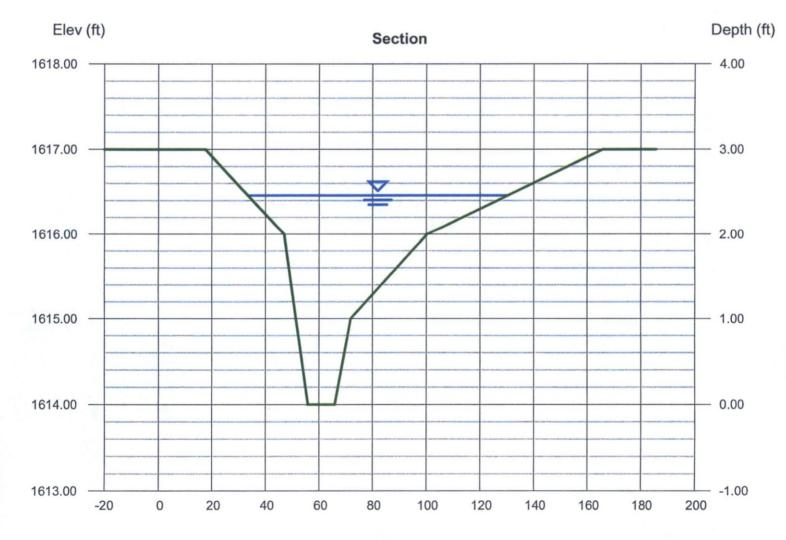
CS-1

٠

.

User-defined		Highlighted	
Invert Elev (ft)	= 1614.00	Depth (ft)	= 2.46
Slope (%)	= 1.75	Q (cfs)	= 488.00
N-Value	= 0.032	Area (sqft)	= 86.59
		Velocity (ft/s)	= 5.64
Calculations		Wetted Perim (ft)	= 97.24
Compute by:	Known Q	Crit Depth, Yc (ft)	= 2.51
Known Q (cfs)	= 488.00	Top Width (ft)	= 96.90
		EGL (ft)	= 2.95

(Sta, El, n)-(Sta, El, n)... (0.00, 1617.00)-(17.60, 1617.00, 0.032)-(47.00, 1616.00, 0.032)-(51.40, 1615.00, 0.032)-(55.90, 1614.00, 0.032)-(65.90, 1614.00, 0.032)-(71.80, 1615.00, 0.032) -(100.30, 1616.00, 0.032)-(165.70, 1617.00, 0.032)



Sta (ft)

Hydraflow Express Extension for Autodesk® AutoCAD® Civil 3D® by Autodesk, Inc.

Monday, Mar 13 2017

CS-2

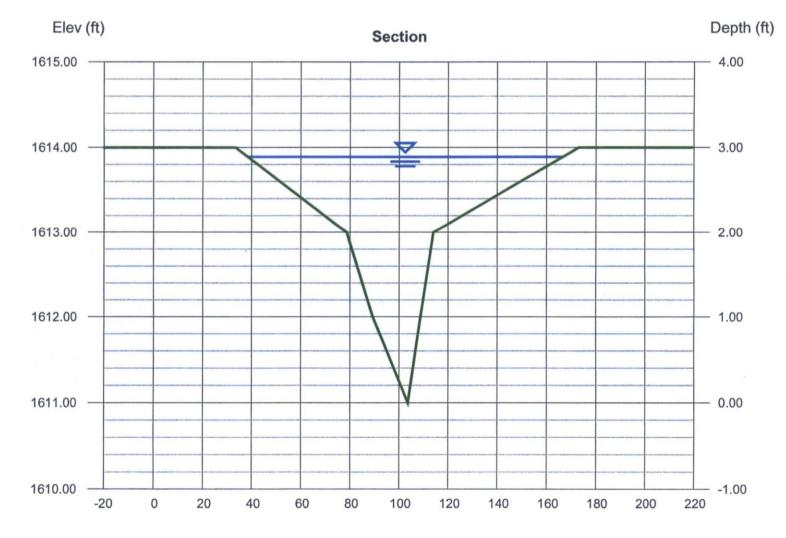
.

• .

•

User-defined		Highlighted	
Invert Elev (ft)	= 1611.00	Depth (ft)	= 2.89
Slope (%)	= 1.13	Q (cfs)	= 488.00
N-Value	= 0.032	Area (sqft)	= 109.68
		Velocity (ft/s)	= 4.45
Calculations		Wetted Perim (ft)	= 128.42
Compute by:	Known Q	Crit Depth, Yc (ft)	= 2.77
Known Q (cfs)	= 488.00	Top Width (ft)	= 128.13
		EGL (ft)	= 3.20

(Sta, El, n)-(Sta, El, n)... (0.00, 1614.00)-(33.40, 1614.00, 0.032)-(78.70, 1613.00, 0.032)-(89.40, 1612.00, 0.032)-(103.60, 1611.00, 0.032)-(108.70, 1612.00, 0.032)-(114.00, 1613.00, 0.032)-(173.00, 1614.00, 0.032)-(199.30, 1614.00, 0.032)



Hydraflow Express Extension for Autodesk® AutoCAD® Civil 3D® by Autodesk, Inc.

Monday, Mar 13 2017

CS-3

.

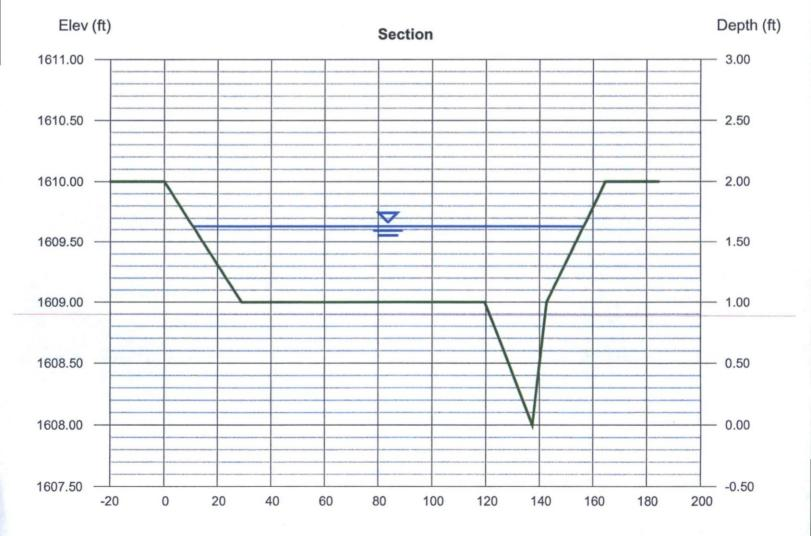
.

.

.

User-defined		Highlighted	
Invert Elev (ft)	= 1608.00	Depth (ft)	= 1.63
Slope (%)	= 2.33	Q (cfs)	= 488.00
N-Value	= 0.032	Area (sqft)	= 93.31
		Velocity (ft/s)	= 5.23
Calculations		Wetted Perim (ft)	= 145.94
Compute by:	Known Q	Crit Depth, Yc (ft)	= 1.70
Known Q (cfs)	= 488.00	Top Width (ft)	= 145.79
		EGL (ft)	= 2.06

(Sta, El, n)-(Sta, El, n)... (0.00, 1610.00)-(29.10, 1609.00, 0.032)-(119.50, 1609.00, 0.032)-(137.40, 1608.00, 0.032)-(142.70, 1609.00, 0.032)-(164.70, 1610.00, 0.032)



Hydraflow Express Extension for Autodesk® AutoCAD® Civil 3D® by Autodesk, Inc.

Monday, Mar 13 2017

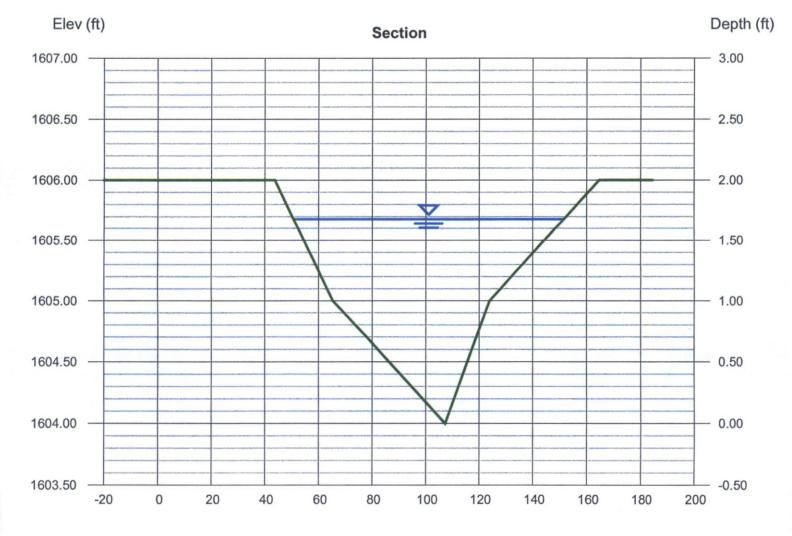
CS-4

•

.

User-defined Invert Elev (ft) Slope (%) N-Value	= 1604.00 = 2.06 = 0.032	Highlighted Depth (ft) Q (cfs) Area (sqft)	= 1.68 = 488.00 = 83.56
Calculations Compute by: Known Q (cfs)	Known Q = 488.00	Velocity (ft/s) Wetted Perim (ft) Crit Depth, Yc (ft) Top Width (ft) EGL (ft)	= 5.84 = 101.03 = 1.77 = 100.97 = 2.21

(Sta, El, n)-(Sta, El, n)... (0.00, 1606.00)-(43.70, 1606.00, 0.032)-(65.30, 1605.00, 0.032)-(107.40, 1604.00, 0.032)-(123.90, 1605.00, 0.032)-(164.60, 1606.00, 0.032)



Hydraflow Express Extension for Autodesk® AutoCAD® Civil 3D® by Autodesk, Inc.

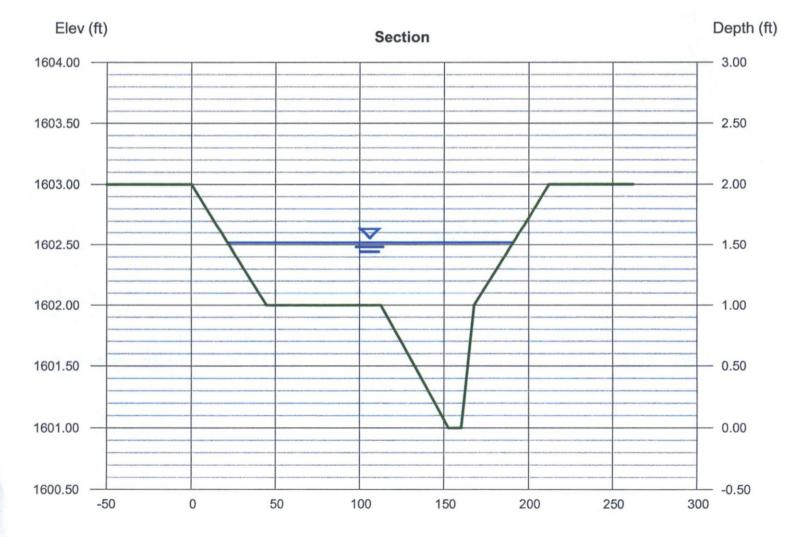
Monday, Mar 13 2017

CS-5

•

	Highlighted	
= 1601.00	Depth (ft)	= 1.52
= 1.82	Q (cfs)	= 488.00
= 0.032	Area (sqft)	= 107.17
	Velocity (ft/s)	= 4.55
	Wetted Perim (ft)	= 169.48
Known Q	Crit Depth, Yc (ft)	= 1.53
= 488.00	Top Width (ft)	= 169.39
	EGL (ft)	= 1.84
	= 1.82 = 0.032 Known Q	= 1601.00 Depth (ft) = 1.82 Q (cfs) = 0.032 Area (sqft) Velocity (ft/s) Wetted Perim (ft) Known Q Crit Depth, Yc (ft) = 488.00 Top Width (ft)

(Sta, El, n)-(Sta, El, n)... (0.00, 1603.00)-(44.70, 1602.00, 0.032)-(112.80, 1602.00, 0.032)-(152.80, 1601.00, 0.032)-(160.20, 1601.00, 0.032)-(167.70, 1602.00, 0.032)-(212.20, 1603.00, 0.0



Sta (ft)

Hydraflow Express Extension for Autodesk® AutoCAD® Civil 3D® by Autodesk, Inc.

Monday, Mar 13 2017

CS-6

A

٠

,

User-defined		Highlighted	
Invert Elev (ft)	= 1600.00	Depth (ft)	= 0.45
Slope (%)	= 1.62	Q (cfs)	= 488.00
N-Value	= 0.032	Area (sqft)	= 151.55
		Velocity (ft/s)	= 3.22
Calculations		Wetted Perim (ft)	= 360.69
Compute by:	Known Q	Crit Depth, Yc (ft)	= 0.42
Known Q (cfs)	= 488.00	Top Width (ft)	= 360.65
		EGL (ft)	= 0.61

(Sta, El, n)-(Sta, El, n)... (0.00, 1602.00)-(22.60, 1601.00, 0.032)-(122.10, 1600.00, 0.032)-(435.10, 1600.00, 0.032)-(441.50, 1601.00, 0.032)-(534.40, 1602.00, 0.032)

