

Archaeological Resources Airport Vicinity Development Checklist Parking Study Trip Generation Comparison Parking Master Plan



For development projects within 20,000 feet of Scottsdale Airport NOT located on an Airpark taxilane or adjacent to airport property

The owner of developments within the Airport Influence Area shall complete forms required by the City and Scottsdale Airport to comply with the Scottsdale Revised Code, Chapter 5 – Aviation and the Airpark Rules and Regulations; and submit the completed forms with final plans to the assigned city project manager.

Project Name: Build Multi-Use Sports Fields in the Area of Bell (offsite Water)	Plan#: 705-PA-2020
Site Address: 17492 N 91st Street Scottsdale, AZ 85255	
Contact name:	Phone:
Joe Phillips	480-312-2522

1. HEIGHT ANALYSIS, CH. 5, SEC. 5-354. GENERAL REQUIREMENTS

- Applicants must conduct a height analysis for all projects located within 20,000 feet of Scottsdale Airport.
 - 1. Complete a height analysis for all structures, appurtenances or construction equipment through the FAA at: https://oeaaa.faa.gov/oeaaa/external/portal.jsp, click on the Notice Criteria Tool (left side). If you do not exceed criteria, submit this FAA response from the website with your packet or you must complete step 2.

IF required by FAA, complete Step 2

2. Submit an FAA form 7460-1 Notice of Proposed Construction or Alteration for review and determination. Please allow about 45 days for this process. A copy of the FAA's response will be required prior to final plan approval.

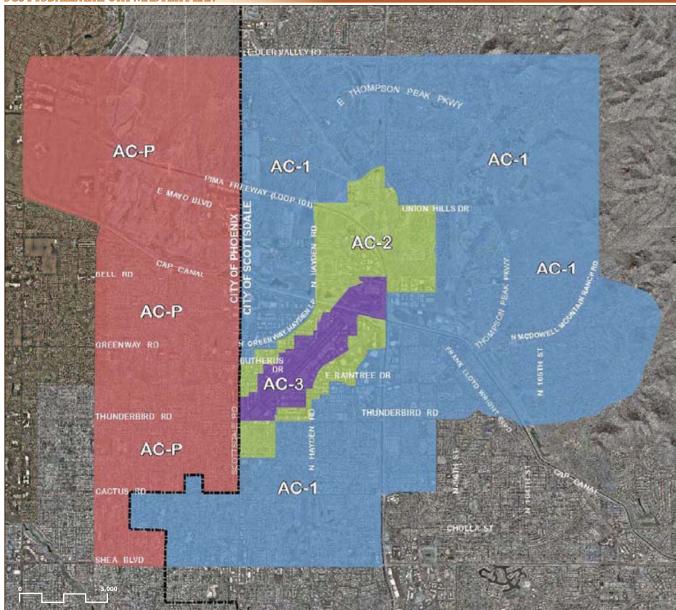
2. AIRCRAFT NOISE AND OVERFLIGHT DISCLOSURE, CH. 5, SEC. 5-356 & SECT. 5-357

- □ Incorporate the Airport Disclosure for Development around Scottsdale Airport language into the CC&Rs or other procedural documents and provide a copy. Exhibit A
- ☐ An avigation easement will need to be granted to the city. If not already recorded for property, submit a notarized Avigation Easement form with packet to your project manager. Exhibit B

For questions regarding this form or aviation-related requirements, contact Scottsdale Alrport at 480-312-2321.



SCOTTSDALE AIRPORT MASTER PLAN



LEGEND AND TABLE KEY

Municipal Boundary **Airport Influence Areas**

AC-1 AC-2

AC-3 AC-P

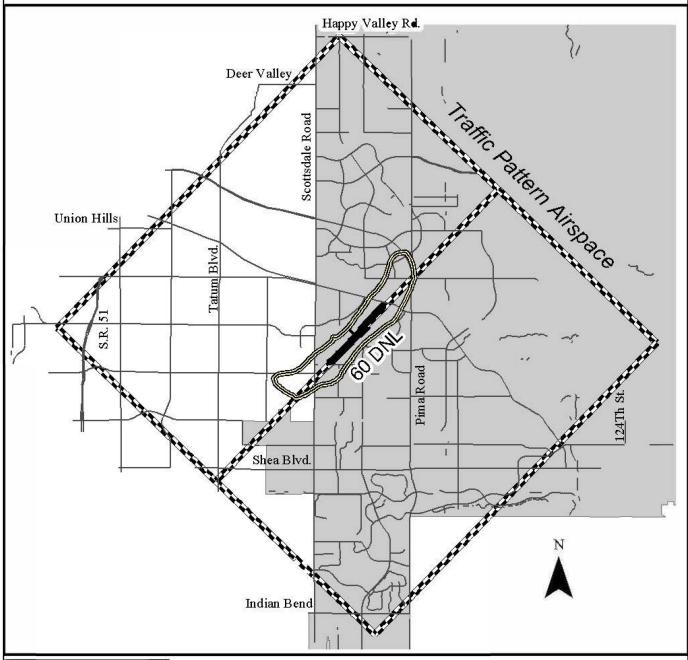
- NP Not Permitted
- P Permitted with Use Limitations
- (1) Avigation easement required under Sec. 5-357(2) Noise attenuation required under Sec. 5-358

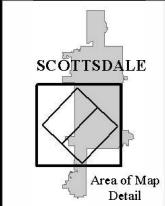
Noise Sensitive Uses	AC¹-3	AC-2	AC-1
Dwelling unit*	NP	P (1) (2)	P (1)
Manufactured home*	NP	P (1) (2)	P (1)
Elementary and secondary school*	NP	P (1) (2)	P (1)
Hospital*	NP	P (1) (2)	Р
Travel accommodation*	NP	P (1) (2)	Р
Place of worship	NP	P (1) (2)	P (1)
Cultural, civic, and social organization	NP	P (1) (2)	P (1)

^{*}The terms dwelling unit, manufactured home, elementary and secondary school, hospital and travel accommodation defined in the Basic Zoning Ordinance. ¹ AC - Airport Compatibility District



Scottsdale Airport Traffic Pattern Airspace







Map Date: ●ctober 18, 2001

EXHIBIT A

SAMPLE FAIR DISCLOSURE FOR DEVELOPMENT AROUND SCOTTSDALE

AIRPORT NOTICE TO PURCHASERS

OF PROXIMITY TO THE SCOTTSDALE AIRPORT

To include in CC&R's or disclosure notice:

Proximity to Airport.

Each Owner of a Lot in the Airport Influence Area identified in Chapter 5 of the Scottsdale Revised Code acknowledges that, as of the date of this notice:

- (a) The Lot is close to the Scottsdale Airport (the "Airport"), located generally between Frank Lloyd Wright Boulevard on the north, Pima Road on the east, Thunderbird Road on the south and Scottsdale Road on the west.
- (b) The Airport is operated as a general aviation reliever/commercial service airport for Scottsdale and North Phoenix, and used generally for airplanes, jets and helicopters.
- (c) Aircraft using the Airport may fly over the Lot and adjacent properties at altitudes that vary for several reasons, including weather conditions, aircraft type, aircraft performance and pilot proficiency.
- (d) The majority of takeoffs and landings occur between 6:00 a.m. and 11:00 p.m., but the Airport is open 24 hours each day, so takeoffs and landings may occur at any time.
- (e) The number of takeoffs and landings at the Airport average approximately 400 each day, but that number varies and may increase.
- (f) Aircraft using the Airport will generate noise, the volume, pitch, amount and frequency of which will vary for several reasons, including weather conditions, aircraft type, aircraft altitude and aircraft number.
- (g) Airport management attempts to minimize aircraft noise and its influence on Lots in the Airport Influence Zone, but there is no guarantee that such attempts will be effective or remain in place.

The Owner accepts and assumes any and all risks, burdens and inconvenience caused by or associated with the Airport and its operations (including noise), and agrees not to assert or make any claim arising out of the Airport and its operations against the City of Scottsdale, its elected and appointed officials, officers, directors, commissioners, representatives, employees, and agents.

Any questions regarding the operation of the Airport can be directed to the Airport Administration office at 480-312-2321.

See City staff for official document. Signed documents accepted by City only after approval of legal description.

WHEN RECORDED, RETURN TO:

City of Scottsdale
One Stop Shop/Records
7447 E. Indian School Road, Suite 100
Scottsdale, AZ 85251

Exempt from Affidavit of Value under A.R.S. § 11-1134(A)(2, 3)



CITY OF SCOTTSDALE AVIGATION EASEMENT

Project No	_PG09	
APN	217-12-005L	

FOR ONE DOLLAR (\$1.00) and other good and valuable consideration received (collectively "Granto

grants to the City of Scottsdale, an Arizona municipal corporation ("Grantee"), a perpetual, non-exclusive easement upon, over and across the parcel of land (the "Property") described on the legal description and the sketch attached hereto as Exhibits "A" and "B". The purpose of the easement is for a right of flight for aircraft in the airspace above the Property.

- 1. "Aircraft" means any manned or unmanned device that flies.
- 2. Without limitation, the right of flight includes the right to operate aircraft over and near the Property, and cause any noise, vibration, fumes, light, exhaust, odors, fuel vapor particles, electronic interference, dust, annoyances, nuisances, emissions, and any other effects relating to operating aircraft (collectively "Aircraft Effects").
- 3. All Aircraft Effects are included within the scope of the easement, including without limitation those that reach or affect the Property or improvements to the Property, interfere with other uses of the Property, annoy users of the Property, and are caused or made worse by any changes in the following:
 - 3.1 The size, number, method of propulsion, weight, noisiness, design, fuel, category, type or other characteristics of aircraft, and in any aircraft practices, laws, rules, policies, circumstances, customs, protocols or procedures.
 - 3.2 The airport size, orientation, configuration, location, runway length, improvements or other characteristics, and in any airport practices, laws, rules, policies, circumstances, customs, protocols or procedures.
 - 3.3 The flight paths, flight frequency, flight timing, airport operations, climbing and descending, altitudes, takeoff and landing, air traffic control, and in any related aircraft and airport practices, laws, rules, policies, circumstances, customs, protocols or procedures.

See City staff for official document. Signed documents accepted by City only after approval of legal description.

- 3.4 Grantor's or others' personal perceptions of Aircraft Effects or sensitivity to Aircraft Effects.
- 4. Grantor shall not cause or allow the Property to be used to discharge fumes; smoke; dust; or electronic, light, laser or other emissions, which may obstruct visibility or adversely affect or interfere with the operation of aircraft or any navigational facilities. No building, mast, tree, vegetation, or other thing upon the Property shall exceed Federal Aviation Administration approved height restrictions.
- 5. Grantor has been advised and understands that:
 - 5.1. All or a portion of the Property is located in a noise-influence area.
 - 5.2. Aircraft Effects might be annoying to users of the Property and might interfere with the unrestricted use and enjoyment of the Property.
 - 5.3. Aircraft Effects will likely increase over time.
- 6. Grantor waives all rights and claims that Grantor may ever have against, and agrees not to sue, Grantee regarding Aircraft Effects. Grantor makes its waivers and agreements for itself, its successors and assigns, in favor of Grantee, and all Grantee's officers, officials, employees, agents, lessees, permittees, invitees, successors and assigns.

Grantor warrants and covenants to Grantee and its successors and assigns that Grantor is lawfully seized and possessed of the Property; that Grantor has a good and lawful right to make the conveyance described herein; and that Grantee shall have title and quiet possession against the claims of all persons.

The person executing this document on behalf of a corporation, trust or other organization warrants his or her authority to do so and that all persons necessary to bind Grantor have joined in this document. This document runs with the land in favor of Grantee's successors and assigns.

DATED this day of	f,	20		
			GRANTOR:	
				for
				for
				101
STATE OF ARIZONA)				
)	SS.			

See City staff for official document. Signed documents accepted by City only after approval of legal description.

County of Maricopa)			
This document was acknowledged before me this for and on behalf o			
My commission expires:		NOTARY PUBL	-IC
STATE OF ARIZONA)) ss. County of Maricopa)			
This document was acknowledged before me this for and on behalf o	s day of f	, 20, 	by
My commission expires:		NOTARY PUBL	_IC

Notice Criteria Tool Page 1 of 2



« OE/AAA

Notice Criteria Tool

Notice Criteria Tool - Desk Reference Guide V_2018.2.0

The requirements for filing with the Federal Aviation Administration for proposed structures vary based on a number of factors: height, proximity to an airport, location, and frequencies emitted from the structure, etc. For more details, please reference CFR Title 14 Part 77.9.

You must file with the FAA at least 45 days prior to construction if:

- your structure will exceed 200ft above ground level
- your structure will be in proximity to an airport and will exceed the slope ratio
- your structure involves construction of a traverseway (i.e. highway, railroad, waterway etc...) and once adjusted upward with the appropriate vertical distance would exceed a standard of 77.9(a) or (b)
- your structure will emit frequencies, and does not meet the conditions of the FAA Co-location Policy
- your structure will be in an instrument approach area and might exceed part 77 Subpart C
- your proposed structure will be in proximity to a navigation facility and may impact the assurance of navigation signal reception
- your structure will be on an airport or heliport
- filing has been requested by the FAA

If you require additional information regarding the filing requirements for your structure, please identify and contact the appropriate FAA representative using the Air Traffic Areas of Responsibility map for Off Airport construction, or contact the FAA Airports Region / District Office for On Airport construction.

The tool below will assist in applying Part 77 Notice Criteria.

Latitude:	33 Deg 38 M 47.26 S N V
Longitude:	111 Deg 53 M 8.1 S W 🗸
Horizontal Datum:	NAD83 🗸
Site Elevation (SE):	1605 (nearest foot)
Structure Height:	1617 (nearest foot)
Traverseway:	No Traverseway (Additional height is added to certain structures under 77.9(c)) User can increase the default height adjustment for Traverseway, Private Roadway and Waterway
Is structure on airport:	No Yes

Results

You exceed the following Notice Criteria:

Your proposed structure exceeds an instrument approach area by 1639 feet and aeronautical study is needed to determine if it will exceed a standard of subpart C of 14CFR Part 77. The FAA, in accordance with 77.9, requests that you file.

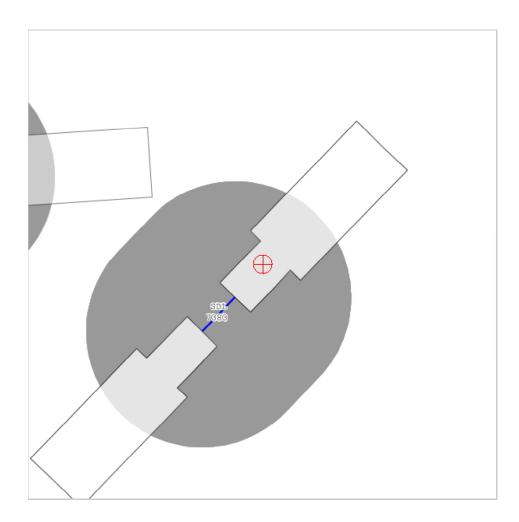
Your proposed structure is in proximity to a navigation facility and may impact the assurance of navigation signal reception. The FAA, in accordance with 77.9, requests that you file.

77.9(a) by 1417 ft.

77.9(b) by 1639 ft. The nearest airport is SDL, and the nearest runway is 03/21.

The FAA requests that you file

Notice Criteria Tool Page 2 of 2



Phillips, Joe

From: noreply@faa.gov

Sent: Monday, October 5, 2020 12:29 PM

To: Phillips, Joe

Subject: Thank you for your registration with OE/AAA.

⚠ External Email: Please use caution if opening links or attachments!

Joe phillips,

Your registration has been confirmed for the OE/AAA web application at http://oeaaa.faa.gov.

We registered your account with the following information:

Username: jphillips162

Email: jphillips@scottsdaleaz.gov

Phone: 480-861-4823

Fax: $(N\backslash A)$

For security reasons, your password is not included in this email. If you forget your password, you may reset it by navigating to the "Forgot my Password" link on the OE/AAA login page.

Thank you for your registration to use the OE/AAA web application.

OE/AAA Support Desk Phone: 202-580-7500

Email: oeaaa helpdesk@cghtech.com

To ensure e-mail notifications are delivered to your inbox please add noreply@faa.gov to your address book. Notifications sent from this address are system generated FAA e-mails and replies to this address will NOT be read or forwarded for review. Each system generated e-mail will contain specific FAA contact information in the text of the message.