

Simulations

Photos

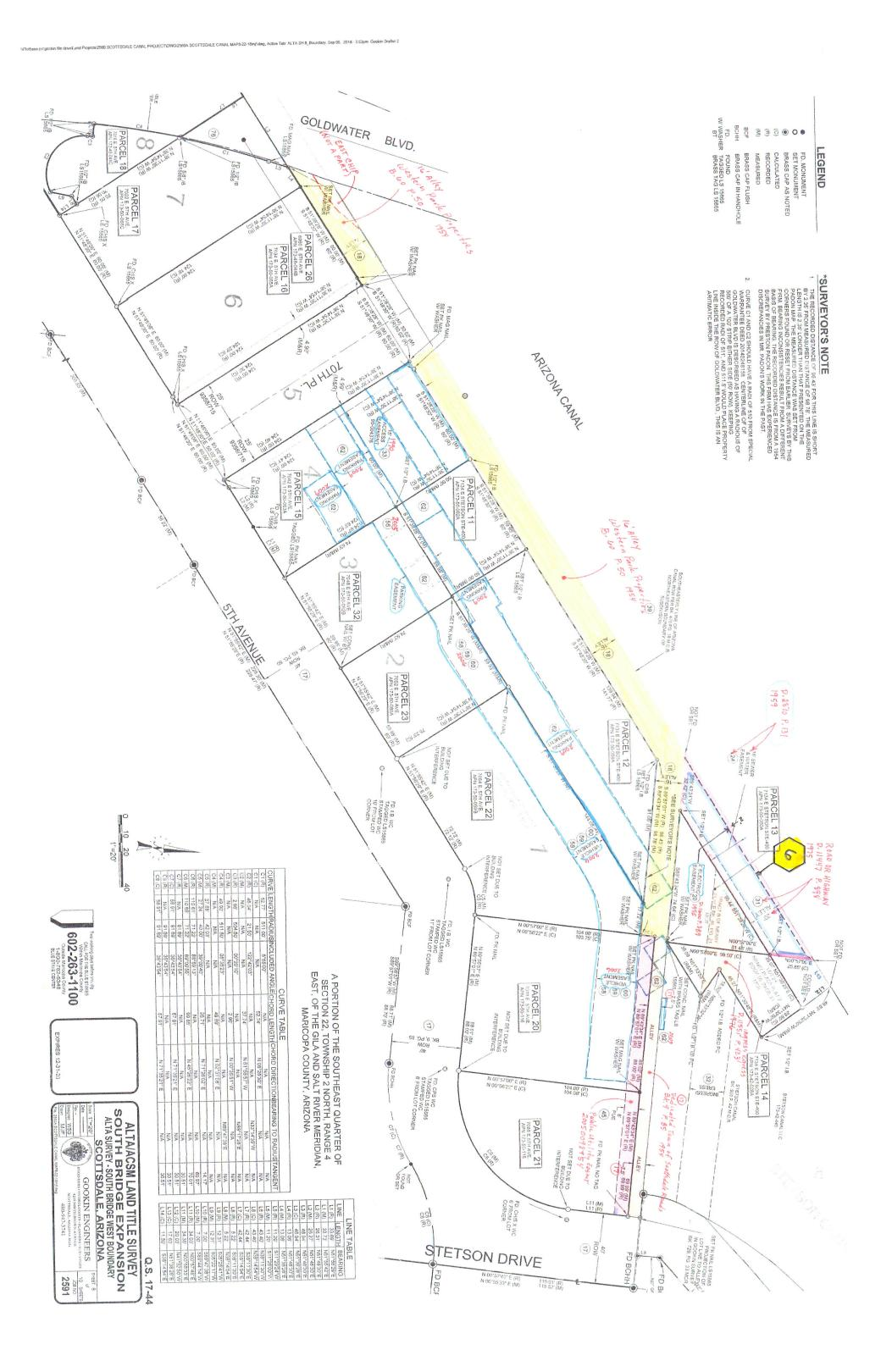
All Graphics (no plans)

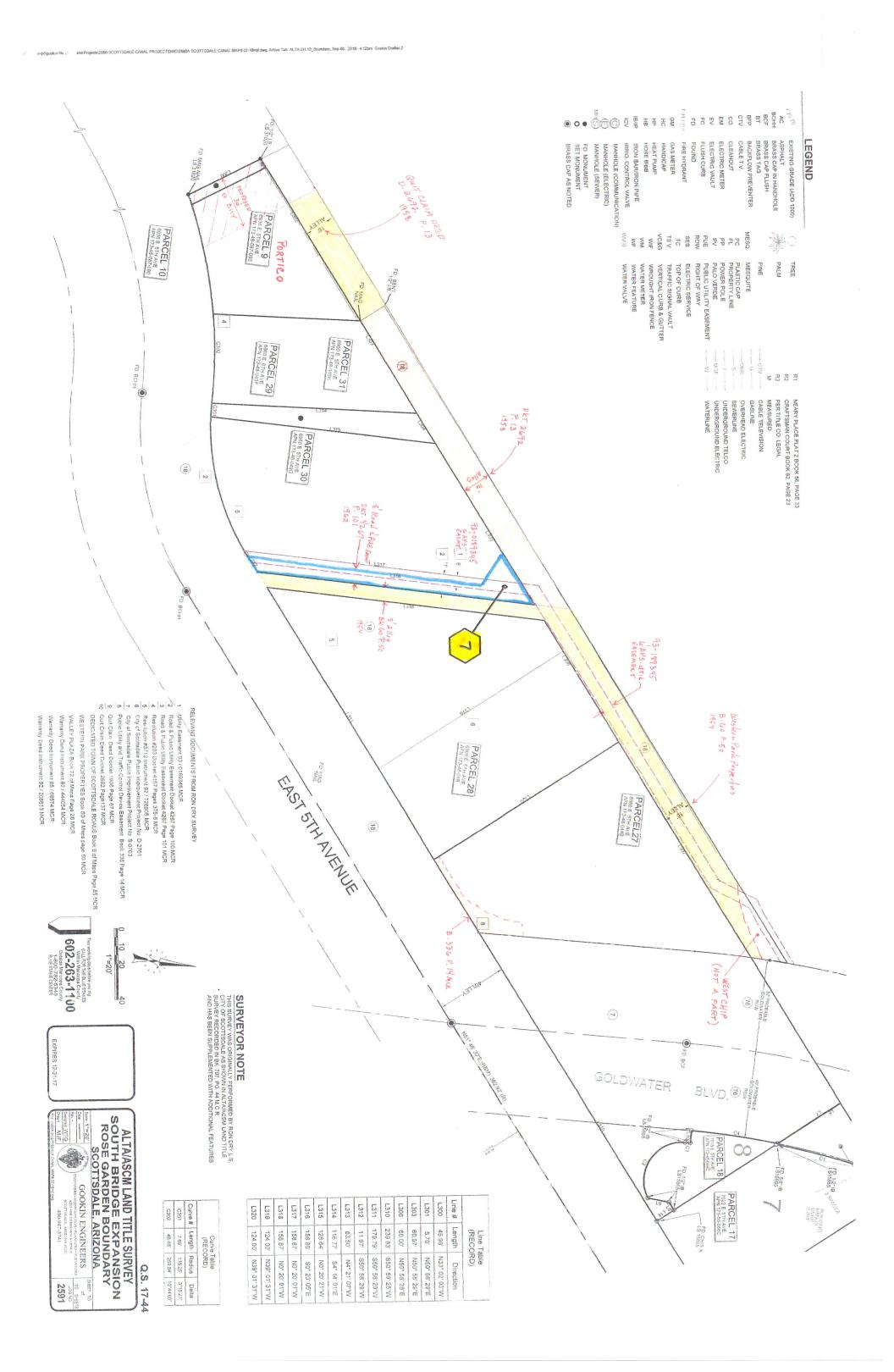
Color Boards

Color Drawdowns

Exterior Building Color

Material Samples





Legal Description

Alley Abandonment

Neary Place and Neary Place Plat 2

Portions of the Alley of Neary Place Plat, Book 46 of Maps, Page 21 and Neary Place Plat 2, Book 56 of Maps, Page 33 recorded in the County Recorder's office, city of Scottsdale, county of Maricopa, state of Arizona, more particularly described as follows:

The remaining portion of the alley adjoining the South 15 feet of Lot 8 and Lots 9 through 13 of said Neary Place Plat.

and

The remaining portion of the alley adjoining Lots 14 and 15 of said Neary Place Plat 2.

Except a portion of the alley described as follows:

Commencing at the Northwest corner of the South 15 feet of Lot 8 of said Neary Place Plat, and the POINT OF BEGINNING;

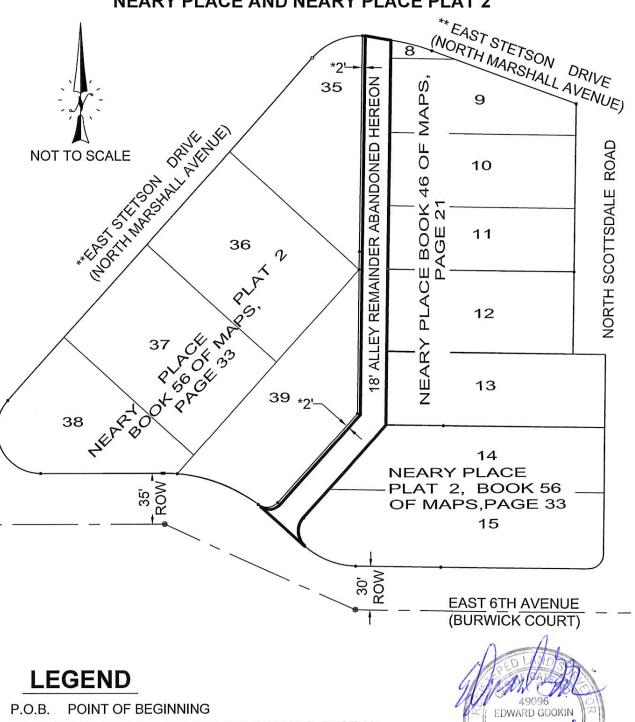
Thence along the west line of said Lot 8 South 00° 57' 00" West 2.79 feet to a point;

Thence North 80° 14' 21" West 18.21 feet, to the Northeast corner of a 2 foot wide portion of an alley abandoned by City of Scottsdale Resolution No. 805 recorded in Docket 9170, Page 857 in said County Recorders office;

Thence South 89° 03' 00" East 18.00 feet to the POINT OF BEGINNING.

Containing 6478 square feet.

EXHIBIT B ALLEY ABANDONMENT NEARY PLACE AND NEARY PLACE PLAT 2



(PLATTED STREET NAMES) BOOK 56 OF MAPS, PAGE 33 *2' ABANDONDED BY RESOLUTION #805 DOCKET 9170, PAGE 857 ** EAST STETSON DRIVE ALIGNMENT DOCKET 8919, PAGE 431, AND BOOK 56 OF MAPS, PAGE 33

Closure Report

Alley Abandonment

Neary Place and Neary Place Plat 2

North: 910911.2384' East: 696830.0841'

Segment #1: Line

Course: S42° 02' 00"W Length: 85.93' North: 910847.4134' East: 696772.5486'

Segment #2 : Curve

Length: 21.21' Radius: 13.50'

Delta: 090.0000 (d) Tangent: 13.50' Chord: 19.09' Course: S02° 58' 18"E

Course In: S47° 58' 18"E Course Out: S42° 01' 42"W

RP North: 910838.3752' East: 696782.5766' End North: 910828.3491' East: 696773.5383'

Segment #3: Line

Course: N48° 29' 21"W Length: 40.66' North: 910855.2969' East: 696743.0908'

Segment #4 : Curve

Length: 14.86' Radius: 10.00'
Delta: 085.1167 (d) Tangent: 9.18'
Chord: 13.53' Course: N84° 35' 30"E

RP North: 910863.2675' East: 696749.1299' End North: 910856.5722' East: 696756.5606'

Segment #5 : Line

Course: N42° 02' 00"E Length: 83.10' North: 910918.2952' East: 696812.2013' Segment #6: Line

Course: N00° 57' 00"E Length: 258.25' North: 911176.5097' East: 696816.4830'

Segment #7: Line

Course: S80° 14' 21"E Length: 18.21' North: 911173.4224' East: 696834.4294'

Segment #8: Line

Course: S00° 57' 00"W Length: 262.21' North: 910911.2485' East: 696830.0820'

Perimeter: 784.42' Area: 6478 Sq. Ft.

Error Closure: 0.0103 Course: N11° 56' 49"W

Error North: 0.01010 East: -0.00214

Precision 1: 75823.30

Exception

North: 911176.2019' East: 696834.4778'

Segment #1: Line

Course: S00° 57' 00"W Length: 2.79' North: 911173.4123' East: 696834.4315'

Segment #2: Line

Course: N80° 14' 21"W Length: 18.21' North: 911176.4996' East: 696816.4852'

Segment #3: Line

Course: S89° 03' 00"E Length: 18.00' North: 911176.2011' East: 696834.4827' Perimeter: 39.00' Area: 25 Sq. Ft.

Error Closure: 0.0049 Course: S80° 36' 33"E

Error North: -0.00081 East: 0.00488

Precision 1: 7959.18

49096 EDWARD GOOKIN

Legal Description

Alley Abandonment

Tract B

The Alley described in recorded Docket 11447, Page 898 in the County Recorder's office, city of Scottsdale, county of Maricopa, state of Arizona. More particularly described as follows:

Said alley adjoining the southerly right-of-way of the Arizona Canal and being a portion of Tract B of Neary Place recorded Book 46 of Maps, Page 21 in said County Recorder's office.

Containing 2222 square feet.

**** ALLEY DOCKET 11447, PAGE 898

***** DEDICATED TOWN OF SCOTTSDALE ROADS, BOOK 9 OF ROADS, PAGE 85

ALLEY ABANDONMENT TRACT B SOUTHERLY RIGHT OF WAY LINE OF ARIZONA CANAL NOT TO SCALE **** ALLEY ARANDONED HEREON ** LOT 23 REMAINDER STETSON CANAL 3 CONDOMINIUMS BOOK 910 OF MAPS, PAGE 50 ***** 7.5' ROAD *** 16' ALLEY APN 173-50-116 *** LOT 1 REMAINDER **LEGEND** * NEARY PLACE, BOOK 46 OF MAPS, PAGE 21 ** NEARY PLACE PLAT 2, BOOK 56 OF MAPS, PAGE 33 *** WESTERN PARK PROPERTIES, BOOK 60 OF MAPS, PAGE 50

EXHIBIT B

Closure Report

Alley Abandonment

Tract B

North: 4227.8920' East: 7211.7561'

Segment #1: Line

Course: S51° 42' 30"W Length: 90.19' North: 4172.0044' East: 7140.9690'

Segment #2: Line

Course: S89° 57' 00"W Length: 32.32' North: 4171.9762' East: 7108.6490'

Segment #3: Line

Course: N51° 42' 30"E Length: 131.91' North: 4253.7162' East: 7212.1808'

Segment #4: Line

Course: S0° 57' 00"W Length: 25.83' North: 4227.8898' East: 7211.7525'

Perimeter: 280.25' Area: 2222 Sq. Ft.

Error Closure: 0.0043 Course: S58° 16' 23"W

Error North: -0.00224 East: -0.00362

Precision 1: 65174.42

Legal Description

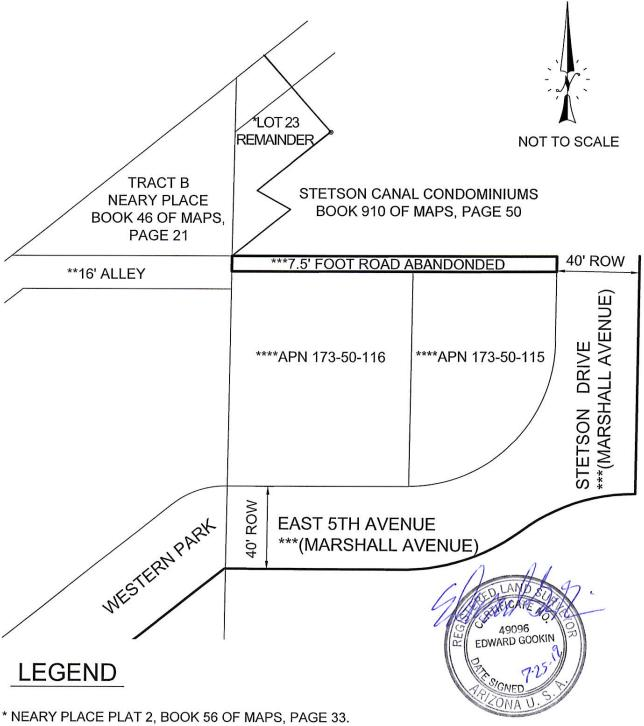
7.5 Foot Road Abandonment

Portion of the Road on the Dedicated Town of Scottsdale Roads Plat, Book 9 of Roads, Page 85 recorded in the County Recorder's office, city of Scottsdale, county of Maricopa, state of Arizona, more particularly described as follows:

The North 7.5 feet of the West 158 feet of the East 198 feet of the West half of the Southeast quarter of the Southeast quarter of Section 22 Township 2 North, Range 4 East of the Gila and Salt River Meridian in said county.

Containing 1185 square feet

EXHIBIT B 7.5' ROAD ABANDONMENT



- **WESTERN PARK PROPERTIES, BOOK 60 OF MAPS, PAGE 50
- ***DEDICATED TOWN OF SCOTTSDALE ROADS, BOOK 9 OF ROADS, PAGE 85.
- **** DOCUMENT #2017-0071231 SPECIAL WARRANTY DEED

Closure Report

7.5 Foot Road Abandonment

North: 3890.7127' East: 7238.4414'

Segment #1: Line

Course: S89° 57' 01"W Length: 158.00' North: 3890.5756' East: 7080.4415'

Segment #2: Line

Course: S0° 57' 00"W Length: 7.50' North: 3883.0766' East: 7080.3171'

Segment #3: Line

Course: N89° 57' 01"E Length: 158.00' North: 3883.2137' East: 7238.3170'

Segment #4: Line

Course: N0° 57' 48"E Length: 7.50' North: 3890.7126' East: 7238.4431'

Perimeter: 331.00' Area: 1185 Sq. Ft.

Error Closure: 0.0017 Course: S89° 02' 36"E

Error North: -0.00003 East: 0.00175

Precision 1: 194705.88

EXHIBIT A

LEGAL DESCRIPTION

Alley Abandonment

Western Park Properties

Portion of the alley adjoining Lots 5, 6, and 7 as shown on Western Park Properties plat recorded in Book 60 of Maps, Page 50 in the County Recorder's office, city of Scottsdale, county of Maricopa, state of Arizona. More particularly described as follows:

Commencing at the Northeast corner of said Lot 7 and the POINT OF BEGINNING;

Thence South 51° 48' 30" West 13.02 feet along the north line of said Lot 7 to the right of way line of Goldwater Boulevard that is described in recorded document number 1999-494406;

Thence North 11° 29' 24" East 10.81 feet along said Goldwater Boulevard right of way to a point;

Thence North 51° 56' 43" East a distance of 15.60 feet to a tangent curve concave northwesterly whose radius point bears North 63° 08' 39" West 290.54 feet;

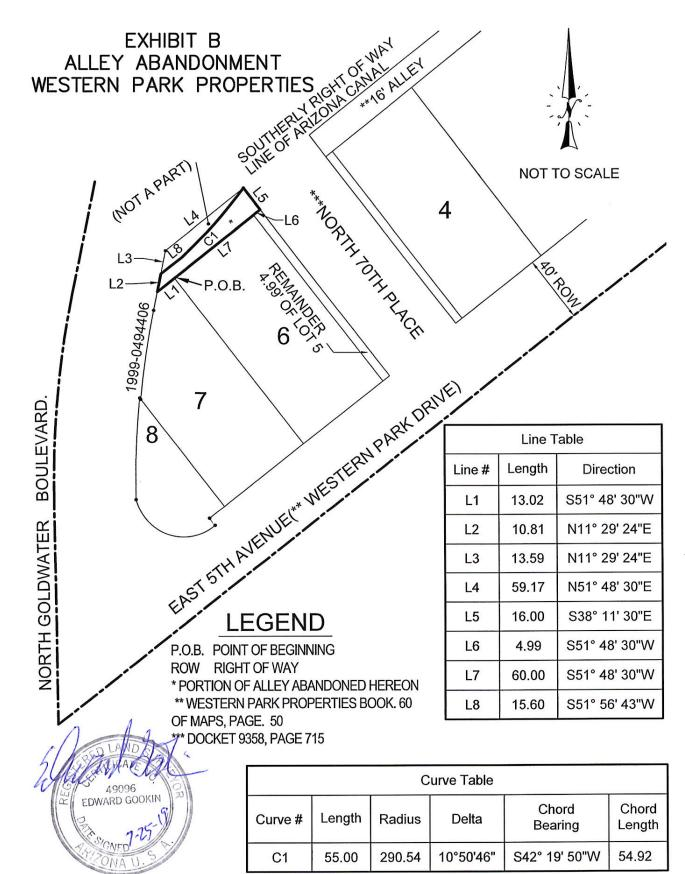
Thence through a central angle of 10° 50' 46" and arc length of 55.00 feet and having a chord bearing of North 42° 19' 50" East, and a chord distance of 54.92 feet, to a point on the southwesterly right of way of North 70th Place as described in recorded docket 9358, page 715 in said County Recorder's office;.

Thence South 38° 11' 30" East 16.00 feet along said 70th Place right of way to a point;

Thence South 51° 48' 30" West 4.99 feet to the northeasterly corner of said Lot 6;

Thence South 51° 48' 30" West 60.00 feet along the northerly line of said Lot 6 to the POINT OF BEGINNING;

Containing 712 square feet.



Closure Report

for

Alley Abandonment

Western Park Properties

North: 4913.5760' East: 6619.2984'

Segment #1: Line

Course: S51° 48' 30"W Length: 13.02' North: 4905.5258' East: 6609.0654'

Segment #2: Line

Course: N11° 29' 24"E Length: 10.81' North: 4916.1192' East: 6611.2187'

Segment #3: Line

Course: N51° 56' 43"E Length: 15.60' North: 4925.7352' East: 6623.5025'

Segment #4: Curve

Length: 55.00' Radius: 290.54'
Delta: 10.8462 (d) Tangent: 27.58'
Chord: 54.92' Course: N42° 19' 50"E

Course In: N42° 14' 46"W Course Out: S53° 05' 33"E

RP North: 5140.8114' East: 6428.1676' End North: 4966.3360' East: 6660.4860'

Segment #5: Line

Course: S38° 11' 30"E Length: 16.00' North: 4953.7609' East: 6670.3787'

Segment #6: Line

Course: S51° 48' 30"W Length: 64.99' North: 4913.5780' East: 6619.3000'

Perimeter: 175.42' Area: 712 Sq. Ft. Error Closure: 0.0025 Course: N39° 12' 15"E

Error North: 0.00197 East: 0.00161

Precision 1: 70136.00



Legal Description

16 Foot Alley Abandonment

Western Park Properties

Portion of the alley shown on The Western Park Properties plat Book 60 of Maps, Page 50. Recorded in of the County Recorder's office, city of Scottsdale, county of Maricopa, state of Arizona, more particularly described as follows:

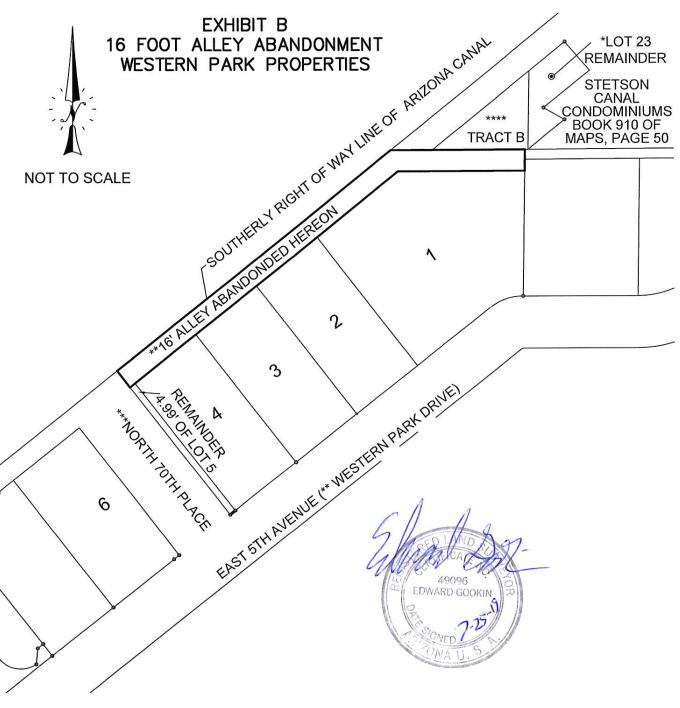
The portion of the 16 foot alley adjoining Lots 1 through 4 as shown on said plat;

and

The portion of the 16 foot alley adjoining Lot 5 as shown on said plat and adjoining the North line of North 70th Place as described in Docket 9358, Page 715 recorded in said County Recorder's office.

Containing 5949 square feet.





LEGEND

- * NEARY PLACE PLAT 2 BOOK 56 OF MAPS, PAGE 33
- ** WESTERN PARK PROPERTIES BOOK. 60 OF MAPS, PAGE 50
- *** DOCKET 9358, PAGE 715
- **** NEARY PLACE BOOK 46 OF MAPS, PAGE 21

Closure Report

for

16 Foot Alley Abandonment

Western Park Properties

North: 4435.3202' East: 6089.7021'

Segment #1: Line

Course: S51° 48' 30"W Length: 265.16' North: 4271.3733' East: 5881.3005'

Segment #2: Line

Course: N38° 11' 30"W Length: 16.00' North: 4283.9484' East: 5871.4078'

Segment #3: Line

Course: N51° 48' 30"E Length: 270.71' North: 4451.3268' East: 6084.1714'

Segment #4: Line

Course: S89° 57' 01"E Length: 106.81' North: 4451.2341' East: 6190.9814'

Segment #5: Line

Course: S0° 57' 00"W Length: 7.50' North: 4443.7352' East: 6190.8570'

Segment #6: Line

Course: S0° 57' 00"W Length: 8.50' North: 4435.2363' East: 6190.7161'

Segment #7: Line

Course: N89° 57' 01"W Length: 101.00' North: 4435.3240' East: 6089.7162'

Perimeter: 775.68' Area: 5949 Sq. Ft.

Error Closure: 0.0145 Course: N74° 41' 13"E

Error North: 0.00384 East: 0.01402

Precision 1: 53495.17



Legal Description


Alley Abandonment

Portico Condominium

Portion of the Alley described in recorded Docket 2692, Page 13 in the County Recorder's office, city of Scottsdale, county of Maricopa, state of Arizona. More particularly described as follows:

The portion of said alley adjoining The Portico, a Condominium recorded in Book 802 of Maps, Page 49 in said County Recorder's office.

Containing 1210 square feet.



Closure Report Alley Abandonment Portico Condomium

49096 EDWARD GOOKI

North: 4310.9201' East: 1660.9363'

Segment #1: Line

Course: S38° 11' 30"E Length: 16.00' North: 4298.3450' East: 1670.8290'

Segment #2: Line

Course: S51° 48' 30"W Length: 75.61' North: 4251.5957' East: 1611.4035'

Segment #3: Line

Course: N38° 11' 30"W Length: 16.00' North: 4264.1709' East: 1601.5108'

Segment #4: Line

Course: N51° 48' 30"E Length: 75.61' North: 4310.9201' East: 1660.9363'

Perimeter: 183.22' Area: 1210 Sq. Ft.

Error Closure: 0.0000 Course: N90° 00' 00"W

Error North: 0.00000 East: -0.00000

Precision 1: 183220000.00

Legal Description

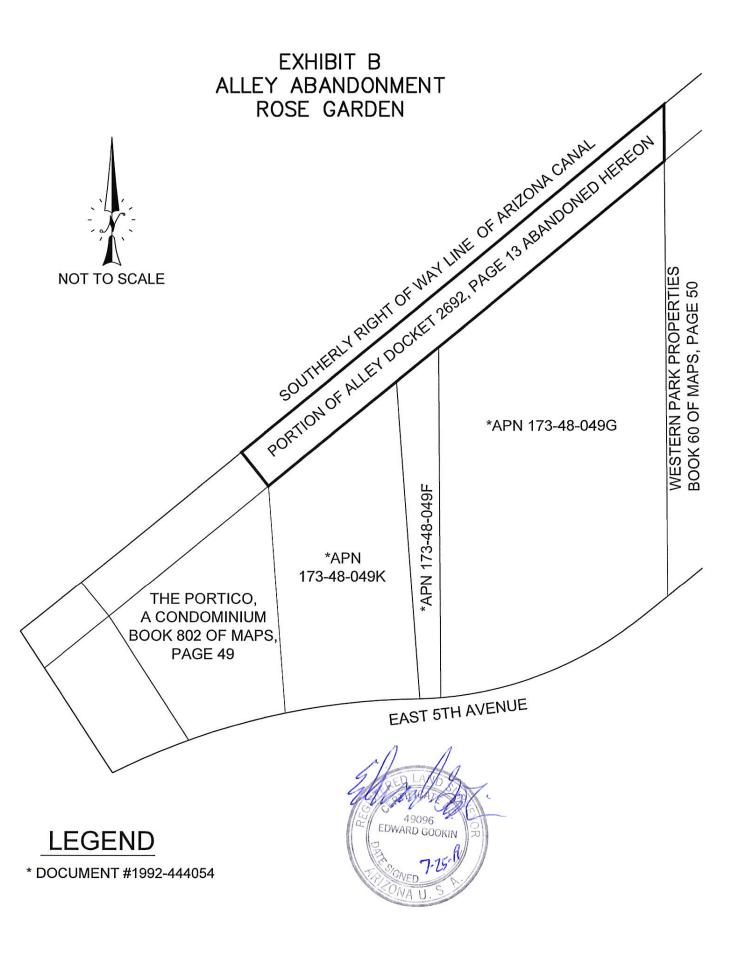
Alley Abandonment

Rose Garden

Portion of the Alley described in recorded Docket 2692, Page 13 in the County Recorder's office, city of Scottsdale, county of Maricopa, state of Arizona. More particularly described as follows:

The portion of said alley adjoining the property described in recorded document number 1992-444054 in said County Recorder's office.

Containing 3106 square feet.



Closure Report Alley Abandonment Rose Garden

49096 EDWARD GOOKIN

North: 4174.1758' East: 1846.9389'

Segment #1: Line

Course: S51° 48' 30"W Length: 187.75' North: 4058.0910' East: 1699.3774'

Segment #2: Line

Course: N38° 11' 30"W Length: 16.00' North: 4070.6662' East: 1689.4847'

Segment #3: Line

Course: N51° 48' 30"E Length: 200.56' North: 4194.6712' East: 1847.1142'

Segment #4: Line

Course: S0° 30' 00"W Length: 20.50' North: 4174.1720' East: 1846.9353'

Perimeter: 424.80' Area: 3106 Sq. Ft.

Error Closure: 0.0052 Course: S44° 12' 06"W

Error North: -0.00372 East: -0.00362

Precision 1: 81694.23

Legal Description

Alley Abandonment

Western Park Properties

Portion of the alley adjoining Lots 9 through 13 as shown on Western Park Properties plat recorded in Book 60 of Maps, Page 50 in the County Recorder's office, city of Scottsdale, county of Maricopa, state of Arizona. More particularly described as follows:

The alley adjoining said Lots 9 through 13 and adjoining the westerly right of way of North Goldwater Boulevard as shown on the ALTA/ACSM Land Title Survey recorded in Book 797 of Maps, Page 44 in said County Recorder's office.

EXCEPT, the following described portion:

Commencing from the northwest corner of said Western Park Properties plat;

Thence North 51°48'30" East 192.48 feet along the southeasterly right of way of the Arizona Canal to the POINT OF BEGINNING;

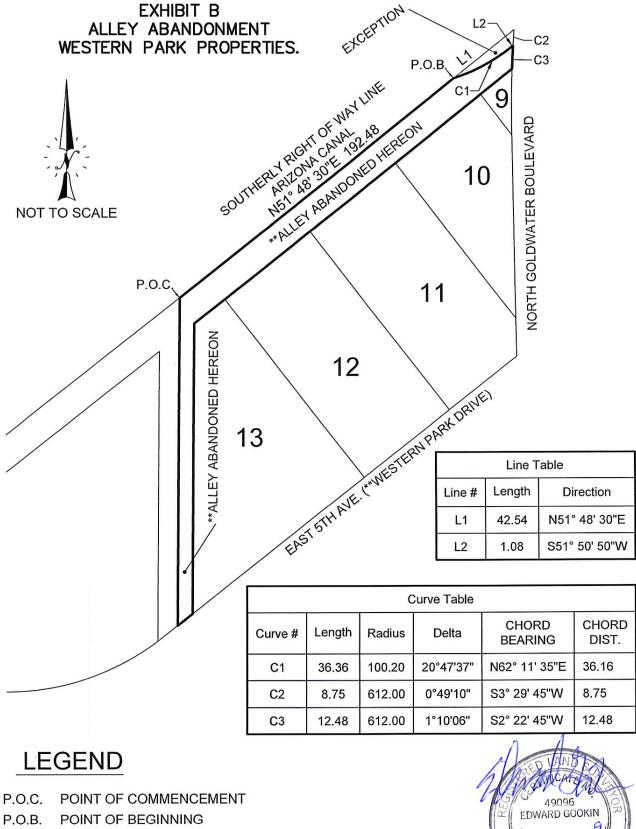
Thence North 51°48'30" East 42.54 feet along said Arizona Canal right of way to a point on the said westerly right of way of North Goldwater Boulevard and the beginning of a non-tangent curve concave to the east, the center of which bears South 86° 54' 50" east and having a radius of 612.00 feet.

Thence southerly along said North Goldwater Boulevard right of way along said curve to the left through a central angle of 0° 49' 10" a distance of 8.75 feet and having a chord bearing of South 03°29'45" West, and a chord distance of 8.75 feet;

Thence South 51° 50' 50" West 1.08 feet to a point on a non-tangent curve concave to the northwest, the center of which bears North 38° 49' 08" West and having a radius of 100.20 feet;

Thence along said curve to the right through a central angle of 20°47'37"a distance of 36.36 feet and having a chord bearing of South 62°11'35" West, and a chord distance of 36.16 feet; to a point on said Arizona Canal right of way and being the POINT OF BEGINNING.

Containing 4831 square feet.



^{**} WESTERN PARK PROPERTIES, BOOK 60 OF MAPS, PAGE 50, M.C.R.

Alley Abandonment

Western Park Properties

Point of Beginning

North:

5609.2706'

East:

1460.0255'

Segment #1: Curve

Curve Course:

Counter-clockwise

Radius:

100.20'

Arc length:

36.36'

Delta angle:

[20°47'26"]

Tangent:

[18.38']

Chord Course:

N62°11'35"E

Chord angle:

[-117°48'25"]

Deflection angle:

[62°11'35"]

Chord Length:

36.16'

North:

5626.1391'

East:

1492.0099'

Segment # 2: Curve

Curve Course:

Counter-clockwise

Radius:

612.00'

Arc length:

12.48'

Delta angle:

[1°10'06"]

Tangent:

[6.24']

Chord Course:

S2°22'45"W

Chord angle:

[-49°25'07"]

Deflection angle:

[130°34'53"]

Chord Length:

12.48'

North:

5613.6698'

East:

1491.4919'

Segment #3: Line

Course:

S51°48'30"W

Length:

222.50'

North:

5476.0994'

East:

1316.6187'

Segment #4: Line

Course:

S0°30'00"W

Length:

159.01'

North:

5317.0954'

East:

1315.2311'

Segment # 5: Line

Course:

S51°48'30"W

Length:

10.25'

North:

5310.7579'

East:

1307.1751'

Segment # 6: Line

Course:

N0°30'00"E

Length:

179.37'

North:

5490.1211'

East:

1308.7404'

Segment #7: Line

Course:

N51°48'30"E

Length:

192.48'

North:

5609.1303'

East:

1460.0195'

Closure Summary

Precision, 1 part in: 5785.27'

Error Length:

0.14'

Error Course:

S2°28'48"W

Area:

4808 Sq. Ft.

Square area:

4808.145

Perimeter:

812.45'

#21

Legal Description

Easement for Highway Purposes Abandonment

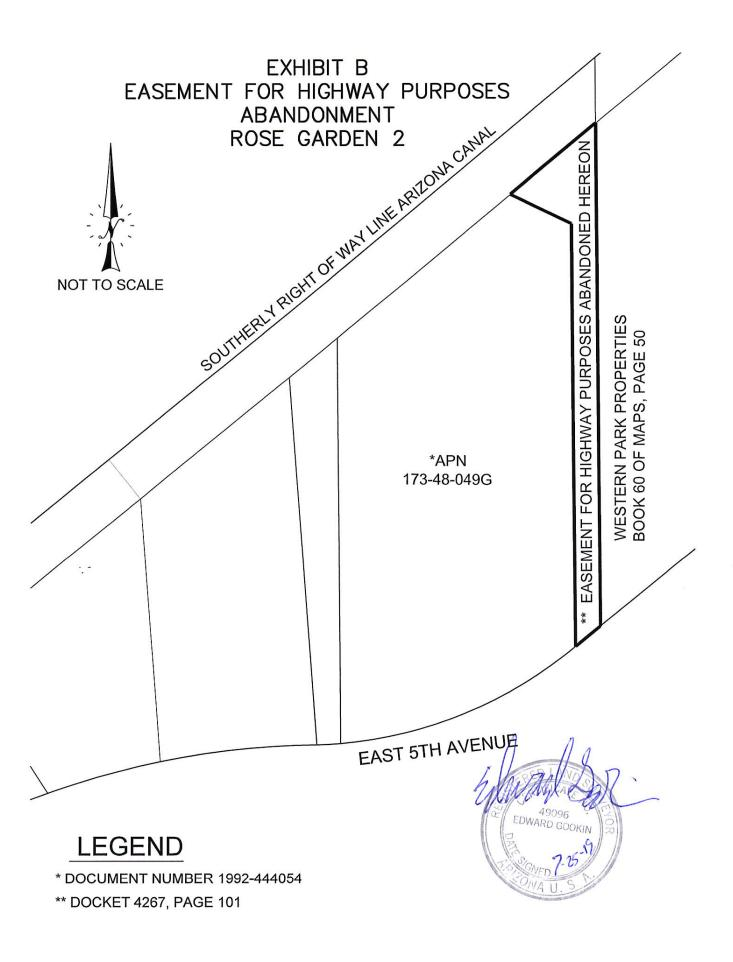
Rose Garden 2

The Easement for Highway Purposes described in recorded Docket 4267, Page 101 in the County Recorder's office, city of Scottsdale, county of Maricopa, state of Arizona. More particularly described as follows:

Said Easement for Highway Purposes being a portion of the property described in recorded document number 1992-444054 in said County Recorder's office.

Containing 1516 square feet.





Closure Report

Easement for Highway Purposes Abandonment

Rose Garden 2

Point of Beginning

Northing:

3275.7179'

Easting:

1749.8122'

Segment #1: Line

Course:

N0° 30' 00"E

Length:

159.01'

Northing:

3434.7219'

Easting:

1751.1999'

Segment #2: Line

Course:

S51° 48' 30"W

Length:

35.25'

Northing:

3412.9270'

Easting:

1723.4952'

Segment #3: Line

Course:

S63° 51' 00"E

Length:

21.65'

Northing:

3403.3854

Easting:

1742.9292'

Segment #4: Line

Course:

S0° 30' 00"W

Length:

134.03'

Northing:

3269.3605'

Easting:

1741.7596'

Segment #5: Line

Course:

N51° 48' 30"E

Length:

10.25'

Northing:

3275.6980'

Easting:

1749.8155'

Closure Summary:

Precision, 1 part in: 17813.68'

Error Length:

0.02'

ErrorCourse:

S9° 22' 52"E

Area:

1515.75 Sq. Ft.

Square area:

1515.747

Perimeter:

360.19

ABANDONMENT LEGAL DESCRIPTIONS AND EXHIBITS

#1	Alley Abandonment Neary Place and Neary Place Plat 2
#5	Alley Abandonment Tract B
#9	7.5 Foot Road Abandonment
#10	Alley Abandonment Western Park Properties Lots 5, 6 and 7
#11	16 Foot Alley Abandonment Western Park Properties
#18	Alley Abandonment Portico Condominium
#19	Alley Abandonment Rose Garden
#20	Alley Abandonment Western Park Properties Lots 9 through 13
#21	Easement for Highway Purposes Abandonment Rose Garden 2



Gookin Engineers, Ltd.

SINCE 1956

W. S. GOOKIN, P.E., L.S., P.H., 1914-1994 W. SCUDDER GOOKIN, P.E., L.S., P.H. EDWARD A. GOOKIN, P.E., L.S. 4203 N Brown Ave Scottsdale, AZ 85251-3990 (480) 947-3741 Fax: (480) 947-0262 civil@gookin.biz

July 24, 2019

To:

Dwayne Haught

City of Scottsdale

Re:

Response to Redline Comments

Southbridge Expansion

Abandonment Legals & Exhibits

#1

Alleyway as part of Neary Place and Neary Place Plat 2 (Book 56, Page 33).

Response:

Revised legal description and exhibit per redfines. Added exception based on

telephone conversation of 7/24/19. Provided closure calculation report.

#5

Alleyway as part of Docket 11447, Page 898 (legal description for this not yet

provided) Alley Abandonment Tract B.

Response:

Submitting new legal description and exhibit per redlines. Provided closure

calculation report.

#9

Alleyway as part of Town of Scottsdale Roads plat (Book 9, Page 85) 7.5 Foot

Road Abandonment.

Response:

Revised legal description and exhibits per redline. Made corrections to footnoted

legend items. Provided closure calculation report.

#10

Alleyway as part of Western Park Properties plat (Book 60, Page 50) Alley

Abandonment.

Response:

Revised legal description and exhibit per redlines. Provided closure calculation

report.

#11

Alleyway as part of Western Park Properties plat (Book 60, Page 50) 16 foot alley

abandonment.

Response: Revised legal description and exhibit per redlines (noted Tract B as part of Neary

Place). Provided closure calculation report.

#18 Alleyway as part of quit claim deed (MCR 2692/13)-Portico site alley

abandonment.

Response: Revised legal description and exhibit per redlines. Provided closure calculation

report.

#19 Alleyway as part of quit claim deed (MCR 2692/13) – Rose Garden site.

Response: Revised legal description and exhibit per redlines (changed Document #1992-

141485 to corrected Document 1992-444054). Provided closure calculation

report.

#20 Alleyway as part of Western Park Properties (Book 60, Page 50) alley

abandonment.

Response: Revised legal description and exhibit per redlines. Established west Goldwater

right of way per ALTA recorded in Book 797, Page 44 by Ron Dry which is along a

curve. Provided closure calculation report.

#21 Alleyway as part of Docket 4267, Page 101 (legal description for this not yet


provided) Easement for Highway Purposes Abandonment Rose Garden 2.

Response: Submitting new legal description and exhibit per redlines. Provided closure

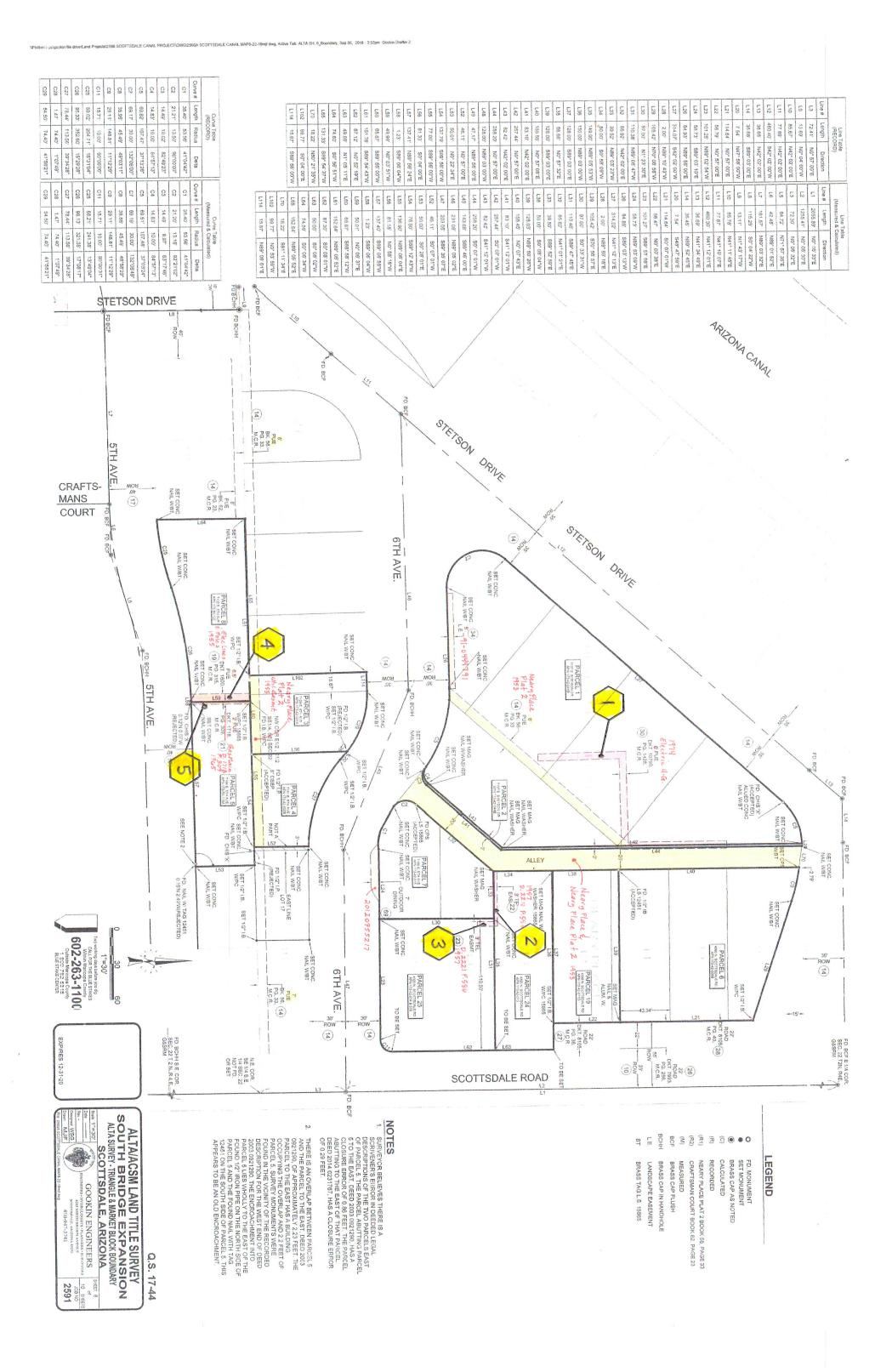
calculation report.

Sincerely,

GOOKIN ENGINEERS, LTD.



Edward Gookin, P.E., L.S.



#1

Legal Description

Alley Abandonment

Neary Place and Neary Place Plat 2

Portions of the Alley of Neary Place Plat, Book 46 of Maps, Page 21 and Neary Place Plat 2, Book 56 of Maps, Page 33 recorded in the County Recorder's office, city of Scottsdale, county of Maricopa, state of Arizona, more particularly described as follows:

The remaining portion of the alley adjoining the South 15 feet of Lot 8 and Lots 9 through 13 of said Neary Place Plat.

and

The remaining portion of the alley adjoining Lots 14 and 15 of said Neary Place Plat 2.

Except a portion of the alley described as follows:

Commencing at the Northwest corner of the South 15 feet of Lot 8 of said Neary Place Plat, and the POINT OF BEGINNING;

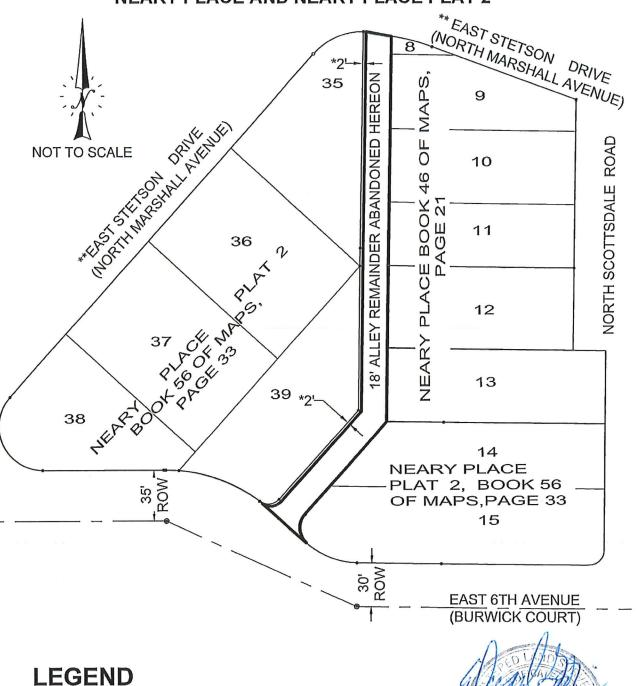
Thence along the west line of said Lot 8 South 00° 57' 00" West 2.79 feet to a point;

Thence North 80° 14' 21" West 18.21 feet, to the Northeast corner of a 2 foot wide portion of an alley abandoned by City of Scottsdale Resolution No. 805 recorded in Docket 9170, Page 857 in said County Recorders office;

Thence South 89° 03' 00" East 18.00 feet to the POINT OF BEGINNING.

Containing 6478 square feet.

EXHIBIT B ALLEY ABANDONMENT NEARY PLACE AND NEARY PLACE PLAT 2



EDWARD GOOKIN

LEGEND

P.O.B. POINT OF BEGINNING (PLATTED STREET NAMES) BOOK 56 OF MAPS, PAGE 33 *2' ABANDONDED BY RESOLUTION #805 DOCKET 9170, PAGE 857 ** EAST STETSON DRIVE ALIGNMENT DOCKET 8919, PAGE 431, AND BOOK 56 OF MAPS, PAGE 33

Alley Abandonment

Neary Place and Neary Place Plat 2

North: 910911.2384' East: 696830.0841'

Segment #1: Line

Course: S42° 02' 00"W Length: 85.93' North: 910847.4134' East: 696772.5486'

Segment #2 : Curve

Length: 21.21' Radius: 13.50'

Delta: 090.0000 (d) Tangent: 13.50' Chord: 19.09' Course: S02° 58' 18"E

Course In: S47° 58' 18"E Course Out: S42° 01' 42"W

RP North: 910838.3752' East: 696782.5766' End North: 910828.3491' East: 696773.5383'

Segment #3: Line

Course: N48° 29' 21"W Length: 40.66' North: 910855.2969' East: 696743.0908'

Segment #4: Curve

Length: 14.86' Radius: 10.00' Delta: 085.1167 (d) Tangent: 9.18' Chord: 13.53' Course: N84° 35' 30"E

Course In: N37° 09' 00"E Course Out: S47° 58' 00"E

RP North: 910863.2675' East: 696749.1299' End North: 910856.5722' East: 696756.5606'

Segment #5 : Line

Course: N42° 02' 00"E Length: 83.10' North: 910918.2952' East: 696812.2013' Segment #6: Line

Course: N00° 57' 00"E Length: 258.25' North: 911176.5097' East: 696816.4830'

Segment #7: Line

Course: S80° 14' 21"E Length: 18.21' North: 911173.4224' East: 696834.4294'

Segment #8: Line

Course: S00° 57' 00"W Length: 262.21' North: 910911.2485' East: 696830.0820'

Perimeter: 784.42' Area: 6478 Sq. Ft.

Error Closure: 0.0103 Course: N11° 56' 49"W

Error North: 0.01010 East: -0.00214

Precision 1: 75823.30

Exception

North: 911176.2019' East: 696834.4778'

Segment #1: Line

Course: S00° 57' 00"W Length: 2.79' North: 911173.4123' East: 696834.4315'

Segment #2: Line

Course: N80° 14' 21"W Length: 18.21' North: 911176.4996' East: 696816.4852'

Segment #3: Line

Course: S89° 03' 00"E Length: 18.00' North: 911176.2011' East: 696834.4827' Perimeter: 39.00' Area: 25 Sq. Ft.

Error Closure: 0.0049 Course: S80° 36' 33"E

Error North: -0.00081 East: 0.00488

Precision 1: 7959.18

49096 LDWARD GOOKIN

Legal Description


Alley Abandonment

Tract B

The Alley described in recorded Docket 11447, Page 898 in the County Recorder's office, city of Scottsdale, county of Maricopa, state of Arizona. More particularly described as follows:

Said alley adjoining the southerly right-of-way of the Arizona Canal and being a portion of Tract B of Neary Place recorded Book 46 of Maps, Page 21 in said County Recorder's office.

Containing 2222 square feet.



Alley Abandonment

Tract B

North: 4227.8920' East: 7211.7561'

Segment #1: Line

Course: S51° 42' 30"W Length: 90.19' East: 7140.9690' North: 4172.0044'

Segment #2: Line

Course: S89° 57' 00"W Length: 32.32' East: 7108.6490' North: 4171.9762'

Segment #3: Line

Course: N51° 42' 30"E Length: 131.91' East: 7212.1808' North: 4253.7162'

Segment #4: Line

Length: 25.83' Course: S0° 57' 00"W North: 4227.8898' East: 7211.7525'

Perimeter: 280.25'

Area: 2222 Sq. Ft.

Error Closure:

Course: S58° 16' 23"W 0.0043

Error North:

East: -0.00362 -0.00224

Precision 1: 65174.42

Legal Description

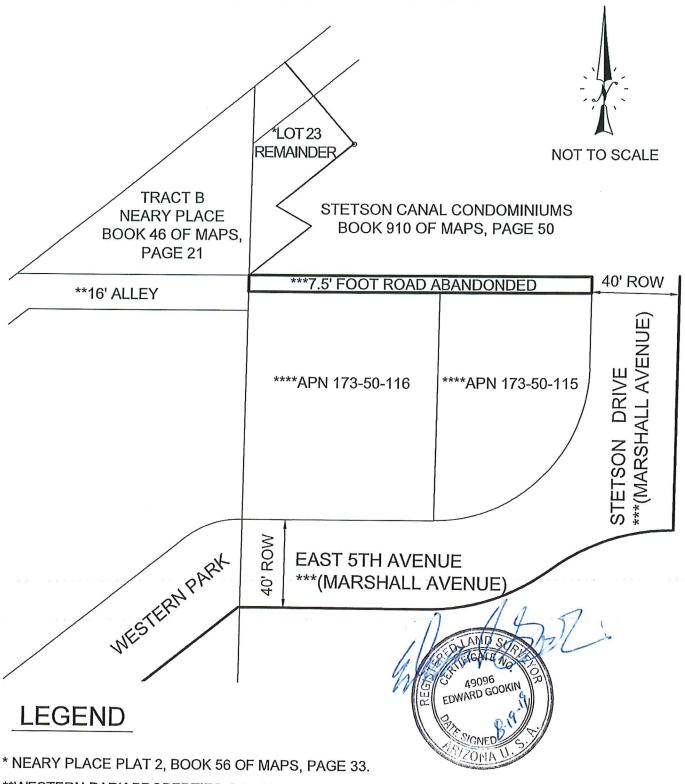
7.5 Foot Road Abandonment

Portion of the Road on the Dedicated Town of Scottsdale Roads Plat, Book 9 of Roads, Page 85 recorded in the County Recorder's office, city of Scottsdale, county of Maricopa, state of Arizona, more particularly described as follows:

The North 7.5 feet of the West 158 feet of the East 198 feet of the West half of the Southeast quarter of the Southeast quarter of Section 22 Township 2 North, Range 4 East of the Gila and Salt River Meridian in said county.

Containing 1185 square feet

EXHIBIT B 7.5' ROAD ABANDONMENT



^{**}WESTERN PARK PROPERTIES, BOOK 60 OF MAPS, PAGE 50

^{***}DEDICATED TOWN OF SCOTTSDALE ROADS, BOOK 9 OF ROADS, PAGE 85.

^{****} DOCUMENT #2017-0071231 SPECIAL WARRANTY DEED

7.5 Foot Road Abandonment

North: 3890.7127' East: 7238.4414'

Segment #1: Line

Course: S89° 57' 01"W Length: 158.00' North: 3890.5756' East: 7080.4415'

Segment #2 : Line

Course: S0° 57' 00"W Length: 7.50' North: 3883.0766' East: 7080.3171'

Segment #3: Line

Course: N89° 57' 01"E Length: 158.00' North: 3883.2137' East: 7238.3170'

Segment #4: Line

Course: N0° 57' 48"E Length: 7.50' North: 3890.7126' East: 7238.4431'

Perimeter: 331.00' Area: 1185 Sq. Ft.

Error Closure: 0.0017 Course: S89° 02' 36"E

Error North: -0.00003 East: 0.00175

Precision 1: 194705.88

#10

EXHIBIT A

LEGAL DESCRIPTION

Alley Abandonment

Western Park Properties

Portion of the alley adjoining Lots 5, 6, and 7 as shown on Western Park Properties plat recorded in Book 60 of Maps, Page 50 in the County Recorder's office, city of Scottsdale, county of Maricopa, state of Arizona. More particularly described as follows:

Commencing at the Northeast corner of said Lot 7 and the POINT OF BEGINNING;

Thence South 51° 48' 30" West 13.02 feet along the north line of said Lot 7 to the right of way line of Goldwater Boulevard that is described in recorded document number 1999-494406;

Thence North 11° 29' 24" East 10.81 feet along said Goldwater Boulevard right of way to a point;

Thence North 51° 56' 43" East a distance of 15.60 feet to a tangent curve concave northwesterly whose radius point bears North 63° 08' 39" West 290.54 feet;

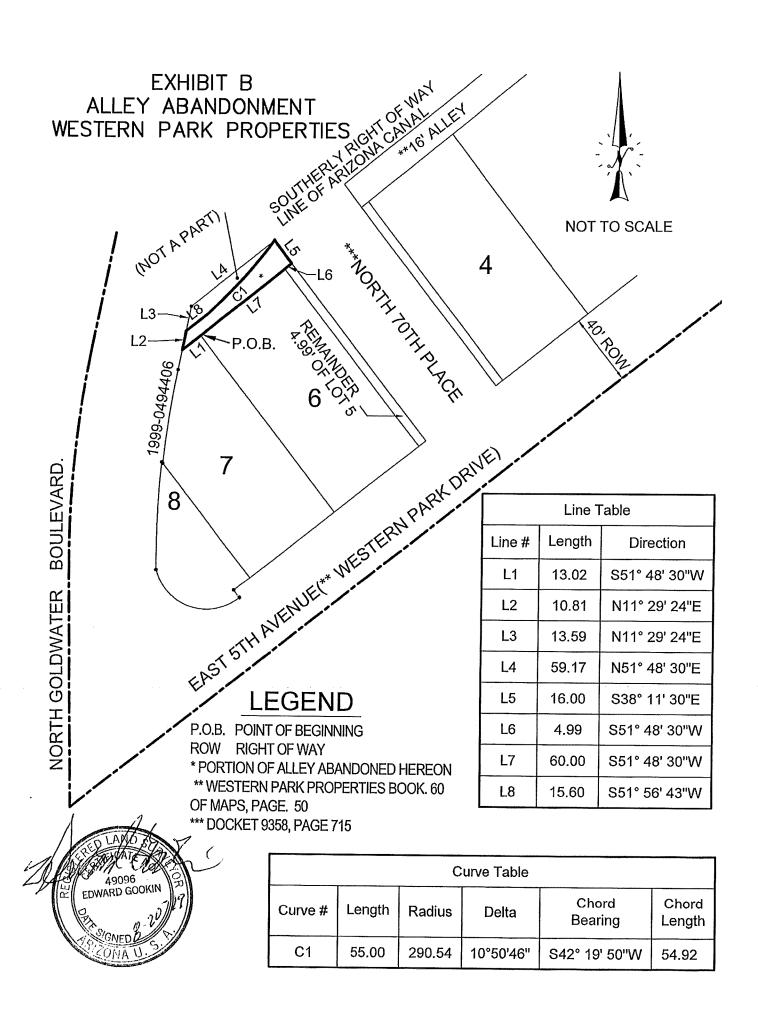
Thence through a central angle of 10° 50' 46" and arc length of 55.00 feet and having a chord bearing of North 42° 19' 50" East, and a chord distance of 54.92 feet, to a point on the southwesterly right of way of North 70th Place as described in recorded docket 9358, page 715 in said County Recorder's office;.

Thence South 38° 11' 30" East 16.00 feet along said 70th Place right of way to a point;

Thence South 51° 48' 30" West 4.99 feet to the northeasterly corner of said Lot 6;

Thence South 51° 48' 30" West 60.00 feet along the northerly line of said Lot 6 to the POINT OF BEGINNING;

Containing 712 square feet.



for

Alley Abandonment

Western Park Properties

North: 4913.5760' East: 6619.2984'

Segment #1: Line

Course: S51° 48' 30"W Length: 13.02' North: 4905.5258' East: 6609.0654'

Segment #2: Line

Course: N11° 29' 24"E Length: 10.81' North: 4916.1192' East: 6611.2187'

Segment #3: Line

Course: N51° 56' 43"E Length: 15.60' North: 4925.7352' East: 6623.5025'

Segment #4: Curve

Length: 55.00' Radius: 290.54'
Delta: 10.8462 (d) Tangent: 27.58'
Chord: 54.92' Course: N42° 19' 50"E

Course In: N42° 14' 46"W Course Out: S53° 05' 33"E

RP North: 5140.8114' East: 6428.1676' End North: 4966.3360' East: 6660.4860'

Segment #5: Line

Course: S38° 11' 30"E Length: 16.00' North: 4953.7609' East: 6670.3787'

Segment #6: Line

Course: S51° 48' 30"W Length: 64.99' North: 4913.5780' East: 6619.3000' Perimeter: 175.42'

Area: 712 Sq. Ft. 0.0025 Course: N39° 12' 15"E Error Closure:

Error North: 0.00197 East: 0.00161

Precision 1: 70136.00

#11

Legal Description

16 Foot Alley Abandonment

Western Park Properties

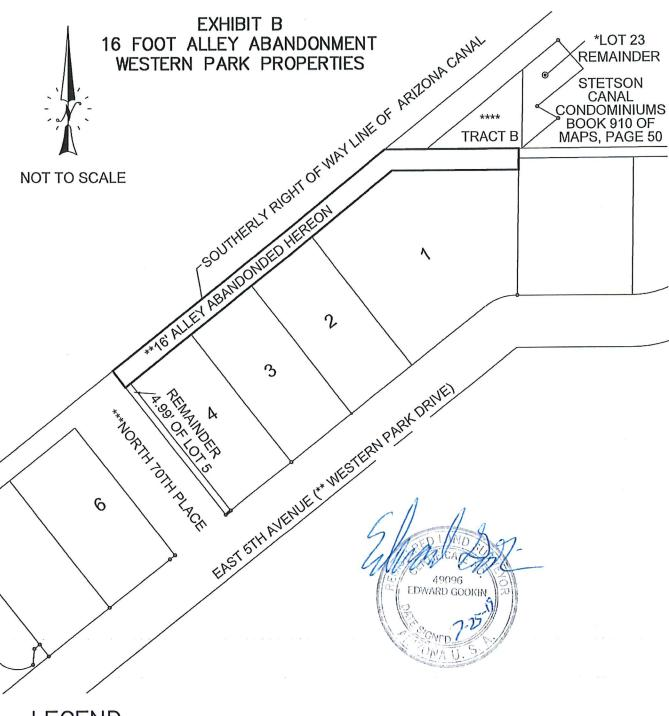
Portion of the alley shown on The Western Park Properties plat Book 60 of Maps, Page 50. Recorded in of the County Recorder's office, city of Scottsdale, county of Maricopa, state of Arizona, more particularly described as follows:

The portion of the 16 foot alley adjoining Lots 1 through 4 as shown on said plat;

and

The portion of the 16 foot alley adjoining Lot 5 as shown on said plat and adjoining the North line of North 70th Place as described in Docket 9358, Page 715 recorded in said County Recorder's office.

Containing 5949 square feet.



LEGEND

- * NEARY PLACE PLAT 2 BOOK 56 OF MAPS, PAGE 33
- ** WESTERN PARK PROPERTIES BOOK. 60 OF MAPS, PAGE 50
- *** DOCKET 9358, PAGE 715
- **** NEARY PLACE BOOK 46 OF MAPS, PAGE 21

for

16 Foot Alley Abandonment

Western Park Properties

49096 EDWARD GOOKI

North: 4435.3202' East: 6089.7021'

Segment #1: Line

Course: S51° 48' 30"W Length: 265.16' North: 4271.3733' East: 5881.3005'

Segment #2: Line

Course: N38° 11' 30"W Length: 16.00' North: 4283.9484' East: 5871.4078'

Segment #3: Line

Course: N51° 48' 30"E Length: 270.71' North: 4451.3268' East: 6084.1714'

Segment #4: Line

Course: S89° 57' 01"E Length: 106.81' North: 4451.2341' East: 6190.9814'

Segment #5: Line

Course: S0° 57' 00"W Length: 7.50' North: 4443.7352' East: 6190.8570'

Segment #6: Line

Course: S0° 57' 00"W Length: 8.50' North: 4435.2363' East: 6190.7161'

Segment #7: Line

Course: N89° 57' 01"W Length: 101.00' North: 4435.3240' East: 6089.7162'

Perimeter: 775.68' Area: 5949 Sq. Ft.

Error Closure: 0.0145 Course: N74° 41' 13"E

49096 EDWARD GOOKIN

Error North: 0.00384 East: 0.01402

Precision 1: 53495.17

Exhibit A

Legal Description

Alley Abandonment


Portico Condominium

Portion of the Alley described in recorded Docket 2692, Page 13 in the County Recorder's office, city of Scottsdale, county of Maricopa, state of Arizona. More particularly described as follows:

The portion of said alley adjoining The Portico, a Condominium recorded in Book 802 of Maps, Page 49 in said County Recorder's office.

EXCEPT the Southwesterly 30 feet of said alley way.

Containing 1190 square feet.



Closure Report Alley Abandonment Portico Condomium

North: 4310.9201' East: 1660.9363'

Segment #1: Line

Course: S38° 11' 30"E Length: 16.00' North: 4298.3450' East: 1670.8290'

Segment #2: Line

Course: S51° 48' 30"W Length: 75.61' North: 4251.5957' East: 1611.4035'

Segment #3: Line

Course: N38° 11' 30"W Length: 16.00' North: 4264.1709' East: 1601.5108'

Segment #4: Line

Course: N51° 48' 30"E Length: 75.61' North: 4310.9201' East: 1660.9363'

Perimeter: 183.22' Area: 1210 Sq. Ft.

Error Closure: 0.0000 Course: N90° 00' 00"W

Error North: 0.00000 East: -0.00000

Precision 1: 183220000.00

Exhibit A

Legal Description

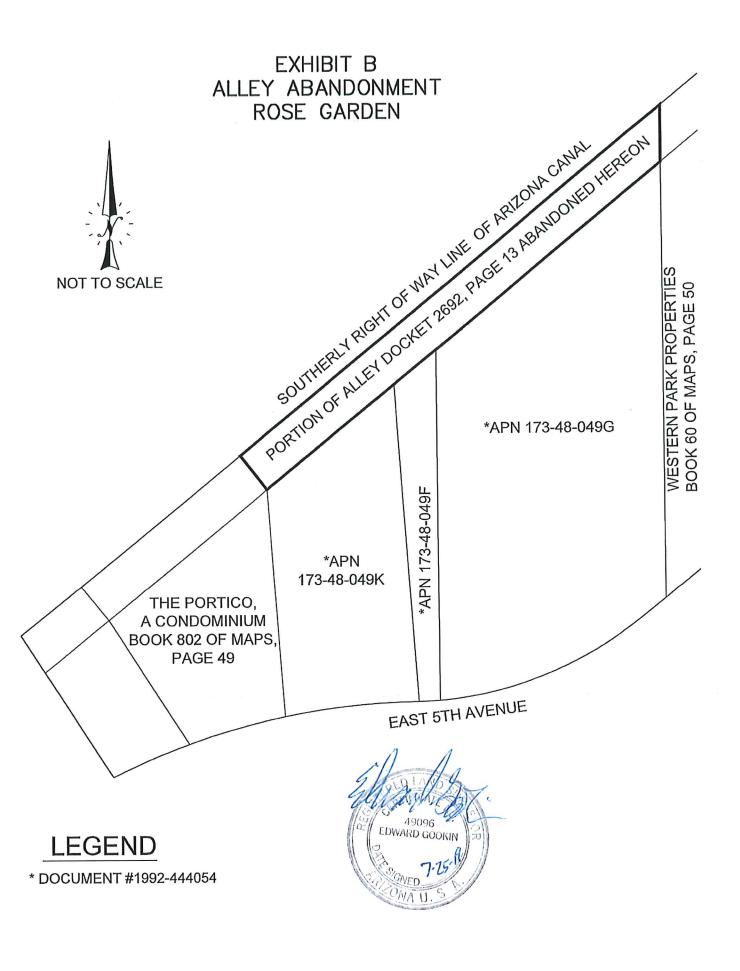
Alley Abandonment

Rose Garden

Portion of the Alley described in recorded Docket 2692, Page 13 in the County Recorder's office, city of Scottsdale, county of Maricopa, state of Arizona. More particularly described as follows:

The portion of said alley adjoining the property described in recorded document number 1992-444054 in said County Recorder's office.

Containing 3106 square feet.



Closure Report Alley Abandonment Rose Garden

49096 EDWARD GOOKIN

North: 4174.1758' East: 1846.9389'

Segment #1: Line

Course: S51° 48' 30"W Length: 187.75' North: 4058.0910' East: 1699.3774'

Segment #2: Line

Course: N38° 11' 30"W Length: 16.00' North: 4070.6662' East: 1689.4847'

Segment #3: Line

Course: N51° 48' 30"E Length: 200.56' North: 4194.6712' East: 1847.1142'

Segment #4: Line

Course: S0° 30' 00"W Length: 20.50' North: 4174.1720' East: 1846.9353'

Perimeter: 424.80' Area: 3106 Sq. Ft.

Error Closure: 0.0052 Course: S44° 12' 06"W

Error North: -0.00372 East: -0.00362

Precision 1: 81694.23

#20

Exhibit A

Legal Description

Alley Abandonment

Western Park Properties

Portion of the alley adjoining Lots 9 through 13 as shown on Western Park Properties plat recorded in Book 60 of Maps, Page 50 in the County Recorder's office, city of Scottsdale, county of Maricopa, state of Arizona. More particularly described as follows:

The alley adjoining said Lots 9 through 13 and adjoining the westerly right of way of North Goldwater Boulevard as shown on the ALTA/ACSM Land Title Survey recorded in Book 797 of Maps, Page 44 in said County Recorder's office.

EXCEPT, the following described portion:

Commencing from the northwest corner of said Western Park Properties plat;

Thence North 51°48'30" East 192.48 feet along the southeasterly right of way of the Arizona Canal to the POINT OF BEGINNING;

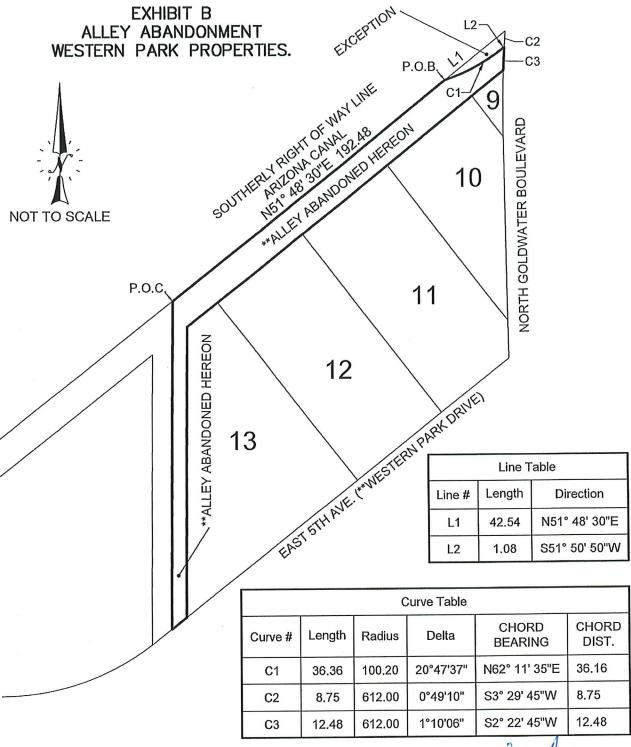
Thence North 51°48'30" East 42.54 feet along said Arizona Canal right of way to a point on the said westerly right of way of North Goldwater Boulevard and the beginning of a non-tangent curve concave to the east, the center of which bears South 86° 54' 50" east and having a radius of 612.00 feet.

Thence southerly along said North Goldwater Boulevard right of way along said curve to the left through a central angle of 0° 49' 10" a distance of 8.75 feet and having a chord bearing of South 03°29'45" West, and a chord distance of 8.75 feet;

Thence South 51° 50' 50" West 1.08 feet to a point on a non-tangent curve concave to the northwest, the center of which bears North 38° 49' 08" West and having a radius of 100.20 feet;

Thence along said curve to the right through a central angle of 20°47'37"a distance of 36.36 feet and having a chord bearing of South 62°11'35" West, and a chord distance of 36.16 feet; to a point on said Arizona Canal right of way and being the POINT OF BEGINNING.

Containing 4831 square feet.



LEGEND

P.O.C. POINT OF COMMENCEMENT

P.O.B. POINT OF BEGINNING

** WESTERN PARK PROPERTIES, BOOK 60 OF MAPS, PAGE 50, M.C.R.



Closure Report

Alley Abandonment

Western Park Properties

Point of Beginning

North:

5609.2706

East:

1460.0255'

Segment #1: Curve

Curve Course:

Counter-clockwise

Radius:

100.20'

Arc length:

36.36'

Delta angle:

[20°47'26"]

Tangent:

[18.38']

Chord Course:

N62°11'35"E

Chord angle:

[-117°48'25"]

Deflection angle:

[62°11'35"]

Chord Length:

36.16'

North:

5626.1391'

East:

1492.0099'

Segment #2: Curve

Curve Course:

Counter-clockwise

Radius:

612.00'

Arc length:

12.48'

Delta angle:

[1°10'06"]

Tangent:

[6.24']

Chord Course:

S2°22'45"W

Chord angle:

[-49°25'07"]

Deflection angle:

[130°34'53"]

Chord Length:

12.48'

North:

5613.6698'

East:

1491.4919'

Segment #3: Line

Course:

S51°48'30"W

Length:

222.50'

EDWARD GOOKIN

North:

5476.0994'

East:

1316.6187'

Segment #4: Line

Course:

S0°30'00"W

Length:

159.01'

North:

5317.0954'

East:

1315.2311'

Segment # 5: Line

Course:

S51°48'30"W

Length:

10.25'

North:

5310.7579'

East:

1307.1751'

Segment #6: Line

Course:

N0°30'00"E

Length:

179.37'

North:

5490.1211'

East:

1308.7404'

Segment #7: Line

Course:

N51°48'30"E

Length:

192.48'

North:

5609.1303'

East:

1460.0195'

Closure Summary

Precision, 1 part in: 5785.27'

Error Length:

0.14'

Error Course:

S2°28'48"W

Area:

4808 Sq. Ft.

Square area:

4808.145

Perimeter:

812.45'

A9096
EDWARD GOOKIN

#21

Exhibit A

Legal Description

Easement for Highway Purposes Abandonment

Rose Garden 2

The Easement for Highway Purposes described in recorded Docket 4267, Page 101 in the County Recorder's office, city of Scottsdale, county of Maricopa, state of Arizona. More particularly described as follows:

Said Easement for Highway Purposes being a portion of the property described in recorded document number 1992-444054 in said County Recorder's office.

Containing 1516 square feet.



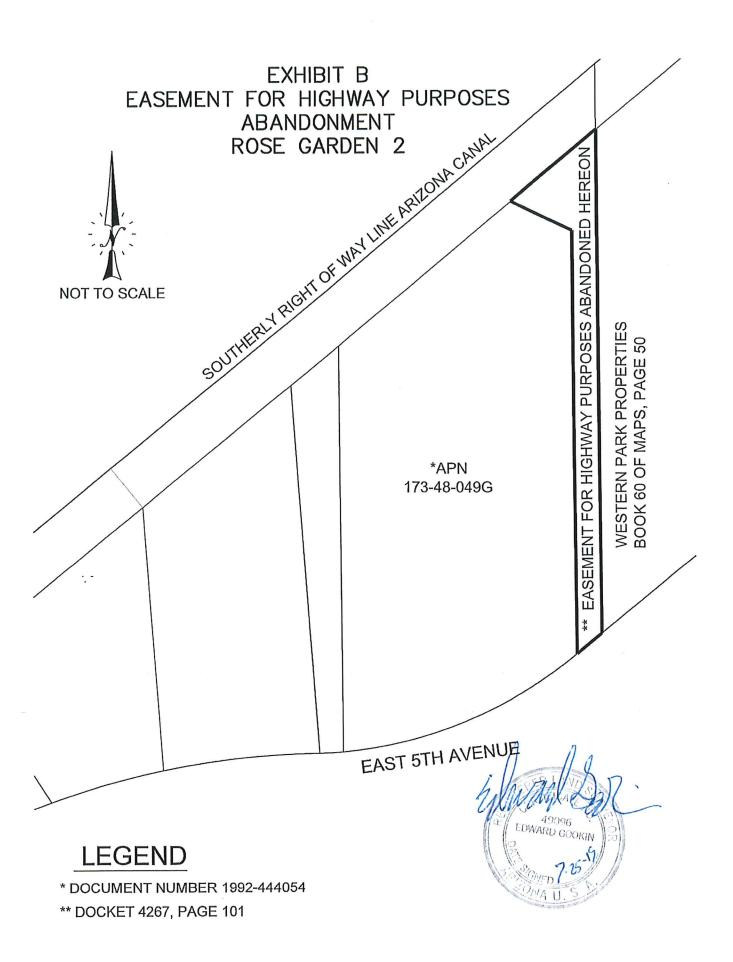


Exhibit A

Closure Report

Easement for Highway Purposes Abandonment

Rose Garden 2

Point of Beginning

Northing:

3275.7179'

Easting:

1749.8122'

Segment #1: Line

Course:

N0° 30' 00"E

Length:

159.01'

Northing:

3434.7219'

Easting:

1751.1999'

Segment #2: Line

Course:

S51° 48' 30"W

Length:

35.25'

Northing:

3412.9270'

Easting:

1723.4952'

Segment #3: Line

Course:

S63° 51' 00"E

Length:

21.65'

Northing:

3403.3854

Easting:

1742.9292'

Segment #4: Line

Course:

S0° 30' 00"W

Length:

134.03'

Northing:

3269.3605'

Easting:

1741.7596'

Segment #5: Line

Course:

N51° 48' 30"E

Length:

10.25'

Northing:

3275.6980'

Easting:

1749.8155'

Closure Summary:

Precision, 1 part in: 17813.68'

Error Length:

0.02'

ErrorCourse:

S9° 22' 52"E

Area: Square area: 1515.75 Sq. Ft.

1515.747

Perimeter:

360.19'

Exhibit A Legal Description Alley Abandonment Rose Garden

Portion of the Alley described in recorded Docket 2692, Page 13 in the County Recorder's office, city of Scottsdale, county of Maricopa, state of Arizona. More particularly described as follows:

The portion of said alley adjoining the property described in recorded document number 1992-444054 in said County Recorder's office.

Containing 3106 square feet.

provide a working sheet for the area calculation and closure calcs

EXHIBIT A LEGAL DESCRIPTION 16 FOOT ALLEY ABANDONMENT PORTION OF DOCKET 2692, PAGE 13 AT ROSE GARDEN

That part of the Quit Claim Deed recorded in Docket 2692, Page 13, records of Maricopa County Arizona, described as follows.

That part of the Southeast Quarter of Section Twenty-Two (22), Town hip Two (2) North, Range Four (4) East of the G&SRM, described as follows;

BEGINNING at the Northwest most corner of Western Pack Properties as recorded in Book 60, Page 50 records of Maricopa County, Arizona:

Thence South 0° 30' 0" West a distance of 20 feet to a point;

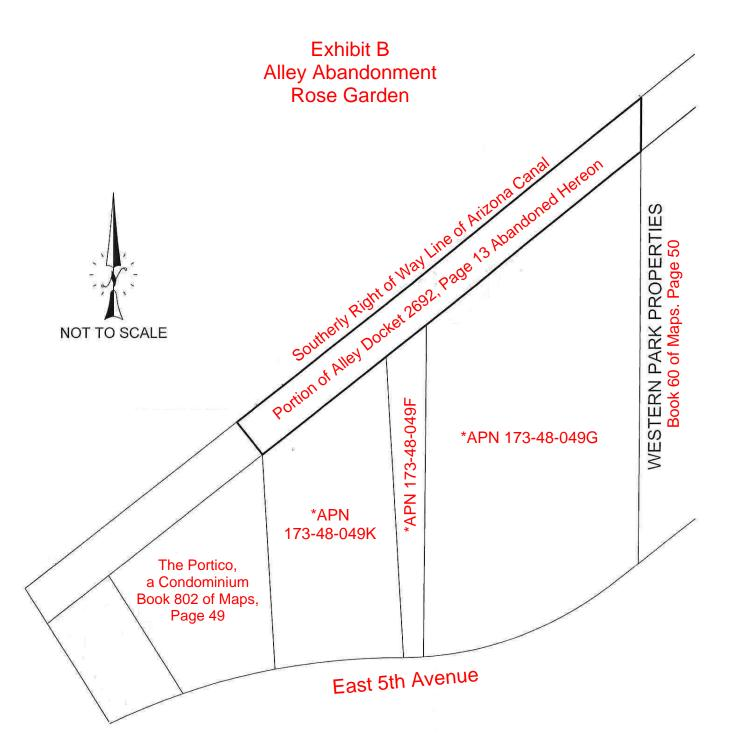
Thence South 51° 48' 30" West 16.00 feet distant from and parallel with the Southeasterly right of way line of the Arizona Canal, a distance of 187.69 feet to a point on the east line of the Portico Condominium according to the plat recorded in Book 82 of Maps, Page 49, Maricopa County Records;

Thence North 38° 11' 28' West a distance of 16.00 feet to a point on the Southeasterly right of way line of said Arizona Caral;

Thence Nova 51° 48' 30" East a distance 200.53 feet to the POINT OF BEGINNING.

Said parcel contains 3,106 S.F. or 0.07 acres more or less.





LEGEND

* Document # 1992-141485



Land Survey Review By:
Dwayne Haught

Phone: (480) 312-2723

e-mail: dhaught@scottsdaleaz.gov Review Cycle: 1 Date:04/03/2019

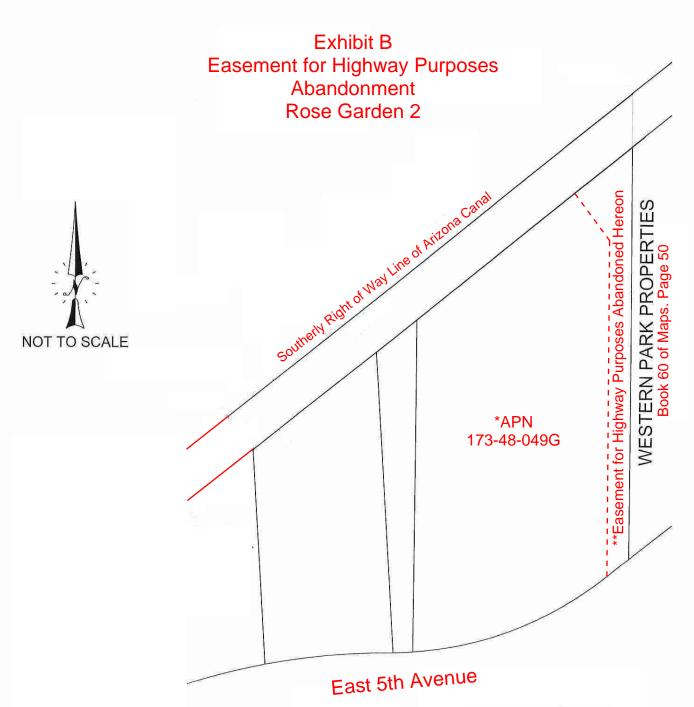
Exhibit A Legal Description Easement for Highway Purposes Abandonment Rose Garden 2

The Easement for Highway Purposes described in recorded Docket 4267, Page 101 in the County Recorder's office, city of Scottsdale, county of Maricopa, state of Arizona. More particularly described as follows:

Said Easement for Highway Purposes being a portion of the property described in recorded document number 1992-444054 in said County Recorder's office.

Containing ???? square feet.

provide a working sheet for the area calculation and closure calcs



LEGEND

- * Document Number 1992-444054
- ** Docket 4267, Page 101



Exhibit A
Legal Description
Alley Abandonment
Tract B

Land Survey Review By:
Dwayne Haught
Phone: (480) 312-2723

e-mail: dhaught@scottsdaleaz.gov

Review Cycle: 1 Date:04/03/2019

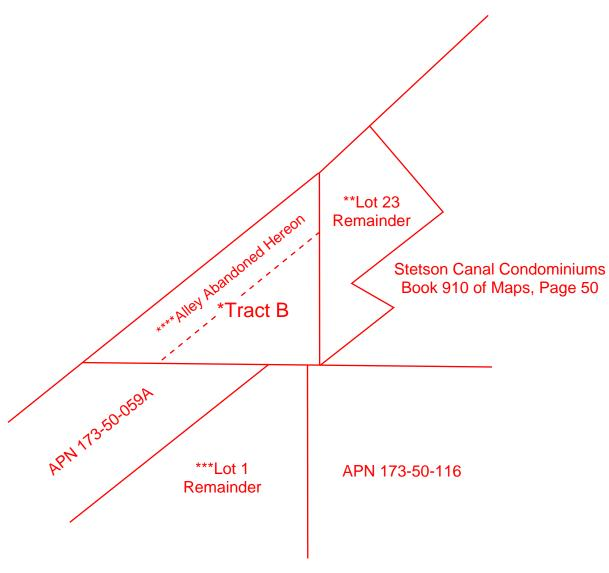
The Alley described in recorded Docket 11447, Page 898 in the County Recorder's office, city of Scottsdale, county of Maricopa, state of Arizona. More particularly described as follows:

Said alley adjoining the southerly right-of-way of the Arizona Canal and being a portion of Tract B of Neary Place recorded Book 46 of Maps, Page 21 in said County Recorder's office.

Containing ???? square feet.

provide a working sheet for the area calculation and closure calcs

Exhibit B Alley Abandonment Tract B



- * Neary Place Book 46 of Maps, Page 21
- ** Neary Place Plat 2 Book 56 of Maps, Page 33
- *** Western Park Properties, Book 60 of Maps, Page 50
- **** Alley Docket 11447, Page 898

Exhibit A Legal Description Alley Abandonment Neary Place and Neary Place Plat 2

Land Survey Review By:
Dwayne Haught
Phone: (480) 312-2723
e-mail: dhaught@scottsdaleaz.gov

Review Cycle: 1 Date:03/28/2019

2

Portions of the Alley of Neary Place Plat, Book 46 of Maps, Page 21 and Neary Place Plat 2, Book 56 of Maps, Page 33 recorded in the County Recorder's office, city of Scottsdale, county of Maricopa, state of Arizona, more particularly described as follows:

The remaining portion of the alley adjoining the South 15 feet of Lot 8 and Lots 9 through 13 of said Neary Place Plat.

and

The remaining portion of the alley adjoining Lots 14 and 15 of said Neary Place Plat 2.

Containing 1789 square feet, more or less.

provide a working sheet that has the area value calculations with a closure calc

EXHIBIT A LEGAL DESCRIPTION NEARY PLACE PLAT 2 ALLEY ABANDONMENT

A portion of Neary Place Plat 2 as recorded in Book 56, Page 33 of Maps, records of Maricopa County, Arizona, described as follows:

Commencing at the Southwest corner of Lot 13 of Neary Place as recorded in Book 46, Page 21 of Maps, Maricopa Count), Recorder's Office, said corner being the POINT OF BEGINNING;

Thence bearing South 42° 02' 00" West along the West line of Lots 14, and 15 of said Neary Place Plat 2, a distance of 85.92 feet to a point on a tangent curve concave northeasterly, whose radius point bears South 47° 58' 00" East a distance of 13.50 feet, continuing along said curve through a central angle of 90° 0' 00" and a distance of 21.21 feet to a point on the North Right of Way line of 6th Avenue and a corner of Lot 15 of said Neary Place Plat 2;

Thence North 48° 32' 56" West a distance of 42.62 feet along said North Right of Way of 6th Avenue to a point on a curve concave northwesterly, whose radius point bears North 36° 59' 13" East a distance of 10.00 feet, continuing along said curve through a central angle of 84° 57' 13" and a distance of 14.83 feet along the East line of the abandonment recorded in Docket 9170, Page 857, Maricopa County Recorder's Office;

Thence northeasterly along said East line of abandonment North 42° 02' 00" East a distance of 82.35 feet to a point;

Thence northerly North 0° 57' 9' East along said East line of abandonment a distance of 257.50 feet to a point on the South Right of Way line of East Stetson Drive;

Thence South 89° 03' 07' East a distance of 2.0 feet to a point on the South Right of Way of East Stetson Drive;

Thence South 86 21' 48" East a distance of 18.22 feet to a point on the South Right of Way of East Stetson Drive and the West line of Lot 8 of said Neary Place, which is also the East line of the alley to be abandozed;

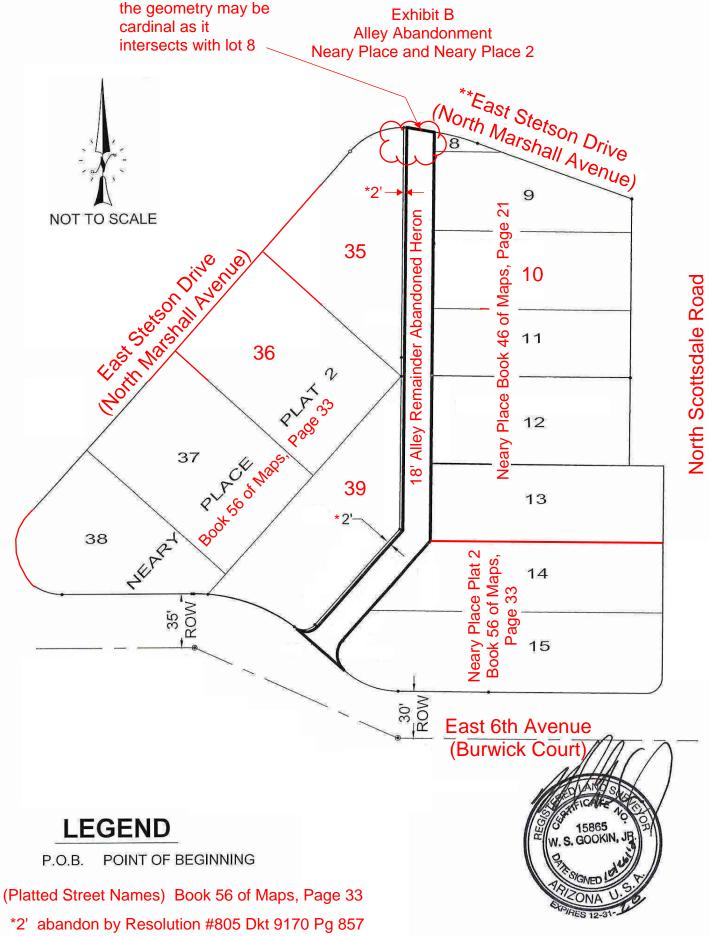
Thence southerly bearing South 0° 57' 0" West along the West lines of Lots 8, 9,10,11,12, and 13 a distance of 262.39 feet to the southwest corner of Lot 13 of said Neary Place and the OINT OF BEGINNING.

Except the portion of land as abandoned in Docket 9170, Page 857, Maricop. County Recorder's Office, described as follows:

the West two (2) feet of the existing alley abutting the East side of lots 35, 36, and 37, Neary Place Plat II, a subdivision recorded h. Book 56 of Maps, Page 33 in the Markopa County Recorder's Office, said alley located West of Scottsday Road between 6th Avenue and Stetson Drive.

Said parcel contains 1,789 S.F. or 0.01 acres more or less





**East Stetson Drive alignment Dkt 8919 Pg 431 & Book 56 of Maps, Page 33

Exhibit A Legal Description Alley Abandonment Portico Condominium

Portion of the Alley described in recorded Docket 2692, Page 13 in the County Recorder's office, city of Scottsdale, county of Maricopa, state of Arizona. More particularly described as follows:

The portion of said alley adjoining The Portico, a Condominium recorded in Book 802 of Maps, Page 49 in said County Recorder's office.

Containing 1212 square feet.

provide a working sheet for the area calculation and closure calcs

EXHIBIT A LEGAL DESCRIPTION 16 FOOT ALLEY ABANDONMENT PORTION OF DOCKET 2692, PAGE 13 AT PORTICO CONDOMINIUM

That part of the Quit Claim Deed recorded in Docket 2692, Page 13, records of Maricopa County, Arizona, described as follows:

That part of the Southeast IM of Section 22 T 2 N, R 4 E of the G&SRM described as follows:

COMMENCING at the Northwest most corner of Western Park Properties as recorded in Book 60, Page 50, records of Maricopa County, Arizona;

Thence Southwesterly along the Southeastern right of vay line of the Arizona Canal, South 51° 48' 30" West a distance of 200.56 feet to the POINT OF REGINNING;

Thence South 38° 11' 30" East a distance of 16.00 feet to the northeast corner of the Portico Condominium as recorded in Book 82, Page 49, Maricopa County Recorder's Office;

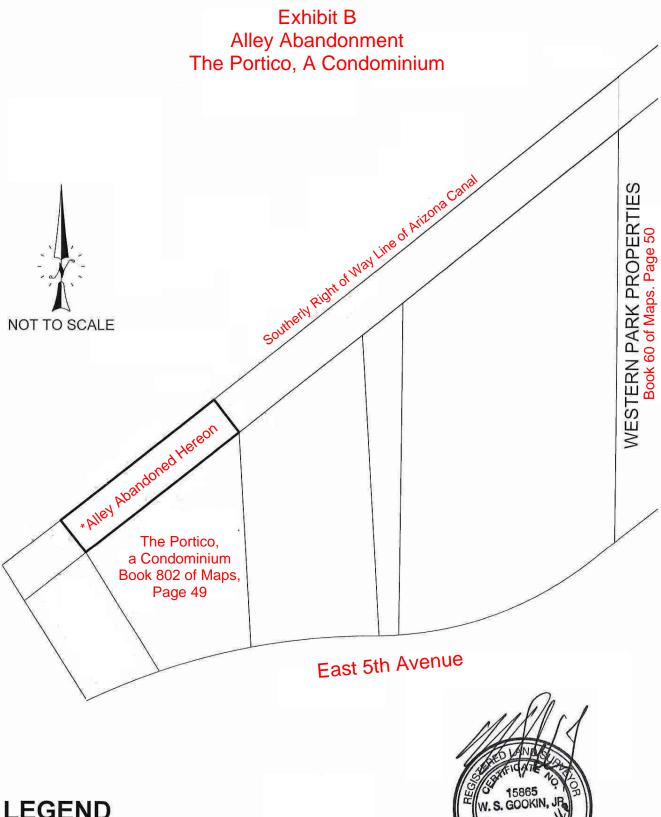
Thence South 51° 48' 30" West along the northwesterly line of said Portico Condominium and being parallel to and 16.00 feet distant from the southeasterly line of said Acizona Canal right of way a distance of 75.79 feet to the Northwest corner of said Portico Condominium;

Thence North 38° 11'50" West a distance of 16.00 feet to a point on the southersterly right of way line of said Arizona Canal;

Thence North 51° 48' 30" East along the southeasterly right of way line of said Arizona Canal, a distance of 75.79 feet to the POINT OF BEGINNING;

Said parcel contains 1,212 S.F. or 0.03 acres more or less.





LEGEND

* Docket 2692, Page 13

Exhibit A
Legal Description
16 Foot Alley Abandonment
Western Park Properties

Land Survey Review By:
Dwayne Haught
Phone: (480) 312-2723
e-mail: dhaught@scottsdaleaz.gov

e-mail: dnaught@scottsdaleaz.gov

Review Cycle: 1 Date:03/29/2019

Portion of the alley shown on The Western Park Properties plat Book 60 of Maps, Page 50 recorded in the County Recorder's office, city of Scottsdale, county of Maricopa, state of Arizona, more particularly described as follows:

The portion of the 16 foot alley adjoining Lots 1 through 4 as shown on said plat;

and

The portion of the 16 foot alley adjoining Lot 5 as shown on said plat and adjoining the North line of North 70th Place as described in Docket 9358, Page 715 recorded in said County Recorder's office.

Containing 5948 square feet.

provide a working sheet that has the area value calculations with a closure calc

EXHIBIT A LEGAL DESCRIPTION 16 FOOT ALLEY ABANDONMENT

A portion of a 16 foot levy defined by Book 60 of Maps, Page 50, records of Maricopa County, Arizona, described As follows;

Commencing at the Northeasterly most corner of Western Park Properties as described in Book 60, Page 50 of maps, records of Maricopa County, Arizona, and the POINT OF BEGINNING;

Thence South 0° 57' 00" West a distance of 16.0 feet to a point;

Thence South 89° 57' 01' West a distance of 100 / Feet to a point;

Thence South 51° 48' 30" West a distance of 265.18 feet to a point;

Thence North 37° 57' 26" West a distance of 16.00 feet to a point on the southerly right of way of the Arizona Canal as shown on Western Park Properties in Book 60, Page 50, Maricopa County Recorder's Office;

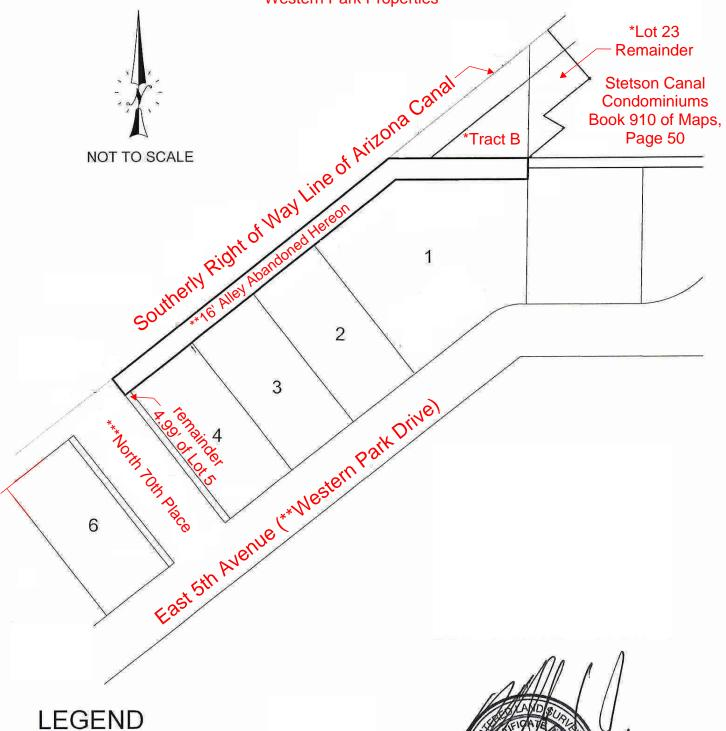
Thence North 51° 48' 30" East along the southerly right of way of said Arizona Canal, a distance of 270.64 feet to a corner of said Western Park Properties;

Thence North 89° 57' 01' East a distance of 106.81 feet to the POINT OF BEGINNING.

Said parcel contains 5,948 S.F. or 0.14 acres more or less.



Exhibit B **Legal Description** 16 Foot Alley Abandonment Western Park Properties



P.O.B. POINT OF BEGINNING

- * Neary Place 2, Book 56 of Maps, Page 33
- ** Western Park Properties, Book 60 of Maps, Page 50
- *** Docket 9358, Page 715



EXHIBIT A LEGAL DESCRIPTION Alley Abandonment Western Park Properties

Land Survey Review By:
Dwayne Haught
Phone: (480) 312-2723

e-mail: dhaught@scottsdaleaz.gov

Review Cycle: 1 Date:03/29/2019

Portion of the alley adjoining Lots 5, 6, and 7 as shown on Western Park Properties plat recorded in Book 60 of Maps, Page 50 in the County Recorder's office, city of Scottsdale, county of Marcopa, state of Arizona. More particularily described as follows:

Commencing at the Northeast corner of said Lot 7 of Western Park Properties and the POINT OF BEGINNING;

Thence South 51°48'30" West 13.02 feet along the north line of said Lot 7 to the right of way line of Goldwater Boulevard that is described in recorded document number 1999-494406

Thence North 11° 29' 24" East a distance of 10.81 feet along said Goldwater Boulevard right of way to a point;

Thence North 51° 56" 43' East a distance of 15.60 feet to a tangent curve concave northwesterly whose radius point bears North 63° 08' 49" West, a distance of 290.56 feet;

Thence through a central angle of 10°50'53" and arc length of 55.01 feet to a point on the southwesterly right of way of North 70th Place as described in recorded docket 9358, page 715 in said County Recorder's office;

Thence South 38° 11' 30" East a distance of 16.00 feet along said 70th Place right of way to a point;

Thence South 51°48'30" West 4.99 feet to the northeasterly corner of said Lot 6;

Thence South 51°48'30" West 60.00 feet along the northerly line of said Lot 6 to the POINT OF BEGINNING:

Containing 992 square feet.



provide a working sheet for the area calculation and closure calcs

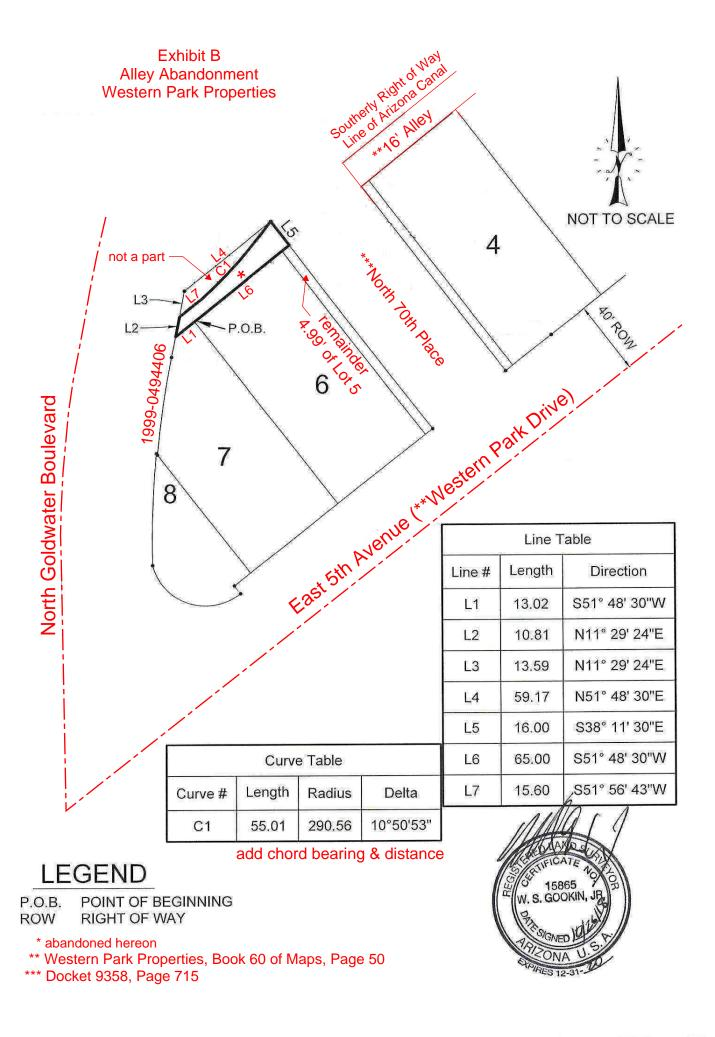


Exhibit A Legal Description Alley Abandonment Western Park Properties

Land Survey Review By: Dwayne Haught Phone: (480) 312-2723

e-mail: dhaught@scottsdaleaz.gov Review Cycle: 1 Date:03/31/2019

Portion of the alley adjoining Lots 9 through 13 as shown on Western Park Properties plat recorded in Book 60 of Maps, Page 50 in the County Recorder's office, city of Scottsdale, county of Maricopa, state of Arizona. More particularly described as follows:

The alley adjoining said Lots 9 through 13 and adjoining the westerly right of way of North Goldwater Boulevard as shown on the ALTA/ACSM Land Title Survey recorded in Book 797 of Maps, Page 44 in said County Recorder's office.

EXCEPT, the following described portion:

Commencing from the northwest corner of said Western Park Properties plat;

Thence North 51°48'30" East 192.48 feet along the southeasterly right of way of the Arizona Canal to the POINT OF BEGINNING;

Thence North 51°48'30" East 42.35 feet along said Arizona Canal right of way to a point on the said westerly right of way of North Goldwater Boulevard and being on a non-tangent curve concave to the east having a radius of 612.00 feet and to which point a radial line bears North ??°??'??" West:

Thence along said North Goldwater Boulevard southerly along said curve to the left through a central angle of ??°??'??" an arc length of ??.?? feet to a point on a non-tangent curve concave to the northwest having a radius of 100.20 feet and to which a radial line bears North ??°??'??" West:

Thence along said curve to the right through a central angle of 20°47"37"an arc length of 36.36 feet to a point on said Arizona Canal right of way and being the POINT OF BEGINNING.

Containing 4839 square feet.

provide a working sheet that has the area value calculations with a closure calc

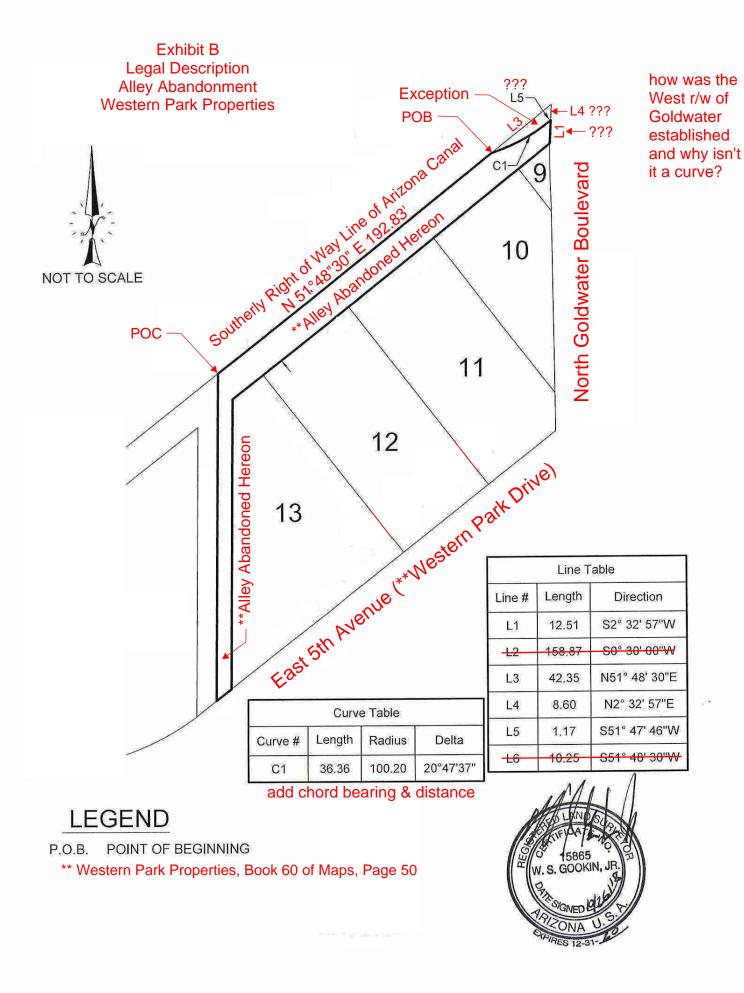


EXHIBIT A LEGAL DESCRIPTION PARTIAL ALLEY ABANDONMENT AT WESTERN PARK PROPERTIES

A portion of Western Park Properties, a subdivision of part of the Southeast 1/4 of Section 22 T 2 N, R 4 E, G&SRM, recorded in Book 60, Page 50 of Maps, records of Maricora County, Arizona, described as follows:

Commencing at the Northwest corner of said Western Park Properties and the POINT OF BEGINNING;

Thence Northeasterly along the southeasterly right of way line of the Arizona Canal as described in Book 60, Page 50, Maricopa County Recorder's Office, bearing North 51° 48' 30" East a distance of 192.48 feet to a point on a non-tangent surve concave northerly the radius point for said curve bears North 17° 24' 37" West a distance of 100.20 feet;

Thence continuing along said curve through a central argle of 20° 47' 37", a distance of 36.36 feet to a point;

Thence North 51° 47′ 46" East a distance of 1.17 feet to a point on the West right of way of Goldwater Boulevard;

Thence South 02° 32' 57" West a distance of 12.51 feet, along said Goldwater Boulevard right of way to a point on the north line of Lot 9 of said Western Park Properties.

Thence South 51° 48' 30" West parallel to and 16 feet distant from the southeasterly right of way line of the Arizona Canal, a distance of 223.62 feet to a point on the north line of Lot 13 of said Western Park Properties;

Thence South 0° 30′ 00" West a distance of 158.87 feet to a point on the north right of way line of 5th Avenue (formerly known as Western Park Drive);

Thence South 51° 48' 30" West a distance of 10.25 feet to a point on the west line of said Western Park Properties

There North 0° 30' 00" East a distance of 179.37 feet to the POINT OF BEGINNING.

said parcel contains 4,839 S.F. or 0.11 acres more or less.



Exhibit A Legal Description 7.5 Foot Road Abandonment

Land Survey Review By:
Dwayne Haught
Phone: (480) 312-2723
e-mail: dhaught@scottsdaleaz.gov
Review Cycle: 1 Date:03/28/2019

Portion of the Road on the Dedicated Town of Scottsdale Roads Plat, Book 9 of Roads, Page 85 recorded in the County Recorder's office, city of Scottsdale, county of Maricopa, state of Arizona, more particularly described as follows:

The North 7.5 feet of the West 158 feet of the East 198 feet of the West half of the Southeast quarter of the Southeast quarter of Section 22 Township 2 North, Range 4 East of the Gila and Salt River Meridian in said county.

Containing 1184 square feet

provide a working sheet for the area calculation and closure calcs

EXHIBIT A LEGAL DESCRIPTION 7.5 FOOT ROADWAY ABANDONMENT

Aportion of roadway as defined by Book 9 of Maps, Page 85, records of Maricopa County, Arizota, described as follows;

Commencing at the Northwest corner of the East 198.00 feet of the West 1/2 of the SE 1/4 of the SE 1/4 of Section 22, T 2 N, R 4 E of the G&SRM, said corner is also the Northesterly most corner of Western Park Properties as described in Book 60, Page 50 of Maps, records of Maricopa County, Arizona and the POINT OF BECINNING;

Thence North 89° 57' 01' East a distance of 158.00 feet to a point on the West right of way of Stetson Drive;

Thence South 0° 57' 48" West a distance of 7.5 feet along said westerly right of way of Stetson Drive to a point;

Thence South 89° 57' 01' West a distance of 157.99 feet to a point;

Thence North 0° 57′ 50″ East on the east line of said Western Park Properties a distance of 7.5 feet to the POINT OF BEGINNING.

Said pacel contains 1,184 S.F. or 0.03 acres more or less.



