

Application

Narrative

**Cash Transmittal** 

**Development Standards** 



### Capital Project Management 7447 E. Indian School Road, Suite 205 Scottsdale, Arizona 85251

Web: www.scottsdaleaz.gov/construction

Phone: 480-312-2522 Fax: 480-312-7971

November 23, 2020

**Reference**: 601-PA-2020 – Application Narrative for Development Review Board Submittal

The Parks and Recreation Division would like to submit a Development Application for development of the property at 9390 East Bell Road, assessor's parcel number 215-07-023D.

The proposed improvements will include lighted sports fields, maintenance/restroom buildings, drainage improvements, parking lots, sidewalks, and traffic improvements. This parcel will meet the increased demand for sports fields in the community as well as create the ability for Scottsdale to host larger tournaments and increase revenue. The fields may be used for parking for special events to replace temporary parking lots on Arizona State Land that will become unavailable as the land is sold.

On Wednesday, August 19, 2020, the project team hosted a ballfield lighting demonstration at the Scottsdale Sports Complex at 8:30 p.m. About 20 citizens were present as the new LED lighting technology was broadcast. The energy efficient LED lighting technology was demonstrated to be excellent at controlling glare and light from trespassing onto adjacent property. Two virtual public outreach meetings were also held; one in August and one in October 2020.

Development on the property is subject to the requirements of Scottsdale Revised Code, Chapter 46, Article VI, Protection of Archaeological Resources, Section 46-134 – Discoveries of archaeological resources during construction.

Criteria from Section 1.904 of the Zoning Ordinance:

A.1 **Criterion:** The design and theme has consistency with the design and character components of the applicable guidelines, development standards, DS & PM, master plans, character plan and general plan.

**Response:** Development has been coordinated with various City of Scottsdale departments and shareholders to ensure adherence to the guidelines and standards as required.

A.2.a **Criterion:** Promote a desirable relationship of structures to one another, to open spaces and topography, both onsite and surrounding neighborhood.



### Capital Project Management 7447 E. Indian School Road, Suite 205 Scottsdale, Arizona 85251

Web: www.scottsdaleaz.gov/construction Fax

Phone: 480-312-2522 Fax: 480-312-7971

**Response:** The elements selected were chosen to match the surrounding environment and buildings already established in the neighborhood.

A.2.b **Criterion:** Avoid excessive variety and monotonous repetition.

**Response:** The project architect for this design considered similar existing buildings that they have designed in the City of Scottsdale as inspiration for this development.

A.2.c **Criterion:** Recognize the unique climatic and other environmental factors of this region to respond to the Sonoran Desert environmental.

**Response:** Submittal shows the materials proposed with pictures of the desert landscape in the background to show why these colors were selected.

A.2.d **Criterion:** Conform to the recommendations and guidelines in the Environmentally Sensitive Lands ESL Ordinance.

**Response:** The recommendations of the ESL Ordinance were carefully considered in this design.

A.2.e **Criterion:** Incorporate unique or characteristic architectural features, including building height, size, shape, color, texture, setback or architectural details in the Historic Property Overlay District.

**Response:** The recommendations of the Historic Property Overlay District were carefully considered in this design. An archaeological survey was also produced for this parcel.

A.3 **Criterion:** Ingress, egress, internal traffic circulation, off-street parking facilities, leading and service areas and pedestrian ways shall be so designed as to promote safety and convenience.

**Response:** The design team produced a third-party traffic study for this design. The City of Scottsdale Transportation Department has been involved with parking design to make sure the project requirement for parking stalls has been exceeded to ensure off-site parking will not be a nuisance to the surrounding neighborhood.

A.4 **Criterion:** If provided, mechanical equipment, appurtenances and utilities, and their associated screening shall be integral to the building design.



### Capital Project Management 7447 E. Indian School Road, Suite 205 Scottsdale, Arizona 85251

Scottsdale, Arizona 85251 Phone: 480-312-2522 Web: <a href="https://www.scottsdaleaz.gov/construction">www.scottsdaleaz.gov/construction</a> Fax: 480-312-7971

**Response:** Screening utility equipment and will be essential and incorporated into this design.

A.5.a Criterion: Within the Downtown Area, building and site design shall.

**Response:** Our location is not in the downtown area.

A.6.a **Criterion:** The location of artwork provided in accordance with the Cultural Improvement Program or Public Art Program shall address the following: Accessibility to the public.

**Response:** The design team will work with Scottsdale Public Art to incorporate elements of art into this design.

This property is not an existing or potential historic property.

Thank you for your time. Please give me a call or email if you have any questions or concerns about this submittal.

Sincerely,

Joe Phillips
Project Manager – Capital Projects Management
(C) 480-861-4823
jphillips@scottsdaleaz.gov

## **Development Application**




Development Application Type:							
Please check the appropriate box of the Type(s) of Application(s) you are requesting							
Zoning		elopment Revie		Sign			
☐ Text Amendment (TA)	×	Development	Review (Major) (DR)		Master Sign Program (MS)		
☐ Rezoning (ZN)		Development	Review (Minor) (SA)		Community Sign District (MS)		
☐ In-fill Incentive (II)		Wash Modifica	ation (WM)	Oth	er:		
☐ Conditional Use Permit (UP)		Historic Prope	rty (HP)		Annexation/De-annexation (AN)		
Exemptions to the Zoning Ordinance	Lan	d Divisions (PP)			General Plan Amendment (GP)		
☐ Hardship Exemption (HE)		Subdivisions			In-Lieu Parking (IP)		
☐ Special Exception (SX)		Condominium	Conversion		Abandonment (AB)		
☐ Variance (BA)		Perimeter Exc	eptions	Oth	er Application Type Not Listed		
☐ Minor Amendment (MA)		Plat Correction					
Project Name: Build Multi-Use Sports Fi	elds in	the Area of Bell	Road				
Property's Address: 9390 E Bell Road							
Property's Current Zoning District Designa	tion:						
The property owner shall designate an age for the City regarding this Development Ap information to the owner and the owner a	nt/app plication	on. The agent/a					
Owner: City of Scottsdale			Agent/Applicant: Joe	e Phill	ips		
Company: Community Services			Company: City of Scottsdale				
Address: 7447 E Indian School			Address: 7447 E Indian School				
Phone: 480-312-2522 Fax	:		Phone: 480-312-2522 Fax:				
E-mail: jphillips@scottsdaleaz.gov			E-mail: jphillips@scottsdaleaz.gov				
Designer: John Barker			Engineer:				
Company: Gavan & Barker			Company:				
Address: 3030 N Central Ave STE 700			Address:				
Phone: 602-200-0031 Fax:			Phone: Fax:				
E-mail: jbarker@gavanbarker.com			E-mail:				
Please indicate in the checkbox below the  • This is not required for the followin applications will be reviewed in a	ng Deve	elopment Applic	ation types: AN, AB, BA	, II, GI	P, TA, PE and ZN. These		
I A I FNNSNCON NNNIICSTIAN ROMONI		authorize the C on Review meth	1,0	ew thi	s application utilizing the Enhanced		
I I Stannarn Anniication Review:		authorize the C on Review meth		ew thi	s application utilizing the Standard		
and and							
Owner Signature			Agent/Applicant	Signa	ature		
Official Use Only Submittal Date:	Official Use Only Submittal Date: Development Application No.:						
	Pla	nning and Deve	elopment Services				
7447 Fast Indian School Road Suite 105 Scottsdale Arizona 85251 www.ScottsdaleA7 gov							

Page 1 of 3

Revision Date: 05/18/2015

# Request To Submit Concurrent Development Applications





The City of Scottsdale recognizes that a property owner may desire to submit concurrent development applications for separate purposes where one or more of the development applications are related to another development application. City Staff may agree to process concurrently where one or more the development applications related to the approval of another development application upon receipt of a complete form signed by the property owner.

	Development Application Types x of the types of applications that you are re	questing to submit concurrently						
Zoning Development Review Signs								
☐ Text Amendment (TA)	☑ Development Review (Major) (DR)	☐ Master Sign Program (MS)						
☐ Rezoning (ZN)	☐ Development Review (Minor) (SA)	☐ Community Sign District (MS)						
☐ In-fill Incentive (II)	☐ Wash Modification (WM)	Other						
☑ Conditional Use Permit (UP)	☐ Historic Property (HP)	☐ Annexation/De-annexation (AN)						
Exemptions to the Zoning Ordinance	Land Divisions (PP)	☐ General Plan Amendment (GP)						
☐ Hardship Exemption (HE)	☐ Subdivisions	☐ In-Lieu Parking (IP)						
☐ Special Exception (SX)	☐ Condominium Conversion	☐ Abandonment (AB)						
□ Variance (BA)	☐ Perimeter Exceptions	Other Application Type Not Listed						
☐ Minor Amendment (MA)	☐ Plat Correction/Revision							
Owner: City of Scottsdale Company:								
Address: 7447 E Indian School								
Phone: 480-312-2522	Fax:							
-mail: jphillips@scottsdaleaz.gov								
Date: 11/20/2020								
concurrent development application that City review(s) of the development application Property owner (Print Name): Joe Phillips	) to placing a development application on is related to an another development applications, one or more of the development applica  Title: Project	ation; and 5) that upon completion of tion(s) may not be approved.  t Manager						
concurrent development application that City review(s) of the development application Property owner (Print Name): Joe Phillips	to placing a development application on is related to an another development applications, one or more of the development applica  Title: Project	hold in order to continue processing ation; and 5) that upon completion of tion(s) may not be approved.  t Manager  Date:						

Page 1 of 1

Revision Date: 02/02/2015

## **Native Plant Permit**

### **Application & Narrative**



Native Plant Permit approval is dependent upon an approved case number.

Do not attempt to move any plant materials prior to being issued your Native Plant Permit.


Submit to Planning and Development Services One Stop Shop for review and approval.

Only complete submittals will be accepted over the counter.

(This form is not for Native Plant permits associated with Single-Family Residential building permits.)

Project Address: 9390 E Bell Road Scottsdale AZ 85	260
Parcel Number (APN)*: 215-07-023D	Quarter Section*: 37-50
	*For parcel info call 480-312-2356
Owner: City of Scottsdale	Email: jphillips@scottsdaleaz.gov
Phone: 480-312-2522	Fax:
Address: 7447 E Indian School Road	Zip Code: 85251
Proposed Salvage/Cacti Salvage Contractor:	Number of protected plants to be relocated: 243
Native Resources International	Number of protected plants to be destroyed: 88
Tax License No.:	Total number of protected plants affected: 331
i rease give a bilei description below of your project, mich	unia estimatea timina di refocationi, piant nui serv
Please give a brief description below of your project, includocation, and any other relevant information: The 2019 Bond 53 Multi-Use Sports Fields in the Airculti-use sports fields for the City of Scottsdale. Reflid-September and the nursery location is across to the Cost Center.	rea of Bell Road project will be building 6 location timing is currently scheduled for the street (Bell Road) at WestWorld (more room).
location, and any other relevant information: The 2019 Bond 53 Multi-Use Sports Fields in the Annulti-use sports fields for the City of Scottsdale. Re Mid-September and the nursery location is across the	rea of Bell Road project will be building 6 location timing is currently scheduled for ne street (Bell Road) at WestWorld (more room).
location, and any other relevant information: The 2019 Bond 53 Multi-Use Sports Fields in the Annulti-use sports fields for the City of Scottsdale. Reflid-September and the nursery location is across the Cost Center.	rea of Bell Road project will be building 6 location timing is currently scheduled for ne street (Bell Road) at WestWorld (more room).
Incation, and any other relevant information: The 2019 Bond 53 Multi-Use Sports Fields in the Argulti-use sports fields for the City of Scottsdale. Reflid-September and the nursery location is across to the Cost Centre.  Application Submit	rea of Bell Road project will be building 6 location timing is currently scheduled for the street (Bell Road) at WestWorld (more room).
Incation, and any other relevant information: The 2019 Bond 53 Multi-Use Sports Fields in the Air nulti-use sports fields for the City of Scottsdale. Reflid-September and the nursery location is across to the Cost Center Center (Inches)  Application Fee: \$	rea of Bell Road project will be building 6 location timing is currently scheduled for the street (Bell Road) at WestWorld (more room).   tal Requirements:  Letter of Authorization identifying a city-approved salvage contractor  Copy of AZ Dept of Agriculture's Notice of Intent to
Incation, and any other relevant information: The 2019 Bond 53 Multi-Use Sports Fields in the Argulti-use sports fields for the City of Scottsdale. Reflid-September and the nursery location is across to the Cost Ceate.  Application Submit  Application Fee: \$  3 Copies of Plant Inventory	rea of Bell Road project will be building 6 location timing is currently scheduled for the street (Bell Road) at WestWorld (more room).   tal Requirements:  Letter of Authorization identifying a city-approved salvage contractor
Incation, and any other relevant information: The 2019 Bond 53 Multi-Use Sports Fields in the Argulti-use sports fields for the City of Scottsdale. Reflid-September and the nursery location is across to the Cost Centre.  Application Submit  Application Fee: \$	tal Requirements:  Letter of Authorization identifying a city-approved salvage contractor  Copy of AZ Dept of Agriculture's Notice of Intent to Clear Land form for a complete native plant submittal Review time will be approximately 35 days.

ystive Resources





Native Plant Inventory
Bell & 94th
NWC of Bell Road & 94th Street Scottsdale, AZ 6/15/2020

Plant #	Common Name	Caliper (in)/ Height (ft)	Cacti Arms	Status	Comments
1	Barrel	5		S	
2	Ironwood	22		S	
3	Barrel	4		S	
4	Foothills Palo Verde	4		S	
5	Saguaro	6		S	
6	Saguaro	5		S	
7	Blue Palo Verde	5		NS	Proximity to Curb
8	Ironwood	14		S	
9	Saguaro	3		S	
10	Blue Palo Verde	12	(4)	RIP	Form / Leaning
11	Foothills Palo Verde	17		RIP	
12	Ironwood	30		RIP	
13	Foothills Palo Verde	16		RIP	Branch Dieback / Poor Structure
14	Saguaro	12		S	
15	Mesquite	10		RIP	
16	Ironwood	26		RIP	
17	Hackberry	60		RIP	Wide Base
18	Saguaro	98	11	RIP	
19	Blue Palo Verde	20		RIP	
20	Foothills Palo Verde	18		RIP	
21	Barrel	5		RIP	
22	Foothills Palo Verde	20		RIP	Cambium Damage
23	Foothills Palo Verde	8		RIP	Cambium Damage
24	Foothills Palo Verde	18		RIP	Cambium Damage
25	Foothills Palo Verde	7		RIP	Cambium Damage
26	Foothills Palo Verde	8		RIP	Cambium Damage
27	Foothills Palo Verde	8		RIP	Cambium Damage
28	Foothills Palo Verde	10		RIP	
29	Foothills Palo Verde	10		RIP	Form / Poor Structure
30	Foothills Palo Verde	12		RIP	Cambium Damage / Poor Structure
31	Foothills Palo Verde	12		RIP	Cambium Damage / Poor Structure
32	Foothills Palo Verde	10		RIP	
33	Foothills Palo Verde	14		RIP	Cambium Damage
34	Ironwood	20		RIP	Wide Base
35	Ironwood	14		RIP	Cambium Damage
36	Barrel	4		RIP	
37	Barrel	5		RIP	
38	Mesquite	4		RIP	
39	Ocotillo	9		RIP	

Plant #	Common Name	Caliper (in)/ Height (ft)	Cacti Arms	Status	Comments
40	Blue Palo Verde	8		RIP	
41	Ironwood	18		RIP	
42	Blue Palo Verde	15		RIP	
43	Blue Palo Verde	7		RIP	
44	Blue Palo Verde	7		RIP	
45	Blue Palo Verde	6		RIP	Form / Leaning
46	Blue Palo Verde	4		RIP	Proximity to Curb
47	Ironwood	40		RIP	Cambium Damage / Poor Structure
48	Hackberry	90		RIP	Wide Base
49	Blue Palo Verde	22		RIP	Cambium Damage
50	Blue Palo Verde	10		RIP	- Carriotati Darriago
51	Blue Palo Verde	9		RIP	
52	Hackberry	24		RIP	Wide Base
53	Ironwood	40		RIP	Wide Base / Poor Structure
54	Blue Palo Verde	4		RIP	Wide Base / Foor Structure
55	Blue Palo Verde	5		RIP	
56	Ironwood	14		RIP	
57	Blue Palo Verde	24		RIP	Combine Damage
58	Blue Palo Verde	14		RIP	Cambium Damage
59	Blue Palo Verde	14			Cambium Damage / Poor Structure
60				RIP	Cambium Damage / Poor Structure
	Blue Palo Verde	10		RIP	Cambium Damage / Declining
61	Blue Palo Verde	9		RIP	Cambium Damage / Declining
62	Blue Palo Verde	12		RIP	Cambium Damage / Poor Structure
63	Graythorn	4	•••	RIP	
64	Blue Palo Verde	10		RIP	Cambium Damage / Declining
65	Ironwood	7		RIP	
66	Blue Palo Verde	20		NS	Cambium Damage
67	Foothills Palo Verde	7		S	
68	Ironwood	17		S	
69	Barrel	4		S	
70	Blue Palo Verde	7		S	
71	Blue Palo Verde	4		NS	Cambium Damage
72	Blue Palo Verde	4		S	
73	Saguaro	6	ì	S	2 heads
74	Blue Palo Verde	10		RIP	
75	Ironwood	42		RIP	
76	Foothills Palo Verde	14		RIP	Mistletoe
77	Saguaro	6		RIP	
78	Foothills Palo Verde	15		NS	Exposed Roots / Shallow Roots
79	Saguaro	3		S	
80	Saguaro	4		S	
81	Saguaro	9		S	
82	Saguaro	119	10	NS	Damaged
83	Blue Palo Verde	17		RIP	<u> </u>
84	Graythorn	5		RIP	
85	Blue Palo Verde	4		S	
86	Mesquite	15		S	
87	Blue Palo Verde	20		S	
88	Ironwood	34		RIP	Cambium Damage / Poor Structure
89	Blue Palo Verde	20		RIP	Cambium Damage / Poor Structure
90	Foothills Palo Verde	12		RIP	Trunk Form / Poor Structure
	rodamo i alo velue	<u> </u>		1 XII	Trank FORM / FOOL Officials

Plant #	Common Name	Caliper (in)/ Height (ft)	Cacti Arms	Status	Comments
91	Foothills Palo Verde	10		RIP	
92	Foothills Palo Verde	10		RIP	
93	Blue Palo Verde	7		S	
94	Blue Palo Verde	7		S	
95	Blue Palo Verde	6		S	
96	Foothills Palo Verde	16		RIP	
97	Blue Palo Verde	6		S	
98	Saguaro	7		S	
99	Saguaro	6		S	
100	Saguaro	66	4	NS	Damaged
101	Ironwood	20		RIP	Form / Poor Structure
102	Ironwood	22		RIP	Cambium Damage / Poor Structure
103	Ironwood	5		RIP	Form / Poor Structure
104	Ironwood	18		RIP	Form / Poor Structure
105	lronwood	20		RIP	Cambium Damage
106	Barrel	4		S	
107	Saguaro	4		S	
108	Foothills Palo Verde	14		S	
109	Saguaro	5		S	
110	Barrel	4		S	
111	Barrel	3		S	
112	Blue Palo Verde	6		S	
113	Barrel	3		S	
114	Blue Palo Verde	9		S	
115	Barrel	3		S	
116	Blue Palo Verde	5		S	
117	Blue Palo Verde	4		S	
118	Barrel	4		S	
119	Blue Palo Verde	12		NS	Cambium Damage / Poor Structure
120	Barrel	3		S	
121	Blue Palo Verde	7		S	,
122	Blue Palo Verde	5		NS	Form / Poor Structure
123	Barrel	4		S	
124	Foothills Palo Verde	5		S	
125	Blue Palo Verde	16		NS	Cambium Damage / Poor Structure
126	Barrel	6		S	
127	Barrel	3		S	
128	Barrel	4		S	
129	Barrel	4		NS	Damaged
130	Foothills Palo Verde	6		S	
131	Blue Palo Verde	6		S	
132	Foothills Palo Verde	6		S	·
133	Foothills Palo Verde	7		S	
134	Barrel	6		NS	Damaged
135	Blue Palo Verde	8		S	
136	Blue Palo Verde	9		S	
137	Blue Palo Verde	6		S	
138	Blue Palo Verde	5		S	
139	Blue Palo Verde	8		S	
140	Blue Palo Verde	5		S	
141	Blue Palo Verde	7		S	

Plant#	Common Name	Caliper (in)/ Height (ft)	Cacti Arms	Status	Comments
142	Barrel	4		S	36.
143	Barrel	5		S	
144	Blue Palo Verde	5		S	
145	Saguaro	4		S	
146	Blue Palo Verde	10		S	
147	Blue Palo Verde	14		NS	Cambium Damage
148	Saguaro	16		S	
149	Saguaro	68		NS	Damaged
150	Blue Palo Verde	8		NS	Cambium Damage
151	Saguaro	7		S	
152	Foothills Palo Verde	10		S	
153	Saguaro	11		S	
154	Blue Palo Verde	8		S	
155	Saguaro	75	4	S	
156	Saguaro	85 ·	8	RIP	Damaged
157	Blue Palo Verde	24		RIP	Cambium Damage
158	Blue Palo Verde	6		RIP	
159	Ironwood	9		RIP	
160	Ironwood	22		RIP	Prune Mistletoe
161	Saguaro	11		RIP	2 heads
162	Saguaro	12		RIP	
163	Ironwood	16		RIP	Cambium Damage / Poor Structure
164	Saguaro	66	6	RIP	24110411 241149271 001 01 01000
165	Blue Palo Verde	12		RIP	
166	Foothills Palo Verde	5		RIP	
167	Blue Palo Verde	8		RIP	
168	Blue Palo Verde	25		RIP	Cambium Damage / Poor Structure
169	Blue Palo Verde	14		RIP	Odinbidin Danago / 1 Odi Odidatajo
170	Ironwood	48		RIP	Cambium Damage
171	Saguaro	136	5	S	ournair burings
172	Saguaro	186	18	NS	Damaged
173	Blue Palo Verde	4	10	RIP	Form / Leaning
174	Blue Palo Verde	4		RIP	1 Offit / Louining
175	Blue Palo Verde	4		RIP	
176	Blue Palo Verde	8		RIP	
177	Blue Palo Verde	6		RIP	
178	Blue Palo Verde	4		RIP	
179	Blue Palo Verde	4		RIP	
180	Barrel	5		S	
181	Blue Palo Verde	7		RIP	
182	Saguaro	4		S	
183	Saguaro	29	7	S	
184	Barrel	3		S	
185	Foothills Palo Verde	6		S	
186	Saguaro	5		S	
187	Saguaro	42	5	s	
188	Barrel	3	······	S	
189	Saguaro	118	6	NS	Damaged
190	Saguaro	41	3	S	_ aayaa
191	Saguaro	4	~	S	
192	Barrel	4		S	

Plant #	Common Name	Caliper (in)/ Height (ft)	Cacti Arms	Status	Comments
193	Foothills Palo Verde	8		S	
194	Foothills Palo Verde	4		RIP	
195	Barrel	6		RIP	
196	Blue Palo Verde	7		RIP	Proximity to Curb
197	Barrel	5		RIP	
198	Blue Palo Verde	5		RIP	
199	Blue Palo Verde	4		RIP	
200	Blue Palo Verde	4		RIP	Form / Leaning
201	Blue Palo Verde	5		RIP	
202	Blue Palo Verde	6		RIP	Form / Leaning
203	Foothills Palo Verde	6		NS	Wide Base / Leaning
204	Mesquite	6		RIP	Cambium Damage
205	Mesquite	6		RIP	Form / Leaning
206	Foothills Palo Verde	6		NS	Form / Leaning
207	Foothills Palo Verde	7		NS	Form / Leaning
208	Saguaro	4		S	
209	Foothills Palo Verde	7		NS	Form / Leaning
210	Foothills Palo Verde	8		NS	Form / Leaning
211	Foothills Palo Verde	5		NS	Form / Leaning
212	Foothills Palo Verde	13		NS	Cambium Damage / Declining
213	Foothills Palo Verde	13		NS	Cambium Damage / Declining
214	Blue Palo Verde	8		NS	Form / Leaning
215	Blue Palo Verde	7		NS	Form / Leaning
216	Mesquite	4		RIP	t om / Localing
217	Mesquite	4		RIP	
218	Blue Palo Verde	8		RIP	
219	Mesquite	5		RIP	
220	Blue Palo Verde	7		RIP	Form / Leaning
221	Blue Palo Verde	7		RIP	Form / Leaning
222	Mesquite	18		RIP	Tomit Learning
223	Barrel	5		RIP	
223	Blue Palo Verde	10		RIP	Cambium Damage / Poor Structure
225	Blue Palo Verde	5		RIP	Cambian Damage / Fooi Structure
226	Blue Palo Verde	9		RIP	Form / Leaning
227	Foothills Palo Verde	5		RIP	1 Offit / Leafling
228		8		RIP	Form / Leaning
229	Mesquite Blue Palo Verde	6		RIP	Form / Leaning
230	Blue Palo Verde	6		RIP	r orm / Leaning
230	Blue Palo Verde	9		RIP	
232	Blue Palo Verde	7		RIP	
233	Blue Palo Verde	9		RIP	Form / Poor Structure
234	Blue Palo Verde	7		RIP	I OHII / FOOI Structure
235		5		RIP	
236	Blue Palo Verde	5 5		RIP	
	Blue Palo Verde	17		RIP	Cambium Damage
237	Foothills Palo Verde Foothills Palo Verde			RIP	Wide Base / Cambium Damage
238		48		RIP	Wide Base / Cambium Damage Wide Base / Cambium Damage
239	Foothills Palo Verde	24 21		RIP	white pase / Cambium Danage
240	Saguaro		3		
241	Saguaro	36	ა	RIP	
242	Blue Palo Verde	9		RIP	
243	Foothills Palo Verde	14		S	

Plant#	Common Name	Caliper (in)/ Height (ft)	Cacti Arms	Status	Comments
244	Foothills Palo Verde	18		S	
245	Saguaro	33	3	S	
246	Ironwood	24		S	
247	Foothills Palo Verde	8		S	
248	Blue Palo Verde	6		RIP	
249	Foothills Palo Verde	4		RIP	
250	Foothills Palo Verde	6		NS	Form / Leaning
251	Mesquite	7		S	
252	Foothills Palo Verde	5		S	
253	Foothills Palo Verde	5		S	
254	Foothills Palo Verde	16		NS	Cambium Damage
255	Blue Palo Verde	18		S	
256	Foothills Palo Verde	24		NS	Mistletoe / Poor Structure
257	Saguaro	139	10	NS	Damaged
258	Blue Palo Verde	12		NS	Cambium Damage / Poor Structure
259	Barrel	6		S	2 heads
260	Blue Palo Verde	7		S	
261	Foothills Palo Verde	9		NS	Trunk Form / Poor Structure
262	Foothills Palo Verde	12		NS	Cambium Damage
263	Blue Palo Verde	10		S	
264	Blue Palo Verde	8		S	
265	Blue Palo Verde	10		NS	Cambium Damage
266	Foothills Palo Verde	8		NS	Form / Poor Structure
267	Foothills Palo Verde	16		NS	Mistletoe / Cambium Damage
268	Saguaro	141	8	S	Whototoo / Cambrain Danage
269	Blue Palo Verde	8	<u> </u>	S	
270	Blue Palo Verde	18		S	
271	Foothills Palo Verde	6		S	
272	Foothills Palo Verde	7	· · · · · · · · · · · · · · · · · · ·	NS	Cambium Damage
273	Blue Palo Verde	16		S	Cambian Damage
274	Blue Palo Verde	18		NS	Cambium Damage
275	Foothills Palo Verde	7		NS	Mistletoe / Leaning
276	Foothills Palo Verde	7		NS NS	Mistletoe / Leaning  Mistletoe / Leaning
277	Barrel	4		S	Iwistietoe / Lealing
278	Saguaro	3		S	
279	Foothills Palo Verde	9		S	
280	Barrel	6		S	
281	Barrel	3		S	
282	Barrel	4		S	
283	Blue Palo Verde	7		S	
284	Barrel	3		S	
285	Barrel	10		S	2 heads
286	Saguaro	5		S	Z Heaus
287		4		S	
288	Saguaro	4		S	
289	Saguaro	11		S	3 heads
	Saguaro	9		S	o neads
290	Saguaro	8			Door Form
291	Barrel	5		NS	Poor Form
292	Barrel	3		S S	
293	Barrel				
294	Barrel	3		S	

Plant#	Common Name	Caliper (in)/ Height (ft)	Cacti Arms	Status	Comments
295	Saguaro	7		S	
296	Foothills Palo Verde	14		S	
297	Barrel	4		S	
298	Saguaro	69	8	S	
299	Barrel	6		S	
300	Saguaro	5		S	
301	Saguaro	11		S	
302	Blue Palo Verde	12		S	
303	Saguaro	78	6	S	
304	Foothills Palo Verde	24		NS	Cambium Damage
305	Barrel	4		S	<u> </u>
306	Saguaro	9		S	
307	Barrel	4		S	
308	Saguaro	5		S	
309	Barrel	4	_	S	
310	Saguaro	9		S	2 heads
311	Blue Palo Verde	6		S	
312	Saguaro	14	1	S	
313	Foothills Palo Verde	8		S	
314	Blue Palo Verde	6		S	
315	Blue Palo Verde	11		S	
316	Barrel	8		S	
317	Barrel	5	.,	S	
318	Barrel	3		S	<u> </u>
319	Blue Palo Verde	7		S	
320	Blue Palo Verde	8		S	
321	Hackberry	12		NS	Wide Base
322	Hackberry	6		S	Wide base
323	Barrel	3		<u>S</u>	
323	Foothills Palo Verde	8		NS	Mistletoe
325	Foothills Palo Verde	6		NS	Form / Leaning
326	Foothills Palo Verde	7		NS	Form / Leaning
327	Foothills Palo Verde	8		RIP	romi / Leaning
328	Foothills Palo Verde	12		RIP	
328		10		RIP	Form / Poor Structure
330	Foothills Pale Verde	20			
	Foothills Pale Verde			RIP	Cambium Damage / Poor Structure
331	Foothills Palo Verde	5 7		RIP RIP	
332	Blue Palo Verde			RIP	Wide Page
333	Hackberry	99 5			Wide Base
334	Mesquite			NS S	Cambium Damage
335	Blue Palo Verde	4		S S	
336	Blue Palo Verde	5 3		RIP	
337	Saguaro				
338	Mesquite	8		RIP	Combine D
339	Foothills Palo Verde	16		RIP	Cambium Damage
340	Ironwood	20		RIP	0
341	Mesquite	8		RIP	Cambium Damage
342	Foothills Palo Verde	12		RIP	Cambium Damage / Declining
343	Foothills Palo Verde	20		RIP	Cambium Damage / Declining
344	Ironwood	36		RIP	Cambium Damage / Poor Structure
345	Blue Palo Verde	12		RIP	

Plant#	Common Name	Caliper (in)/ Height (ft)	Cacti Arms	Status	Comments
346	Blue Palo Verde	16		RIP	
347	Foothills Palo Verde	14		RIP	Cambium Damage / Mistletoe
348	Mesquite	7		RIP	
349	Blue Palo Verde	8		RIP	
350	Blue Palo Verde	24		RIP	
351	Blue Palo Verde	17		RIP	
352	Blue Palo Verde	7		S	
353	Foothills Palo Verde	4		S	
354	Foothills Palo Verde	7		NS	Form / Leaning
355	Foothills Palo Verde	16		NS	Cambium Damage / Poor Structure
356	Barrel	5		S	
357	Foothills Palo Verde	8		NS	Mistletoe / Poor Structure
358	Saguaro	6		S	
359	Barrel	8		S	3 heads
360	Saguaro	5		S	2.13400
361	Barrel	3		S	
362	Barrel	4		S	
363	Barrel	5		S	
364	Saguaro	9		S	
365	Barrel	3		S	
366	Saguaro	6		S	
367	Barrel	4		S	
368	Saguaro	3		S	
369	Barrel	3		S	
370	Foothills Palo Verde	22		NS	Mistletoe / Poor Structure
370		13		S S	iviistietoe / Poor Structure
371	Saguaro Barrel			S	
373	Barrel	3		S	
374	Blue Palo Verde	7			
		9		S S	
375	Foothills Palo Verde				F (1)
376	Blue Palo Verde	8		NS	Form / Leaning
377	Blue Palo Verde	9		NS	Form / Leaning
378	Blue Palo Verde	16		NS	Form / Leaning
379	Blue Palo Verde	4		S	
380	Blue Palo Verde	7		S	
381	Blue Palo Verde	7		S	
382	Blue Palo Verde	6		NS	Form / Leaning
383	Saguaro	13		S	
384	Blue Palo Verde	6		S	
385	Blue Palo Verde	9		S	
386	Blue Palo Verde	7		S	
387	Blue Palo Verde	5		S	
388	Blue Palo Verde	7		S	
389	Saguaro	6		S	
390	Blue Palo Verde	5		S	
391	Blue Palo Verde	20		NS	Cambium Damage
392	Blue Palo Verde	7		S	
393	Saguaro	5		S	
394	Blue Palo Verde	5		S	
395	Blue Palo Verde	5		S	
396	Barrel	5		S	

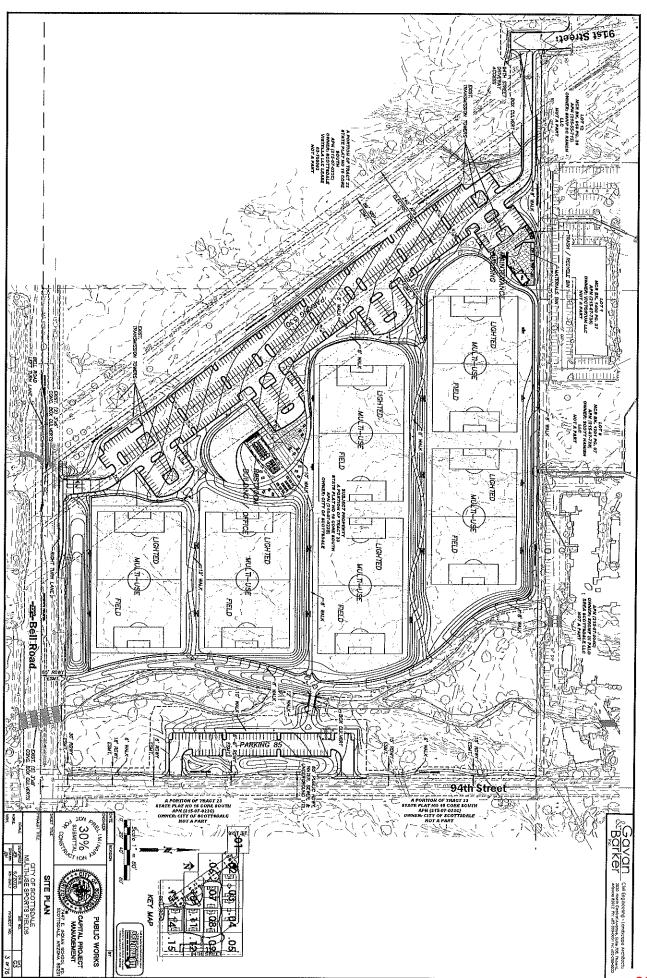
Plant#	Common Name	Caliper (in)/ Height (ft)	Cacti Arms	Status	Comments
397	Blue Palo Verde	18		NS	Cambium Damage / Poor Structure
398	Saguaro	3		S	
399	Blue Palo Verde	12		S	
400	Blue Palo Verde	7		NS	Form / Leaning
401	Blue Palo Verde	9		S	
402	Saguaro	80	6	NS	Damaged
403	Blue Palo Verde	4		NS	Cambium Damage
404	Foothills Palo Verde	14		S	
405	Foothills Palo Verde	7		NS	Form / Leaning
406	Barrel	3		S	
407	Barrel	5		S	
408	Blue Palo Verde	7		S	
409	Blue Palo Verde	12		S	
410	Blue Palo Verde	15		NS	Cambium Damage / Poor Structure
411	Foothills Palo Verde	12		NS	Mistletoe / Poor Structure
412	Blue Palo Verde	12		NS	Cambium Damage / Poor Structure
413	Blue Palo Verde	14		NS	Cambium Damage / Poor Structure
414	Blue Palo Verde	8		NS	Cambium Damage / Poor Structure
415	Blue Palo Verde	9		NS	Cambium Damage / Poor Structure
416	Blue Palo Verde	12		NS	Cambium Damage / Poor Structure
417	Blue Palo Verde	14		NS	Cambium Damage / Poor Structure
418	Blue Palo Verde	7		S	
419	Foothills Palo Verde	12		NS	Mistletoe
420	Foothills Palo Verde	10		S	
421	Barrel	5		S	
422	Blue Palo Verde	9		NS	Cambium Damage / Poor Structure
423	Foothills Palo Verde	4		S	
424	Saguaro	54	4	S	
425	Blue Palo Verde	8		S	
426	Blue Palo Verde	7		S	
427	Blue Palo Verde	20		NS	Cambium Damage
428	Blue Palo Verde	7		S	4 - 4 - 4 - 4 - 4 - 4 - 4 - 4 - 4 - 4 -
429	Blue Palo Verde	6		S	
430	Foothills Palo Verde	9		S	
431	Foothills Palo Verde	8		S	
432	Foothills Palo Verde	8		S	
433	Saguaro	18	1	NS	Damaged
434	Saguaro	12		S	2 heads
435	Saguaro	4		S	
436	Saguaro	6		S	
437	Saguaro	9		S	
438	lronwood	28		S	
439	Blue Palo Verde	7		S	
440	Blue Palo Verde	8		S	
441	Blue Palo Verde	8		S	
442	Ironwood	20		NS	Cambium Damage / Shallow Roots
443	Barrel	4		S	
444	Saguaro	5		S	
445	Blue Palo Verde	7		S	
446	Saguaro	7		S	
447	Foothills Palo Verde	14		NS	Cambium Damage / Poor Structure

Plant #	Common Name	Caliper (in)/ Height (ft)	Cacti Arms	Status	Comments
448	Foothills Palo Verde	12	- illida	S	
449	Foothills Palo Verde	7		RIP	
450	Saguaro	28	4	RIP	
451	Saguaro	20	4	RIP	
452	Mesquite	8		RIP	
453	Foothills Palo Verde	7		S	
454	Mesquite	4		RIP	Form / Leaning
455	Mesquite	4		RIP	
456	Foothills Palo Verde	7		RIP	
457	Mesquite	4		RIP	
458	Blue Palo Verde	8		RIP	
459	Foothills Palo Verde	8		RIP	
460	Blue Palo Verde	6		RIP	
461	Blue Palo Verde	4		RIP	
462	Blue Palo Verde	5		RIP	
463	Mesquite	5		RIP	
464	Mesquite	7		NS	Proximity to Sidewalk
465	Blue Palo Verde	14		S	
466	Mesquite	6		S	
467	Blue Palo Verde	6		S	
468	Blue Palo Verde	8		RIP	
469	Blue Palo Verde	5		RIP	
470	Foothills Palo Verde	4		S	
471	Blue Palo Verde	6		S	
472	Hackberry	44		NS	Wide Base
473	Ironwood	30		RIP	Cambium Damage
474	Barrel	4		RIP	Damaged
475	Saguaro	4		S	
476	Barrel	6		S	3 heads
477	Saguaro	5		RIP	
478	Barrel	3	•	RIP	
479	Blue Palo Verde	8		S	
480	Blue Palo Verde	8		S	
481	Blue Palo Verde	6		S	
482	Foothills Palo Verde	12		S	
483	Blue Palo Verde	8		NS	Form / Poor Structure
484	Blue Palo Verde	4		NS	Cambium Damage / Poor Structure
485	Blue Palo Verde	8		NS	Cambium Damage
486	Blue Palo Verde	8		S	
487	Blue Palo Verde	20	<u> </u>	NS	Cambium Damage
488	Blue Palo Verde	9		S	
489	Barrel	4		S	
490	Barrel	4		S	
491	Blue Palo Verde	4		S	
492	Saguaro	4		S	
493	Blue Palo Verde	4		\$	
494	Blue Palo Verde	16		S	
495	Blue Palo Verde	7		S	
496	Blue Palo Verde	10		NS	Cambium Damage / Broken Branches
497	Blue Palo Verde	4		RIP	
498	Saguaro	4		RIP	

Plant #	Common Name	Caliper (in)/ Height (ft)	Cacti Arms	Status	Comments
499	Saguaro	42	6	RIP	Damaged
500	Blue Palo Verde	18		RIP	
501	Saguaro	44	4	RIP	Damaged
502	Saguaro	8		RIP	
503	Foothills Palo Verde	11		RIP	
504	Blue Palo Verde	8		S	
505	Blue Palo Verde	7		NS	Form / Leaning
506	Blue Palo Verde	10		NS	Form / Cambium Damage
507	Blue Palo Verde	7		NS	Form / Cambium Damage
508	Blue Palo Verde	20		NS	Cambium Damage
509	Blue Palo Verde	4		NS	Cambium Damage
510	Blue Palo Verde	9		S	
511	Blue Palo Verde	4		S	
512	Foothills Palo Verde	22		RIP	Cambium Damage
513	Ironwood	15		RIP	Form / Cambium Damage
514	Ironwood	20		RIP	Cambium Damage / Poor Structure
515	Ocotillo	13		S	
516	Blue Palo Verde	16		S	
517	Ocotillo	12		S	
518	Ocotillo	12		RIP	
519	Ocotillo	10		RIP	
520	Ironwood	18		NS	Cambium Damage / Sucker Growth

Summary	Trees	Cacti	Total	
Salvageable	123	120	243	
Non-Salvageable	77	11	88	
Remain-In-Place	162	27	189	
Total	362	158	520	

Legend S = Salvageable NS = Non-Salvageable RIP = Remain-In-Place





### S. SCHADE #272



### Arizona Department of Agriculture (ADA)

Licensing and Registration Section 1688 West Adams, Phoenix, Arizona 85007

Phone: (602) 542-6408 (602) 542-0466

N.O.T.#



### Notice of Intent to Clear Land

ARS § 3-904

Pursuant to A.R.S. § 3-904 the undersigned, as Owner of the Property described herein, gives this Notice of Intent to Clear Land of protected native plants.

City of Scottsdale	480-312-2522
7447 E Indian School Road	Phone 400-3 12-2322
Address	480-312-2522
Agent's Name	Phone Phone
Address	
Property. The description and location of the Prop	perty upon which protected native plants will be affected:
County	N.
Name of Property/Project Bond 53 - Build Multi-U	Use Sports Fields in the Area of Bell Road
Address 9390 E Bell Road	
Physical Location (attach map) map attached	
(Note: Map must also show surrounding land for	1/2 mile in each direction)
Tax Parcel ID Nos	
Legal Description (or attach copy) document atta	ched
Number of Acres to be Cleared 30 Acres	
Owner's Intent. Landowner's intentions when cle	aring private land of protected native plants.
Owner intends to allow salvage of the plants, at	nd agrees to be contacted by native plant salvagers.
Owner intends to transplant the plants onto the	same property, or to another property he also owns.
Owner has already arranged for salvage of the p	plants.
Owner does not intend to allow salvage of the p	plants.
Other	<u> </u>
Approximate starting date. September 21, 2020	n <sub>k</sub>
(See notice period listed on reverse side)	
	e and accurate to the best of my knowledge. I understand that providing false
information is a felony in Arizona	W/ 8/2/
gnature	Date 9/20/202

#### **Explanation Of This Form**

### 1. Notice of Intent to Clear Land.

The majority of the desert plants fall into one of four groups specially protected from theft, vandalism or unnecessary destruction. They include all of the cacti, the unique plants like Ocotillo, and trees like Ironwood, Palo Verde and Mesquite. In most cases the destruction of these protected plants may be avoided if the private landowner gives prior notice to the Arizona Department of Agriculture.

### 2. Notice Period.

When properly completed, this form is to be sent to the Department within the time periods described below. Landowners/developers are encouraged to salvage protected native plants whenever possible.

#### 3. Information to Interested Parties.

The information in this notice will be posted in the applicable state office of the Department and mailed to those parties (salvage operators, revegetation experts) who have an interest in these plants and may approach the landowner with the possibility of saving the plant(s) from unnecessary destruction.

#### Notice to Landowner:

1. The owner may not begin destruction of protected native plants until he receives confirmation from the Arizona Department of Agriculture and the time prescribed below has elapsed. The "Confirmed" stamp only verifies that the Notice has been filed.

Size of area over which the Destruction of Plants will occur	Length of Notice Period
Less than one acre	20 days, oral or written
One acre or more, but less than 40 acres	30 days, written
40 acres or more	60 days, written

- 2. If you are clearing land over an area of less than one acre, oral notice may be given by calling the applicable state office at the telephone number given below.
- 3. If the land clearing or plant salvage does not occur within one year, a new Notice is required.
- 4. This Notice must be sent to the applicable state office of the Department of Agriculture at the address given below:

Phoenix Office 1688 W. Adams Phoenix, AZ 85007 (602) 364 -0935

Tucson Office 400 W. Congress Ste.124 Tucson, AZ 85701 (520)628-6317 M-F 8a.m. - 11:30 a.m.

Notice to salvagers: Consent of the landowner is required before entering any lands described in this notice.