# PLANNING COMMISSION REPORT



Meeting Date:August 24, 2022General Plan Element:Land UseGeneral Plan Goal:Create a sense of community through land uses

#### ACTION

#### The Osborn Residential Health Care Facility 1-ZN-2014#2 & 17-UP-2021

#### **Request to consider the following:**

- A recommendation to City Council regarding a request by owner for a zoning district map amendment to amend an existing development plan and zoning stipulations (1-ZN-2014) to allow for development of a residential healthcare facility with 247 units/beds including both minimal and specialized care, and approximately 9,900 square feet of commercial space, and 8 feet of bonus height on a +/- 3.59 gross acre site with Downtown/ Downtown Multiple Use Type-2 Planned Block Development Downtown Overlay (D/DMU-2 PBD DO) zoning located at 3380 N Scottsdale Road.
- A recommendation to the City Council regarding a request by owner for a Conditional Use Permit for a residential healthcare facility with +/- 247 units/beds including both minimal and specialized care on a +/- 3.59 gross acre site with Downtown/ Downtown Multiple Use Type-2 Planned Block Development Downtown Overlay (D/DMU-2 PBD DO) zoning located at 3380 N Scottsdale Road.

#### **Goal/Purpose of Request**

The applicant's request is to redevelop the site with a residential healthcare facility in a mixed-use format.

#### **Key Items for Consideration**

- Conformance with Planned Block Development Overlay Criteria
- Old Town Scottsdale Urban Design and Architectural Guidelines
- Conditional Use Permit Criteria
- The Development Review Board recommended approval at their June 16, 2022 meeting, with a vote of 6-0.

Action Taken \_

#### **OWNER**

N and D Restaurant, Inc.	
APPLICANT CONTACT	
Berry Riddell	
John Berry / Michele Hammond	E. Osborn-Road
(480) 385-2753	
LOCATION	
3380 N Scottsdale Rd	
BACKGROUND	

#### **General Plan**

The City of Scottsdale General Plan 2035 Future Land Use Map designates the property as Mixed-Use Neighborhoods, areas of the city that focus on human-scale development and are located in areas with strong access to multiple modes of transportation and major regional services. These areas accommodate higher-density housing combined with complementary office or retail uses. Mixed-Use Neighborhoods are most suitable near and within Growth and Activity Areas – the subject property is located within the General Plan designated, Old Town Growth Area. Growth Areas are specific locations within the community that are most appropriate for the highest intensity of development, and will best accommodate future growth, new development, revitalization, and redevelopment. The Old Town Growth Area, includes a collection of interconnected, mixed-use districts and denotes locations for some of the greatest development intensity within the community.

#### **Character Area Plan**

The subject property is located within the boundary of the Old Town Scottsdale Character Area Plan (OTSCAP), a policy document that guides growth and development decisions for Scottsdale's Old Town area. The site is designated as Downtown Multiple Use, within a Type 2 Development Type, and located within the OTSCAP designated Garden District. Multiple Use areas provide a mix of activities through the development of mutually supportive land uses. Type 2 areas support intermediate, higher scale development within Old Town. The Garden District is generally defined as an area within Old Town that includes mid-century apartments and condos, new multifamily housing, and restaurants and service-oriented businesses that serve district residents and visitors.

The subject site is adjacent to the Old Town boundary to the west, where new development and redevelopment should transition in scale, height, and intensity from the surrounding Southern Scottsdale areas.

#### Zoning

The site was annexed into the City in 1965 (Ord. #273) and zoned to the Highway Commercial (C-3) zoning designation. In 2003 the City Council adopted Ord. 3521 applying the Downtown Overlay (DO)

over the downtown area, including the subject site. In 2015, the City Council adopted Ordinance 4188 approving a zoning district map amendment changing the zoning to the current designation of Downtown/ Downtown Multiple Use Type-2 Planned Block Development Downtown Overlay (D/DMU-2 PBD DO) and approving a Development Plan for a mixed-use development. The south portion of the 2015 Development Plan has been developed as multi-family residential (The Carter). Although the subject site (north portion) was included within the 2015 Development Plan, no specific improvements were proposed for the north portion as it was anticipated it would return for further review as an amendment to the plan at a future date.

#### Context

The subject property is located at the southwest corner of E. Osborn Road and N. Scottsdale Road and is surrounded by a variety of uses including restaurant, hospitality, service, automotive, retail and multi-family residential uses.

#### Adjacent Uses and Zoning

- North: 4-story condominiums constructed in 2006, zoned Downtown Office Commercial Type-2 Planned Block Development Downtown Overlay (D/OC-2 PBD DO) and single-story retail (Walgreens) constructed in the early 1990's, zoned Highway Commercial Downtown Overlay (C-3 DO).
- East: Single-story gas station and restaurant, constructed in the 1970's
- South: 5-story multi-family residential, constructed in 2017, zoned Highway Commercial Downtown Overlay (C-3 DO).
- West: Single-story place of worship, constructed in the 1970's, zoned Multiple-family Residential (R-5).

#### **Other Related Policies, References:**

Scottsdale General Plan 2035, as amended Old Town Scottsdale Character Area Plan Zoning Ordinance 1-ZN-2014: Existing entitlements and development plan.

#### **APPLICANT'S PROPOSAL**

#### **Development Information**

The applicant is requesting a recommendation from the Planning Commission to the City Council regarding the requested zoning district map amendment to amend a portion of an existing Development Plan and zoning stipulations (1-ZN-2014) to allow for development of a residential healthcare facility with 247 beds including both minimal care, specialized care, independent living, and approximately 9,900 square feet of commercial space. The request includes 74 feet of building height, requiring 8 feet of bonus height. The proposal includes demolition of the existing Olive Garden building and site improvements to allow construction of the new development. This request does not change the Development Plan or stipulations that are applicable to the rest of the PBD area (south portion already developed).

Vehicular access is provided to the at-grade parking garage with one (1) driveway off E. Osborn Road and another driveway off N. 71<sup>st</sup> Street. There is a second level of parking below grade. New 8-feet-

wide sidewalks will be provided along all street frontages, and an enhanced pedestrian paseo and open space corridor is proposed along the southern border of the development which will supplement the existing mid-block pedestrian connection north of the development to the south (The Carter).

The proposed building is broken into two main masses with 5-stories on the west side of the property (71<sup>st</sup> Street) and 6-stories on the east (Scottsdale Road). The building height steps away from the west to east accommodating the required building stepback requirements adjacent to the Old Town Boundary. The development complies with all required building setback and stepback requirements as approved with the previous development plan (1-ZN-2014). The request includes an increase in building height from 66 feet to 74 feet by utilizing the bonus provisions of the Planned Block Development District. Other than the increase in building height, there are no amendments proposed to the existing development standards.

•	Existing Use:	Restaurant
•	Proposed Use:	Residential Health Care Facility
•	Parcel Size:	156,380 square feet / 3.59 acre (gross)
		112,230 square feet / 2.58 acre (net)
٠	Residential Building Area:	260,176 square feet
•	Commercial Building Area:	9,929 square feet
•	Total Building Area:	270,105 square feet
•	Floor Area Ratio Allowed:	1.4 For overall PBD (539,700 per 1-ZN-2014)
•	Floor Area Ratio Provided:	0.7 For overall PBD
•	Building Height Allowed:	66 feet (inclusive of rooftop appurtenances)
٠	Building Height Proposed:	74 feet (inclusive of rooftop appurtenances w/ bonus)
٠	Parking Required:	279 spaces
•	Parking Provided:	338 spaces
•	Open Space Required:	None
٠	Open Space Provided:	20,905 square feet / 0.48 acres
٠	Number of Dwelling Units Allowed:	68 units (per 1-ZN-2014)
•	Number of Dwelling Units Proposed:	0 units (247 Residential Healthcare Units)

#### **IMPACT ANALYSIS**

#### Land Use

The General Plan 2035 designates the entirety of Old Town as Mixed-Use Neighborhoods, areas encouraged to include higher density housing combined with office, retail, and other uses. The plan supports redevelopment that maintains a balance of land uses in mixed-use neighborhoods and Growth Areas to support a jobs/housing balance (Land Use Element Goal LU 3 and Policy LU 3.2; Conservation, Rehabilitation, & Redevelopment Element Goal CRR 2; and, Growth Areas Element Policy GA 5.4). Further, the Old Town Scottsdale Character Area Plan (OTSCAP) encourages redevelopment and infill that strengthens the Old Town's mix of uses and activities through mutually supportive land uses (OTSCAP Policy LU 2.3).

The existing zoning designation of Downtown / Downtown Multiple Use – Type 2 Planned Block Development Overlay Downtown Overlay (D/DMU-2 PBD DO) will be maintained through this request and allows for the proposed residential health care, subject to a Conditional Use Permit, and is consistent with the General Plan and Old Town Plan. The applicant's proposal for redevelopment includes a residential healthcare facility with 247 beds including both minimal care, specialized care, independent living, and approximately 9,900 square feet of commercial space. Accordingly, the proposal would bring a redevelopment of an existing, underutilized site within the Old Town boundary, assisting in provision of additional residential opportunities within the Old Town area to support existing service, retail, and restaurant uses in the surrounding area. The proximity to the HonorHealth campus and other commercial uses in the area will offer a convenient context for seniors to "age in place" (General Plan Housing Element Goal H 3).

#### PBD Criteria

In accordance with Section 6.1304.B. of the Zoning Ordinance, the Planning Commission shall make a recommendation to the City Council regarding the proposed Development Plan based on the following criteria:

- 1. Standard criteria:
  - a. The proposed development supports the Land Use elements of General Plan and the Downtown Plan.
    - The Land Use Element of General Plan 2035 designates the site as Mixed-Use Neighborhoods, and the Old Town Scottsdale Character Area Plan designates the site as Downtown Multiple Use Type 2. These categories include higher density residential, office and retail uses. The proposed Zoning District Map Amendment and the associated Development Plan (Exhibit 1 to Attachment 3) conform to such and include a residential healthcare facility and approximately 9,900 square feet of commercial space – maintaining an integrated balance of land uses (GP Goal LU 3).
    - The proposed development plan includes context appropriate land use patterns that integrate with the existing Carter multifamily development to the south (GP Goal LU 4) and include a mixture of housing and employment options (GP Policy LU 3.2; and OTSCAP Policy LU 1.1 and Goals LU 5 and LU 6).
    - The proposed development plan is consistent with both the General Plan and the Old Town Scottsdale Character Area Plan goals and policies that pertain to land uses, scale, and intensity of the surrounding developments (GP Goal LU 2 and Policies LU 1.3 and LU 5.2; and OTSCAP Policies LU 2.1, LU 3.2).
    - The proposed development will add to the concentration of a variety of uses and utilizes and upgrades existing infrastructure (GP Policy LU 3.2; and OTSCAP Policies LU 1.2 and LU 6.3).
- 2. Criteria to add land uses to Table 5.3005.D., Land Uses for Each Sub-district of the Downtown District:
  - Criterion 2 pertains to adding additional land uses to Table 5.3005.D., Land Uses for Each Sub-district of the Downtown District. The proposed Development Plan does not include adding any additional land uses; therefore, this criterion is not applicable.

- 3. Criteria to achieve bonus(es):
  - Criterion 3 pertains to obtaining development standard bonuses for building height, gross floor area, and density. The proposed Development Plan includes a request for bonus height of eight (8) feet. In accordance with the zoning ordinance requirements for bonus development standards, the requested bonus height equates to a special improvement contribution requirement of approximately \$112,848. The applicant is proposing to satisfy this requirement through an in-lieu payment into the City's Downtown Special Improvement Fund.

#### **Development Review Board Criteria (PBD)**

In addition to the above criteria, the Development Review Board made a recommendation of approval based on specific PBD design criteria, including the Old Town Scottsdale Urban Design and Architectural Guidelines. Please refer to Attachment 10 for a summary of the Development Review Board criteria.

#### **Conditional Use Permit**

Conditional Use Permits, which may be revocable, conditional, or valid for a specified time period, may be granted only when expressly permitted after the Planning Commission has made a recommendation and City Council has found as follows:

- A. That the granting of such Conditional Use Permit will not be materially detrimental to the public health, safety or welfare. In reaching this conclusion, the Planning Commission and the City Council's consideration shall include, but not be limited to, the following factors:
  - 1. Damage or nuisance arising from noise, smoke, odor, dust, vibration or illumination.
    - The proposed use will not generate noise, smoke, odor, dust or vibration. Proposed exterior lighting is focused on the pedestrian and consistent with the surrounding area. No damage or nuisance from noise, smoke, odor, dust, vibration or illumination is anticipated.
  - 2. Impact on surrounding areas resulting from an unusual volume or character of traffic.
    - The zoning application included a Traffic Impact and Mitigation Analysis (TIMA) that has been accepted by the City's Transportation Division. A portion of the proposed facility will be dedicated to specialized care occupied by residents that will not need access to a vehicle, mitigating the potential for traffic and/or parking to affect the surrounding neighborhood. No impacts from unusual traffic volume or character of traffic are anticipated. Parking for the proposed site requires 279 spaces, 338 space are provided.
- B. The characteristics of the proposed conditional use are reasonably compatible with the types of uses permitted in the surrounding areas.
  - The proposed use is on a major arterial and located in an urban area that includes higher scale multiple-family residential and other non-residential uses. There are no single-family homes or other sensitive uses nearby. The proposed land use, intensity, and density is reasonably compatible with the types of uses permitted in the surrounding areas.

- C. The additional conditions specified in Section 1.403, as applicable, have been satisfied. The proposal meets the provisions for Residential Healthcare Facility as identified in Zoning Ordinance Section 1.403.P., including:
  - 1. Minimum Gross lot area shall be one (1) acre.
    - The subject site is 3.79 gross acres.
  - 2. For specialized care, the number of beds per gross acre shall not exceed one hundred (100) per acre of gross lot area.
    - The proposal includes 115 specialized beds, which is approximately 32 beds per gross acre.
  - 3. For minimal care, the number of beds per gross acre shall not exceed fifty (50) per acre of gross lot area.
    - The proposal includes 132 minimal care beds, which is approximately 37 care units per gross acre.

#### Transportation/Trails

The Osborn Residential Health Care Facility is located on the south side of Osborn Road and west of Scottsdale Road, extending to 71st Street. Parking is provided within a 2-level structure with one level at grade and one below grade. Access to the parking is provided by 71<sup>st</sup> Street and Osborn Road, with the existing site driveway on Scottsdale Road being removed with the new development. The project provides an enhanced pedestrian path and public plaza space connecting Scottsdale Road and 71<sup>st</sup> Street along the southern boundary. The proposed development requires 279 parking spaces for the 247 units care facility and 9,000 square feet of commercial floor area. The developer is constructing 338 parking spaces to serve the development.

The proposed development is estimated to generate 1,406 weekday daily trips, 63 during the AM peak hour, and 131 trips during the PM peak hour. The existing traffic patterns around the site will generally remain the same, although there will be a slight increase in traffic on 71<sup>st</sup> Street, Osborn Road, and Scottsdale Road, especially in the p.m. peak hour.

#### Water/Sewer

The applicant provided Basis of Design reports for water and sewer, which have been accepted by the Water Resources Division. The City of Scottsdale is an Arizona Department of Water Resources designated provider with a 100 years Assured Water Supply and will supply water in accordance with City codes, ordinances, and the City's Drought Management Plan. All infrastructure upgrades necessary to serve this project will be completed by the applicant.

#### **Fire/Police**

The nearest fire station is within 1 mile of the site and located at 7522 E Indian School Road. The subject site is served by Police District 1, Beat 3. As with any project that contributes to growth, the fire department and police department continually anticipate and evaluate resource needs for the city's budget process.

#### **Open Space**

The Downtown zoning district does not require any open space. However, the development proposes to provide 22,788 square feet, or approximately 0.52 acre of ground level open space. About half of this open space is provided along N. 71<sup>st</sup> Street and E. Osborn Road, providing an open landscape setting for the building. The other half is provided as a public amenity along the south side of the development. This pedestrian path and public plaza space provide a connection between Scottsdale Road and 71<sup>st</sup> Street and includes enhanced landscaping, hardscaping, and other amenities including lighting, benches, and tables for public use.

#### **Housing Cost**

Approval of the zoning district map amendment and development plan proposed by the applicant enables the construction of more housing. In conjunction with state law, staff has considered the scope of the zoning district map amendment and development plan, as well as aspects which would affect the cost of construction. Staff has not identified any factors that would substantially impact the cost to construct housing for sale or rent.

#### **Community Involvement**

Staff has notified all property owners within 750 feet of the site. In addition, the applicant has been in communication with property owners surrounding the site and sent notifications to all property owners within 750 feet of the site. The applicant held an open house meeting on November 18, 2021. As of the publishing of this report, staff has not received any comments on the proposal other than general inquiries.

#### **OTHER BOARDS & COMMISSIONS**

#### **Development Review Board**

The Development Review Board heard this case on June 16, 2022 and recommended approval with a vote of 6-0.

#### **STAFF RECOMMENDATION**

#### **Recommended Approach:**

Staff recommends that the Planning Commission find that the Conditional Use Permit and Planned Block Development Overlay criteria have been met, and determine that the proposed zoning district map amendment is consistent and conforms with the adopted General Plan, and make a recommendation to City Council for approval, per the attached stipulations.

#### **RESPONSIBLE DEPARTMENT**

#### Planning and Development Services

**Current Planning Services** 

#### **STAFF CONTACT**

Bryan Cluff Principal Planner 480-312-2258 E-mail: bcluff@ScottsdaleAZ.gov

#### **APPROVED BY**

Phone: 480-312-7093

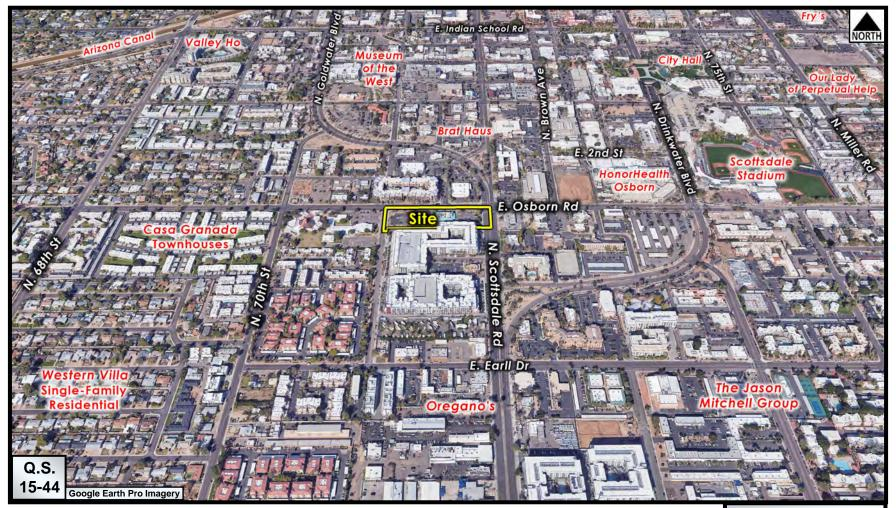
1	8/12/2022
Bryan Cluff, Report Author	Date
- inthat	
	8/12/2022
Tim Curtis, AICP, Current Planning Director	Date
Planning Commission Liaison	
Phone: 480-312-4210 Email: tcurtis@scottsdaleaz.gov	
Crin Screaut	8/17/2022
Erin Perreault, AICP, Executive Director	Date
Planning, Economic Development, and Tourism	

Email: eperreault@scottsdaleaz.gov

Page 9 of 10

#### ATTACHMENTS

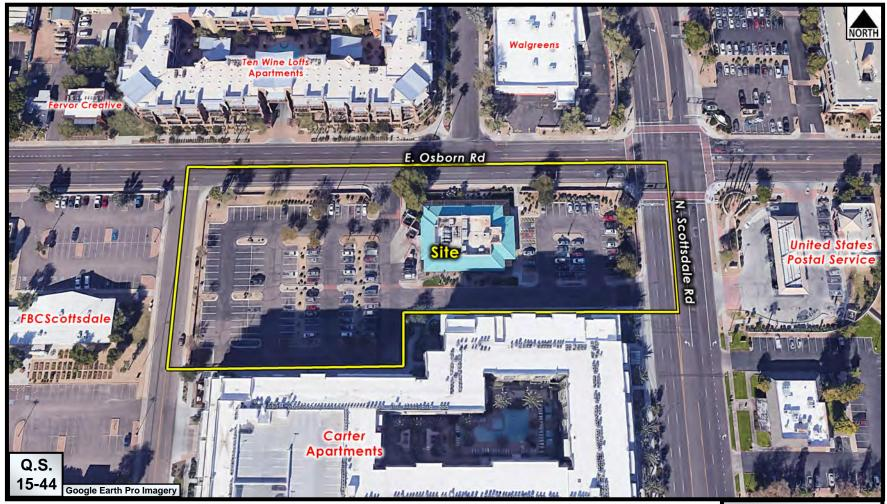
- 1. Context Aerial
- 1A. Aerial Close-Up
- 2. Ordinance No. 4560 Exhibit 1: Zoning Map Exhibit 2: Stipulations
- 3. Resolution No. 12589 Exhibit 1: The Osborn Residential Health Care Facility Development Plan
- 4. Resolution No. 12580
- 5. Contract No. 2022-137-COS (Placeholder)
- Resolution No. 12570
   Exhibit 1: Aerial Close Up
   Exhibit 2: Stipulations
   Exhibit A to Exhibit 2: Site Plan
   Exhibit B to Exhibit 2: Floor Plan
- 7. Existing General Plan Land Use Map
- 8. Old Town Scottsdale Character Area Plan Future Land Use Map
- 9. Old Town Scottsdale Character Area Plan Development Types Map
- 10. Staff's Analysis of the Development Review Board Criteria for PBD
- 11. Existing Zoning Map
- 12. Traffic Impact Summary
- 13. Community Involvement
- 14. June 16, 2022 Development Review Board meeting minutes
- 15. City Notification Map



**Context Aerial** 

1-ZN-2014#2

ATTACHMENT #1



**Close-up Aerial** 

1-ZN-2014#2

ATTACHMENT #1A

# DRAFT

#### **ORDINANCE NO. 4560**

AN ORDINANCE OF THE COUNCIL OF THE CITY OF SCOTTSDALE, MARICOPA COUNTY, ARIZONA, AMENDING ORDINANCE NO. 455, THE ZONING ORDINANCE OF THE CITY OF SCOTTSDALE, BY AND FOR THE PURPOSE OF CHANGING THE ZONING ON THE "DISTRICT MAP" TO ZONING APPROVED IN CASE NO. 1-ZN-2014#2 TO AMEND AN EXISTING DEVELOPMENT PLAN AND ZONING STIPULATIONS (1-ZN-2014) ON A +/-3.59-ACRE SITE WITH DOWNTOWN/DOWNTOWN MULTIPLE USE TYPE-2 PLANNED BLOCK DEVELOPMENT DOWNTOWN OVERLAY (D/DMU-2 PBD DO) ZONING LOCATED AT 3380 N. SCOTTSDALE ROAD.

WHEREAS, the Planning Commission held a hearing on August 24, 2022; and

WHEREAS, the City Council has considered the probable impact of Zoning Ordinance (4560) on the cost to construct housing for sale or rent; and

WHEREAS, the City Council finds that the proposed development is in substantial harmony with the General Plan of the City of Scottsdale and will be coordinated with existing and planned development; and

WHEREAS, the City Council finds that the following Planned Block Development criteria have been met:

a. The proposed development supports the land use elements of the General Plan and the Old Town Plan.

b. Each proposed land use helps maintain a balance of land uses in the Downtown Area in accordance with the Old Town Plan.

c. Each proposed land use is compatible with the adjacent development, and strengthens the mix of land uses and activities in the Downtown Area.

d. Each proposed land use substantially implements the pedestrian oriented, twentyfour (24) hour downtown community goals of the Old Town Plan.

e. The proposed Development Plan reflects noteworthy investments to provide public benefits, improve the quality of life in the community, and assist in achieving the goals and policies of the General Plan, Old Town Plan and City objectives, in the vicinity where the development will be located.

WHEREAS, it is now necessary that the comprehensive zoning map of the City of Scottsdale ("District Map") be amended to conform with the decision of the Scottsdale City Council in Case No. 1-ZN-2014#2.

NOW, THEREFORE, BE IT ORDAINED by the Council of the City of Scottsdale, as follows:

<u>Section 1</u>. That the "District Map" adopted as a part of the Zoning Ordinance of the City of Scottsdale, showing the zoning district boundaries, is amended by rezoning a +/-3.59-acre site generally located at 3380 N. Scottsdale Road, and marked as "Site" (the Property) on the map

Ordinance No. 4560 Page 1 of 2

#### ATTACHMENT #2

attached as **Exhibit 1**, incorporated herein by reference, with Downtown/Downtown Multiple Use Type-2 Planned Block Development Downtown Overlay (D/DMU-2 PBD DO) zoning located at 3380 N. Scottsdale Road, and by adopting that certain document entitled "The Osborn Residential Health Care Facility" declared as public record by Resolution No. 12589 which is incorporated into this ordinance by reference as if fully set forth herein.

<u>Section 2</u>. That the above rezoning approval is conditioned upon compliance with all stipulations attached hereto as **Exhibit 2** and incorporated herein by reference.

PASSED AND ADOPTED by the Council of the City of Scottsdale, Maricopa County, Arizona this \_\_\_\_\_ day of \_\_\_\_\_, 2022.

ATTEST:

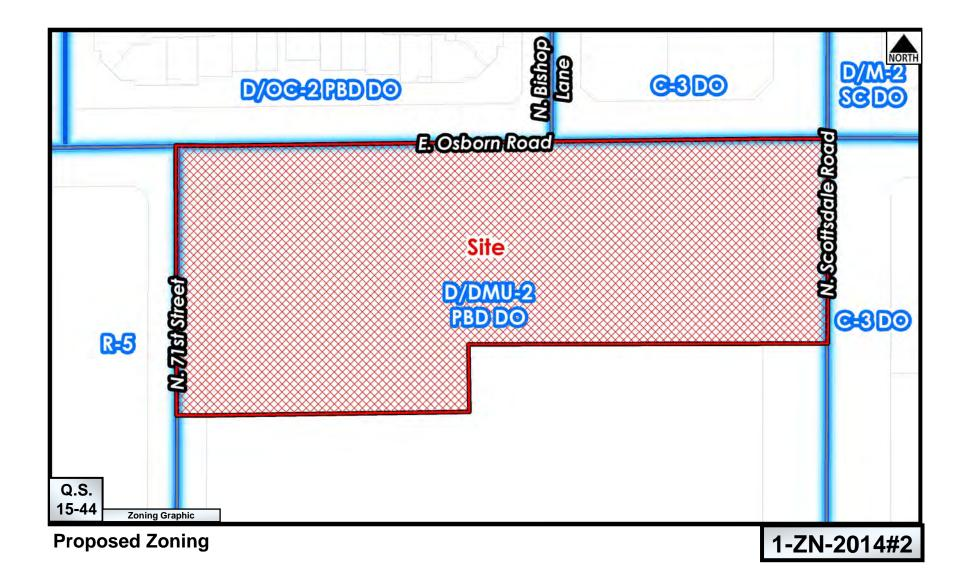
CITY OF SCOTTSDALE, an Arizona municipal corporation

By:\_\_\_\_\_

Ben Lane City Clerk By:\_\_\_\_\_ David D. Ortega Mayor

APPROVED AS TO FORM: OFFICE OF THE CITY ATTORNEY

By:\_



## Stipulations for the Zoning Application: The Osborn Residential Health Care Facility Case Number: 1-ZN-2014#2

These stipulations are in order to protect the public health, safety, welfare, and the City of Scottsdale.

#### SITE DESIGN

- GOVERNANCE. The Development Plan and stipulations adopted by Ordinance No. 4188 and made a
  public record by Resolution No. 10014 (1-ZN-2014) are amended only as it pertains to the subject
  site area depicted in case 1-ZN-2014#2. The original Development Plan (1-ZN-2014) shall continue to
  apply to the portions of the Planned Block Development (PBD) that are not a part of case 1-ZN2014#2.
  - a) The adopted conditions and parameters of Ordinance No. 4188 (1-ZN-2014) at this location shall continue to be applicable until such time as the site configuration no longer conforms to the Development Plan stipulated in the zoning conditions.
- 2. CONDITIONAL ZONING. If the developer does not commence actual physical construction (as more fully described in Contract No. 2022-137-COS of the project within four (4) years from the effective date of Contract No. 2022-137-COS (as defined herein) and Ordinance No. 4560, then the developer and any successor or assign (as property owner) shall apply to cause the property to be rezoned to apply the zoning that existed on the property immediately prior to adoption of Ordinance No. 4560. Further, if the owner does not make such an application for such rezoning within six (6) months of the deadline by which the developer was to commence construction, then the City may undertake the rezoning on behalf of the property owner pursuant to the terms of Contract No. 2022-137-COS.
- 3. CONFORMANCE TO DEVELOPMENT PLAN. Development shall conform with the Development Plan, entitled "The Osborn Residential Health Care Facility," which is on file with the City Clerk and made a public record by Resolution No. 12589 and incorporated into these stipulations and ordinance by reference as if fully set forth herein. The Development Plan is contingent upon the fulfilment of special public improvements requirements as outlined in the associated Development Agreement. Any proposed significant change to the Development Plan, as determined by the Zoning Administrator, shall be subject to additional action and public hearings before the Planning Commission and City Council. Where there is a conflict between the Development Plan and these stipulations, these stipulations shall prevail.
- 4. CONFORMANCE TO AMENDED DEVELOPMENT STANDARDS. Development shall conform with the amended development standards that are included as part of the Development Plan. Any change to the development standards shall be subject to additional public hearings before the Planning Commission and City Council.
- 5. CONFORMANCE TO DEVELOPMENT AGREEMENT. Development shall conform with the associated Development Agreement, Contract No. 2022-137-COS (approved by Resolution No. 12580). The property owner shall provide special public improvements in accordance with the Development

Ordinance No. 4560 Exhibit 2 Page 1 of 4 Agreement, including requirements for timing of completion of special public improvement and/or equivalent payments. Proposed special public improvements are subject to the approval of the Zoning Administrator. Should the Development Agreement not become effective, or if the Developer does not comply with the terms of the Development Agreement, the bonus building height as set forth in the Development Plan shall become null and void. Any change to the Development Agreement shall be subject to City Council approval.

- 6. MAXIMUM DWELLING UNITS DENSITY. Maximum density for a residential healthcare facility on the site shall be 115 specialized care beds and 132 minimal care units. The ratio of specialized care beds to minimal care units may be adjusted, however, the percentage of specialized care beds shall not be less than 35% of the total. Any increase in total beds or units shall be subject to Planning Commission and City Council approval as an amendment to this zoning case.
- 7. MAXIMUM BUILDING HEIGHT/BONUS BUILDING HEIGHT. No building on the site shall exceed 74 feet in height inclusive of rooftop appurtenances (the 74 feet of height includes 8 feet of bonus building height), measured as provided in the applicable section of the Zoning Ordinance. Any increase in the bonus building height shall be subject to additional action and public hearings before the Planning Commission and City Council and modification of the associated Development Agreement.
- 8. STREETLIGHTS. The owner shall replace the eastern most two (2) streetlights on E. Osborn Road with the current applicable standard as part the of the new development. The final site plan and civil improvement plans for the project shall indicate the new location for the pole/fixture and specify the information above.
- 9. INTERNATIONAL GREEN CONSTRUCTION CODE (IgCC). Final construction plans shall demonstrate compliance with the IgCC.
- 10. PROTECTION OF ARCHAEOLOGICAL RESOURCES. Any development on the property is subject to the requirements of Scottsdale Revised Code, Chapter 46, Article VI, Protection of Archaeological Resources, Section 46-134 Discoveries of archaeological resources during construction.

#### **DEDICATIONS**

- 11. RIGHT-OF-WAY DEDICATIONS. Prior to issuance of any permit for the development project, the property owner shall make fee-simple right-of-way dedications to the City of Scottsdale in accordance with zoning site plan.
- 12. PUBLIC NON-MOTORIZED ACCESS EASEMENT. Prior to issuance of any permit for the development project, the property owner shall dedicate a continuous Public Non-Motorized Access Easement to the City of Scottsdale to contain the public sidewalk in locations where the sidewalk crosses onto private property of the development project, except for the walkway area described in the pedestrian walkway license agreement outlined in Contract No. 2022-137-COS.
- 13. LICENSE AGREEMENT FOR PUBLIC ACCESS. In accordance with the terms of Contract No. 2022-137-COS, the property owner shall record a pedestrian walkway license agreement in the form specified in Contract No. 2022-137-COS, to establish the license for the public use of the walkway to be constructed across the property along the southern boundary of the property.

#### **INFRASTRUCTURE**

- 14. CONSTRUCTION COMPLETED. Prior to issuance of any Certificate of Occupancy or Certification of Shell Building, whichever is first, for the development project, the property owner shall complete all the infrastructure and improvements required by the Scottsdale Revised Code and these stipulations.
- 15. STANDARDS OF IMPROVEMENTS. All improvements (curb, gutter, sidewalk, curb ramps, driveways, pavement, concrete, water, wastewater, etc.) shall be constructed in accordance with the applicable City of Scottsdale Supplements to the Maricopa Association of Governments (MAG) Uniform Standard Specifications and Details for Public Works Construction, Maricopa Association of Governments (MAG) Uniform Standard Specifications and Details for Public Works Construction, the Design Standards and Policies Manual (DSPM), and all other applicable city codes and policies.
- 16. CIRCULATION IMPROVEMENTS. Prior to issuance of any permit for the development project, the property owner shall submit and obtain approval of construction documents to construct transportation improvements in accordance with the zoning site plan.
- 17. REFUSE IMPROVEMENTS. Prior to issuance of any permit for the development project, the property owner shall submit and obtain approval of construction documents to construct refuse improvement in accordance with zoning refuse plan.
- 18. WATER AND WASTEWATER IMPROVEMENTS. Prior to issuance of any permit for the development project, the property owner shall submit and obtain approval of construction documents to construct the following improvements:
  - a. WATER AND WASTEWATER
    - i. All water and wastewater infrastructure improvements, including any new service lines, connection, fire-hydrants, and manholes, necessary to serve the development.
  - b. WATER
    - Remove the existing private fire line on the west side of the site. Remove all fittings from mains in N 71st St and in E Osborn Rd and replace tees or taps/saddles with approved mainline couplings/spool pieces. Replace any Asbestos Cement Pipe segments or fittings as needed with City approved Ductile Iron Pipe.
    - ii. On east side of site, move proposed water service line and meter, from the N Scottsdale Rd watermain to the E Osborn Rd watermain. Work to be completed in accordance with city approved preliminary water basis of design report comments.
    - iii. Provide fire hydrant(s) and related water infrastructure adjacent to lot, in the locations determined by the Fire Department Chief, or designee.
  - c. WASTEWATER
    - i. Approved wastewater preliminary basis of design report proposed manhole removals are to be removed completely and replaced with straight run sewer pipe segment.

Ordinance No. 4560 Exhibit 2 Page 3 of 4

- ii. Each building shall have its own and separate sewer service connection to city sewer system.
- 19. WATER IN LIEU PAYMENT. Prior to issuance of any permit for the development project, the property owner shall, in lieu of constructing same, execute an in-lieu payment agreement and complete payment to the city for One Hundred Ninety-Five feet (195) of twelve (12) inch Ductile Iron Pipe watermain within N Scottsdale Rd.
- 20. DRAINAGE REPORT. With the Development Review Board submittal, the property owner shall submit a Drainage report in accordance with the Design Standards and Policies Manual for the development project.

Ordinance No. 4560 Exhibit 2 Page 4 of 4

# DRAFT

#### **RESOLUTION NO. 12589**

A RESOLUTION OF THE CITY COUNCIL OF THE CITY OF SCOTTSDALE, MARICOPA COUNTY, ARIZONA, DECLARING AS A PUBLIC RECORD THAT CERTAIN DOCUMENT FILED WITH THE CITY CLERK OF THE CITY OF SCOTTSDALE AND ENTITLED "THE OSBORN RESIDENTIAL HEALTH CARE FACILITY DEVELOPMENT PLAN".

WHEREAS, State Law permits cities to declare documents a public record for the purpose of incorporation into city ordinances; and

WHEREAS, the City of Scottsdale wishes to incorporate by reference amendments to the Zoning Ordinance, Ordinance No. 455, by first declaring said amendments to be a public record.

NOW, THEREFORE BE IT RESOLVED, by the Council of the City of Scottsdale, Maricopa County, Arizona, as follows:

Section 1. That certain document entitled "The Osborn Residential Health Care Facility Development Plan", attached as **Exhibit 1**, a paper and an electronic copy of which are on file in the office of the City Clerk, is hereby declared to be a public record. Said copies are ordered to remain on file with the City Clerk for public use and inspection.

PASSED AND ADOPTED by the Council of the City of Scottsdale, Maricopa County, Arizona this \_\_\_\_\_ day of \_\_\_\_\_, 2022.

> CITY OF SCOTTSDALE. an Arizona municipal corporation

ATTEST:

By: Ben Lane, City Clerk

By:\_\_\_\_\_ David D. Ortega, Mayor

APPROVED AS TO FORM: OFFICE OF THE CITY ATTORNEY

Sherry R. Scott, City Attorney By: Joe Padilla, Deputy City Attorney

> Resolution No. 12589 Page 1 of 1

#### **ATTACHMENT #3**

# **The Osborn** Residential Health Care Facility Scottsdale & Osborn

# **DEVELOPMENT PLAN**

1-ZN-2014#2 & 17-UP-2021



#### **PREPARED FOR**

Aspirant Development / The Empire Group of Companies

#### PREPARED BY

Berry Riddell, LLC John Berry, Esq. Michele Hammond, Principal Planner

> Resolution No. 12589 Exhibit 1 Page 1 of 114

#### **TABLE OF CONTENTS**

	Page
Development Team	3
Site Information	4
Project Overview	9
2035 General Plan	11
Old Town Scottsdale Character Area Plan	42
Planned Block Development (PBD)	61
Old Town Scottsdale – Urban Design & Architectural Guidelines (UDAG)	65
Scottsdale Sensitive Design Principles	76
Conditional Use Permit Criteria	79

#### **DEVELOPMENT TEAM**

Developer Aspirant Development / The Empire Group of Companies **Geoffrey Jacobs** 480-546-7900 gjacobs@builtbyempire.com

**Zoning Attorney Berry Riddell** John V. Berry, Esq. / Michele Hammond 480-385-2727 jb@berryriddell.com mh@berryriddell.com


Architect of Record Gensler Jay Silverberg, AIA / Stefan Richter 602-523-4900 jay\_silverberg@gensler.com stefan\_richter@gensler.com

Architectural Design Consultant **Douglas Sydnor Architect & Associates** Douglas Sydnor, FAIA 480-206-4593 doug sydnor@outlook.com

**Civil Engineer** SEG – Sustainability Engineering Group Ali Fakih, PE 480-588-7226 ali@azseg.com

Traffic Engineer Lokahi Group Jamie Blakeman. PE PTOE 480-536-7150 x200 jamie@lokahigroup.com

**Outreach Consultant Technical Solutions** Susan Bitter Smith / Prescott Smith 602-957-3434 sbsmith@techincalsolutionsaz.com prescott@technicalsolutionsaz.com



BERRY RIDDELL

Gensler









Resolution No. 12589 Exhibit 1 Page 3 of 114

#### **SITE INFORMATION**

#### Proposed Use: Residential Health Care Facility

#### Location:

- 3380 N. Scottsdale Road
- Southwest corner of Scottsdale Road & Osborn Road
- APN: 173-40-008D

#### Property Size:

- Total Site Area:
  - 3.59+/- gross acres
  - 2.57+/- net acres

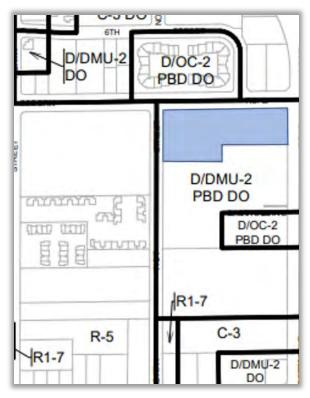
#### **Current Zoning**

• D/DMU-Type 2 PBD DO (Downtown/Downtown Multiple Use Type 2 Planned Block Development, Downtown Overlay); case 1-ZN-2014

#### Proposed Zoning

- D/DMU-Type 2 PBD DO (Downtown/Downtown Multiple Use Type 2 Planned Block Development, Downtown Overlay)
- Site plan modification and amended stipulations

#### Current Zoning Map



Resolution No. 12589 Exhibit 1 Page 4 of 114

#### Context Aerials – Existing Site



Resolution No. 12589 Exhibit 1 Page 5 of 114 Existing Streetscape – Scottsdale Road



#### <u>Proposed Streetscape – Scottsdale Road</u>

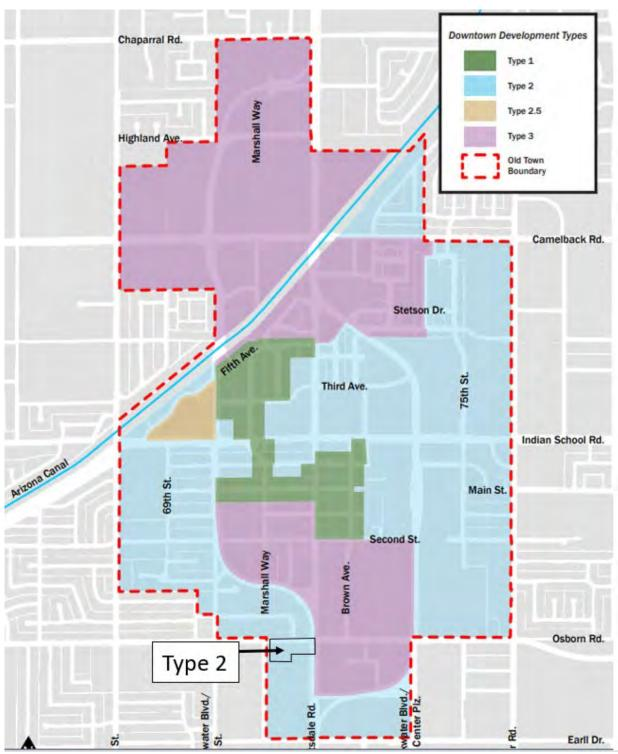


Resolution No. 12589 Exhibit 1 Page 6 of 114

#### **Proposed Site Plan**



#### Old Town Development Types



Source: Old Town Scottsdale Character Area Plan

Resolution No. 12589 Exhibit 1 Page 8 of 114

#### **PROJECT OVERVIEW**

#### **Development Request**

The existing zoning category is not being changed with this request. The request is to amend an existing development plan and zoning stipulations for a 3.59+/- gross acre property located at the southwest corner of Scottsdale Road and Osborn Road (the "Property") in Old Town Scottsdale to allow for the development of a residential health care facility with approximately 247 +/- units or beds consisting of both minimal (units) and specialized (beds) care and approximately 9,900+/- s.f. of non- residential uses (ie: restaurant, retail). The amendment would modify the previously approved D/DMU- Type 2 PBD DO zoning development plan approved in 2014 with case 1-ZN-2014 as stipulated (this Property is Site 2/Olive Garden site). The application also includes a request for a Conditional Use Permit ("CUP") for the proposed residential health care facility.

Residential Health Care: 247 units and/or beds\* on 3.59+/- gross acres

- 115 specialized (assisted living & memory care)
- 32 beds per gross acre
- 132 minimal (independent)
- 37 dwelling units per gross acre

\* Mix of minimal and/or specialized breakdown is conceptual only, but the percentage of specialized beds shall not be less than 35% of the total.

The site is adjacent to The Carter residential development and U.S. Egg to the south, Walgreens and Ten Wine Lofts residential to the north, First Baptist Church to the west, and Pebblestone gas station and convenience store to the east. The 45-acre HonorHealth Osborn Campus is located directly across Scottsdale Road to the northeast of the Property. The synergy of uses between the proposed residential health care use and existing adjacent HonorHealth campus and commercial businesses will bolster the economic vitality offering an ideal context for seniors to "age in place." The request complies with the Old Town Character Area Plan and 2035 General Plan as outlined below.

The proposal does not exceed the Planned Block Development ("PBD") base gross floor area ratio ("GFAR") of 1.4 and does not require any amended development standards to the setbacks and stepbacks. However, there is a request for additional height of 8-ft above the base 66-ft of building height resulting in a total 74-ft in height including mechanical appurtenances. The request for additional building height is achieved through the Special Improvement Bonus requirements per section 7.1200 of the Zoning Ordinance as outlined below.

The proposed development will exceed parking code requirements to provide ample guest parking for visitors with an overall requirement of 279 parking spaces (including parking for the ground level retail/restaurant) and 338 parking spaces provided, a surplus of 59 parking spaces. Resident amenities may include, but are not limited to, a fitness studio, clubroom, balconies/patios, a landscaped courtyard/herb garden, and swimming pool.

Resolution No. 12589 Exhibit 1 Page 9 of 114 The Property is located within the southern edge of Old Town near a range supporting land uses, The proposed residential health care facility will provide additional senior housing in Old Town complemented by nearby medical, cultural venues, recreation, retail, and support services.

#### **Cultural Improvements Program**

As required by the PBD, contributions to the Cultural Improvements Program include original works of art valued at one (1) percent of the applicable building valuation at the time of permitting in accordance with Zoning Ordinance Sec. 7.1000 is currently estimated at approximately \$560,000. Art will be integrated onsite or elsewhere within the Old Town setting. Details regarding the specific public art element(s) are still being refined.

#### Sec. 7.1200 Special Improvement Calculations (2023 CY)

CC= Contribution Cost CY = Calendar Year (at time of building permit) BH = Feet of bonus building height

#### > Bonus Height

Base building height in PBD = 66' Proposed increase in building height from 66' to 74' = bonus of 8' <u>Formula</u> CC = (BH times 10,000) times  $[1.035^{(CY-2013)}]$  $8 \times 10,000 \times [1.035^{(CY-2013)}] = $112,848$  for 2023

#### Total: \$112,848

A Development Agreement detailing the allocation of the special improvement bonus funds is being drafted and such Agreement will, in conformance with the applicable Ordinance provisions in effect at the time of the City Council vote, identify how such funds will be allocated.

#### **2035 GENERAL PLAN**

"Our future begins today. Building upon decades of planning and thousands of hours of community involvement, General Plan 2035 guides the physical development of Scottsdale and acts as a blueprint to enhance our community aspirations—Exceptional Experience, Outstanding Livability, Community Prosperity, and Distinctive Character—over the next 20 years."

The General Plan is a tool for guiding future development and contains community goals and policies on a variety of components that play a role in creating the community in which we live, work, and enjoy. These goals and policies are broken down into 24 elements. The 2035 General Plan organizes the 24 elements under the following chapters with a series of goals and policies. A summary of the development's conformance to these goals and policies is provided below.

- 1. Character & Culture
- 2. Sustainability & Environment
- 3. Collaboration & Engagement
- 4. Community Well-Being
- 5. Connectivity
- 6. Revitalization
- 7. Innovation & Prosperity

#### ✤ <u>CHACTER & CULTURE</u>

#### **Character Types**

Urban Character Types consist of higher-density residential, non-residential, and mixeduse neighborhoods, including apartments, high-density townhouses, business and employment centers, and resorts. Development in Urban Character Typesshould have pedestrian orientation, shade, activity nodes, and useable open spaces that encourage interaction among people. Building form and heights typically transition to adjacent Rural and Suburban Character Types. Taller buildings may be appropriate in Growth Areas, depending on context (see Growth Areas Element). Examples include Old Town Scottsdale, a mixed-use center of distinct urbandistricts; mixed-use portions of the Greater Airpark, particularly along Scottsdale Road; areas within the Scottsdale Road and Shea Boulevard Couplet; and the HonorHealth hospital/medical campus near Shea Boulevard and 90th Street.

#### **Character & Design Element**

#### <u>CD 1</u>

Determine the appropriateness of all development in terms of community goals, surrounding area character, and context.

CD 1.1 New and revitalized development should respond to the regional, citywide, and neighborhood contexts in terms of:

Resolution No. 12589 Exhibit 1 Page 11 of 114

- Scottsdale's southwestern, Sonoran Desert characteristics, such as climate, native plants, topography, and history/culture.
- Scottsdale as a part of a larger metropolitan area with a unique image, character, and identity within the regional setting.
- Relationships and sensitivity to surrounding land forms, land uses, and transportation corridors.
- Compatibility with and sensitive integration into established neighborhood character, including historical preservation policies.
- Contributions to citywide linkages of open space, Growth Areas, and Activity Areas.
- Creation of new or reinvention of the existing character of an area, when necessary.
- Physical scale relating to human experience.
- Visual impacts on and accessibility to public settings, significant natural features, and neighboring properties.
- Impacts on and sensitivity to the natural environment.
- Public buildings and facilities that demonstrate the above principles.

CD 1.2 Consider the effects of building height, overall development density, and building orientation on adjacent neighborhood character, privacy, and viewsheds

CD 1.3 Ensure that all development is a part of and contributes to established Character Types.

CD 1.4 Encourage transitions and blending of character between Character Types, including, open space areas, building height, massing, and orientation

**Response:** The D/DMU district allows for higher intensities in a mixed-use setting to encourage a synergistic lifestyle and appropriate balance of land uses with an enhanced pedestrian environment. The proposal for approximately 247+/- residential health care units or beds (both minimal and specialized) on approximately 3.59+/- gross acres will utilize the Downtown Ordinance's bonus provisions for an increase in height of 8-ft. However, no amended development standards are being requested for setbacks and stepbacks with this proposal.

The Property is currently occupied by the Olive Garden restaurant which will be closing in the near future. The site is surrounded by a variety of medical, retail/ support services, and multifamily residential and is across the street from the 45-acre HonorHealth's Osborn medical campus at the northeast corner of Scottsdale and Osborn. Beyond the immediately adjacent context, the Property is located within close range of numerous cultural venues, medical facilities, and service-related business. The key development consideration and design themes are summarized below and will be reiterated throughout the goals and policies discussion.

Key development considerations include, but are not limited to the following:

- Implementing architectural elements found throughout Old Town and responding to the Southwestern climate and Sonoran Desert environment through design, massing, material selection and landscaping
- Offering new senior housing options in the heart of Old Town located across the street from HonorHealth Osborn and numerous medical offices in the area

Resolution No. 12589 Exhibit 1 Page 12 of 114

- Revitalizing Old Town through redevelopment and synergistic land uses
- Providing ground level activity with 9,900+/- s.f. of non-residential uses along Scottsdale Road and a portion of Osborn Road
- Strengthening the economic success of Old Town through new development while preserving and bolstering area business
- Enhancing pedestrian connectivity through sidewalk connections and the expanded public paseo design, further promoting walkability
- Focus on sustainability through design, material selection, and building methods for the well-being of both residents and the community.

#### Conceptual Design



#### <u>CD 2</u>

Develop, maintain, and refine Character Areas and Character Area Plans to foster quality development and consistent character and context within various areas of the community.

CD 2.1 Set priorities for the creation and updating of Character Area Plans.

Resolution No. 12589 Exhibit 1 Page 13 of 114 CD 2.2 Character Area Plans should address "edges," places where two Character Areas meet or places where Scottsdale's boundaries abut other governmental jurisdictions, to ensure compatible transitions of character and connections.

CD 2.3 Ensure the involvement and participation of Character Area residents, businesses and property owners in planning and implementation.

**Response:** The proposed development complies with the Old Town Scottsdale Character Area Plan by bringing redevelopment that is contextually appropriate and implements pedestrian synergist land uses along Scottsdale and Osborn Road. Further discussion regarding the character area plan conformance is provided in the Old Town Scottsdale Character Area Plan ("OTSCAP") section below.

#### <u>CD 3</u>

# Foster quality design that enhances Scottsdale as a unique southwestern desert and tourism community through development review processes.

CD 3.1 Strengthen Scottsdale's economic and environmental attributes, distinctive character, and attractiveness through collaborative site planning and design.

CD 3.2 Use existing, and adopt new comprehensive polices, guidelines, and design standards for use in the design and development review process, to ensure public and private development responds to and enhances the diverse character and contexts within our Sonoran Desert community.

**Response:** As noted above with the key development considerations, the proposed architectural character, site layout, and landscaping design will respect the unique climate, vegetation, and Scottsdale's Old Town urban context. The building will utilize a combination of brick, synthetic plaster, composite wall panel, metal wall panel, and metal and glass guardrail systems, among other durable natural materials. In addition to the stepped building form, building massing will be mitigated with varied fenestration patterns and a combination of numerous recessed and cantilevered elements. The color palette invokes a Sonoran Desert inspired range of earth-tone and gray finishes with the use of lighter tones as accents bringing additional visual interest to the design.

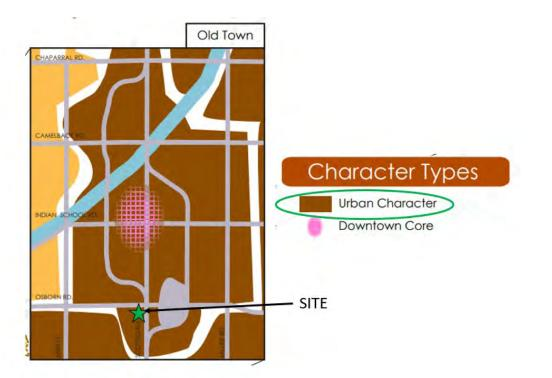
See the Scottsdale Sensitive Design Principles and Old Town Scottsdale Urban Design & Architectural Guidelines ("OTSUDAG") sections below for detailed responses regarding each principle.

#### <u>CD 4</u>

Enhance the design of streets and public spaces to improve Scottsdale's visual quality, experience, Sonoran Desert context, and social life.

CD 4.1 Promote contextually compatible streetscapes that correspond with the following classifications:

Resolution No. 12589 Exhibit 1 Page 14 of 114 Urban Streetscapes encourage pedestrian comfort, safety, and accessibility using decorative elements, such as arcade-covered walkways, shade, pedestrian lighting, decorative paving and street crossings, transit shelters, seating, waste receptacles, and landscaping. Urban Streetscapes strive for equality among pedestrians, bicyclists, and automobiles in the design of the public realm.



#### 2035 General Plan – Character & Design Element (Page 40 & 42)



Resolution No. 12589 Exhibit 1 Page 15 of 114 **Response:** Streetscapes have been improved to encourage pedestrian comfort, safety, and accessibility with the proposal. Sidewalks have been updated: 8' wide sidewalks along  $71^{st}$  street and Osborn are separated from back of curb by 4' of landscape area; the 8' sidewalk along Scottsdale Road is separated from back of curb by 6' of landscape area. With respect to the Scottsdale Road Street Guidelines, the Property is located within the Scottsdale Road Segment 2 – Downtown. The proposed landscape palette along Scottsdale Road incorporates Pistacia providing strong continuous thread from The Carter property. The tree palette along Osborn Road includes Heritage Live Oak to match and coordinate with existing Ten Wine Lofts to north. The entire frontage is treated as a green space with planting areas and pedestrian activation elements including accent paving, seating, shade, and art installation.

CD 4.5 Identify and establish consistent entrances to Scottsdale and, as appropriate, key gateways to neighborhoods and Character Areas so that residents and visitors have a sense of arrival.

**Response:** The Osborn contributes towards the pedestrian oriented Old Town atmosphere with activation of street frontages linking to the range of established uses in the area. As such, specific design considerations have been given to the street frontages maintaining context appropriate building massing, pedestrian-scaled architectural elements/overhangs, landscape shaded walkways, increased open space, and enhanced hardscape design. Lighting will be incorporated in a manner that strengthens the unique design of the project while maintaining safety for pedestrians.

### <u>CD 5</u> Promote the value and visual significance landscaping has on the character of the community.

CD 5.1 Employ appropriate heat island reduction techniques to reduce the effects of reflective heat and glare on buildings and paved surfaces.

CD 5.2 To the greatest extent possible, replace dead and dying landscaping with drought resistant plants to maintain or improve density pattern, shade, and area character.

**Response:** The landscape character will include predominately desert-lush design with a variety of Southwestern plants that will provide year-round color, shade, and texture for the site and demonstrated with the landscape plan. Vegetation will include plants proven to thrive in our desert climate while creating a shaded vegetative pedestrian experience greatly improving the existing condition of the site. Plant selection and thoughtful planting design will allow the development to use water efficiently throughout the site. Both the ground and 2<sup>nd</sup> levels will incorporate landscaping allowing pedestrians and residents to enjoy and benefit from landscaped open spaces, resulting in passive cooling and a reduced heat island effect.

Resolution No. 12589 Exhibit 1 Page 16 of 114

## <u>CD 6</u> Minimize light and noise pollution.

CD 6.1 Support Scottsdale's dark sky areas and designation as an Outdoor Light Control City by reducing light pollution, glare, and trespass where possible, while still attending to public safety needs.

CD 6.2 Encourage creative, energy-efficient, and high-quality designs for outdoor lighting that reflect the character of the local context.

**Response**: Lighting will be designed in a manner that is respectful of the surrounding Old Town context while maintaining safety for residents and visitors. Lighting designs will be commensurate with the quality architectural style proposed for the development, low-level with no glare or excessive intrusion for adjacent properties. Lighting will be placed in a thoughtful way to provide safe pedestrian wayfinding at night and highlight paths leading along street frontages in keeping with the Old Town setting.

# <u>CD 7</u>


## Honor Scottsdale's western and equestrian lifestyle.

CD 7.3 Celebrate the preservation of western and southwestern art, character, museum works, and architecture, both citywide and within Historic Old Town.

CD 7.4 Protect the heritage and Western character of the original Historic Old Town District through both the Character Area Plan and Urban Design and Architectural Guidelines.

**Response:** Honoring Western character, the proposed architecture takes cues from the historic Old Town context and surrounding building character through the building design, color selection, materials, and massing. See further details in the OTSCAP and OTSUDAG sections below.

2035 Conceptual Land Use Map



Source: 2035 General Plan

## Land Use Element

### <u>LU 1</u>

Enhance Scottsdale's economic viability by encouraging land uses that reinforce the city's reputation as the premier international tourist destination in the Southwest and sustain the city's role as a regional cultural center and economic hub. Land uses should be compatible with Scottsdale's character and physical appearance.

LU 1.1 Encourage land uses that preserve a high quality of life and further define Scottsdale's sense of place within the region.

Resolution No. 12589 Exhibit 1 Page 18 of 114 LU 1.3 Promote development patterns that integrate with and reinforce the character of an area. The city will continually review development patterns to ensure consistency of development in areas with fragmented or evolving patterns.

### LU 2

Sensitively transition and integrate land uses with the surrounding natural and built environments.

LU 2.1 Ensure neighborhood "edges" transition to one another through compatible land uses and development patterns.

**Response:** Integrating a residential health care community in Old Town across the street from HonorHealth Osborn brings physical and economic synergy, that will continue to enliven and enhance Old Town consistent with the goals and policies of the General Plan and OTSCAP by offering new housing options for seniors. This residential health care use is an ideal fit given the type of surrounding land uses. The building massing is designed to respectfully integrate with the surrounding building heights including Ten Wine Lofts (60-ft) and The Carter (66-ft). Further, the HonorHealth campus is entitled for building heights up to 150-ft.

### <u>LU 3</u> Maintain a balance of land uses to support a high quality of life.

LU 3.1 Allow for the diversity and innovative development patterns of residential uses and supporting services to provide for the needs of the community.

LU 3.2 Integrate housing, employment, and supporting infrastructure, primarily in mixed-use neighborhoods and Growth and Activity Areas, to support a jobs/ housing balance.

LU 3.3 Maintain a citywide balance of land uses and consider modifications to the land use mix to accommodate changes in community vision, demographic needs, and economic sustainability.

LU 3.4 Provide an interconnected, accessible open space system, which includes pedestrian and equestrian links, recreation areas, canals, and drainage ways.

LU 3.5 Engage the community in all land use discussions.

**Response:** The Osborn contributes towards a pedestrian oriented Old Town atmosphere by improving the pedestrian realm with activation of the adjacent street frontages (Scottsdale, Osborn and 71<sup>st</sup> Street) and the completion of the pedestrian paseo/public plaza along the southern edge of the property adjoining the existing pedestrian improvements provided with The Carter development directly to the south. Improving the pedestrian character of redevelopment sites is a key component to maintaining a thriving Old Town that minimizes focus on the automobile and encourages multimodal transportation. Additionally, Indian Bend Wash is located less than one mile to the east of the site and offers recreation opportunities to residents and employees. Old Town is designated as a Growth Area and integrating new senior living within close proximity to healthcare, support services, and multimodal transportation opportunities provides a greater

Resolution No. 12589 Exhibit 1 Page 19 of 114 balance of land uses to better serve the changing needs of a rapidly growing maturing population in Scottsdale.

## <u>LU 4</u>

# **Develop context appropriate land use patterns that support a variety of compatible mobility choices and services.**

LU 4.1 Integrate land uses and transportation systems to allow for a variety of mobility choices.

LU 4.2 Provide opportunities for pedestrian-oriented development, reduced parking demand, and context appropriate mobility choices.

LU 4.3 Locate regional land uses and intensities in Growth and Activity Areas to provide the greatest access to various modes of transportation.

**Response:** This Property is located at the southwest intersection of Scottsdale and Osborn Roads, approximately one-half mile north of Thomas Road and one-half mile south of Indian School Road with easy access to public transportation and is less than two miles away from the Loop 101, all of which provide regional access. By creating a comfortable and inviting pedestrian experience along the adjacent streets, The Osborn will encourage alternative modes of transportation, such as by foot, bicycle, bus and/or trolley. Encouraging these alternative means of transportation is inherent to downtown buildings as the Property is located near numerous restaurants, retail, medical, and cultural destinations.

The proposed building and site design with ground level retail/restaurant uses encourage residents and visitors to utilize Old Town for their everyday dining, social interaction, recreational, and cultural needs. In addition, the site is located within close proximity to significant destinations such the Museum of the West (MOW), Marshall Way and Main Street galleries, Scottsdale Artists School, Scottsdale Museum of Contemporary Art (SMOCA), Scottsdale Center for Performing Arts, Scottsdale Historical Museum, Scottsdale Stadium, Scottsdale Fashion Square Mall and The Waterfront.

# <u>LU 5</u>

# Promote land use patterns that conserve resources, including land, clean air, water, and energy.

LU 5.1 Encourage a variety of compatible mixed-use land uses within or next to Growth and Activity Areas, along major streets, and within particular Character Areas to reduce automobile use and improve air quality.

LU 5.2 Concentrate greater development intensities in Growth and Activity Areas, thereby reducing development pressures in low-density areas and conserving energy.

**<u>Response</u>**: Integrating residential health care into Old Town, which currently has limited senior housing options with no new residential health care developments in last two decades, will provide a wider range of housing choices for the aging residents of Scottsdale. The location of the Property across the street from HonorHealth Osborn, medical offices, restaurants, cultural amenities, and

Resolution No. 12589 Exhibit 1 Page 20 of 114 recreation opportunities is ideally situated for senior living. This synergy of land uses and concentration of residential in a mixed-use setting inherently allows for the conservation of resources, reduced vehicle trips, and improved air quality.

## <u>LU 6</u>

# Attract and retain diverse employment, business, and retail land uses to improve the economic well-being of Scottsdale's residents.

LU 6.1 Promote opportunities for the expansion and revitalization of employment and commercial uses within the city.

LU 6.2 Support well-planned, clustered employment centers of related or similar uses such as Healthcare and Research and Development land uses.

LU 6.3 Encourage commercial land uses of similar scale and character in proximity to or within medium- to high-density residential areas to promote walkable connections.

**<u>Response</u>**: The rezoning request will allow for the redevelopment of an underutilized site surrounded by a variety of supporting office/commercial and residential land uses that will offer services to the residents and visitors of The Osborn Equally, the addition of new senior residences in this downtown setting will bring additional sales tax dollars and jobs to Old Town further strengthening Scottsdale's economic stability and promoting the lifestyle qualities Scottsdale is known for.

## Arts, Culture & Creative Community Element

## <u>ACC 1</u>

# Continue to support, plan for, and manage Scottsdale's arts and culture programs and facilities.

ACC 1.1 Develop, implement, and regularly update arts and cultural strategic/master plans.

ACC 1.2 Broadly engage Scottsdale community members in arts and cultural planning.

ACC 1.3 Explore various techniques to expand the space available for arts exhibits, classes, performances, and other cultural activities.

**<u>Response</u>**: As required by the PBD overlay, contributions to the Cultural Improvements Program include original works of art valued at one (1) percent of the applicable building valuation is currently estimated at approximately \$560,000+/-. The art requirement will either be provided onsite or paid directly to the City for public art improvements in Old Town.

### ✤ <u>SUSTAINABILITY & ENVIRONMENT</u>

### **Open Space Element**

## <u>OS 5</u>

**Provide developed open space and outdoor opportunities in Scottsdale neighborhoods,** giving priority to areas that are most lacking open space.

OS 5.2 Locate publicly accessible and useable open spaces within Growth and Activity Areas and established neighborhoods.

OS 5.3 Capitalize on opportunities to create new, or connect and expand existing, open spaces in established areas when redevelopment occurs.

OS 5.5 Develop a series of linked public spaces throughout downtown that are connected by pedestrian corridors.

**Response:** The public plaza/paseo and pedestrian pathway will be expanded and improved from its current condition and designed to provide a meaningful and inviting public pedestrian connection from Scottsdale Road on the east to 71<sup>st</sup> Street on the west. Although open space in not required by ordinance in downtown developments, the development will result is 20,905 s.f. of open space, 18.6 % of the site.



# <u>OS 6</u>

Design and manage open spaces to relate to surrounding land uses and character.

OS 6.1 Evaluate the design of open spaces with the following primary determinants: aesthetics, neighborhood and service area needs, public safety, visual and functional connectivity, social and economic impacts, maintenance requirements, water consumption, drainage considerations, multi-use, Character Area, desert preservation, and wildlife corridor protection.

OS 6.3 Aesthetically and sensitively integrate utilities and other public facilities into open spaces.

OS 6.5 Provide ample shade in public open spaces as appropriate for the type of open space.

**Response:** The Osborn will help revitalize and energize a key intersection in Old Town by providing a synergistic land use adjacent to the HonorHealth Osborn medical campus and

Resolution No. 12589 Exhibit 1 Page 22 of 114 enhancing pedestrian connectivity in and around the site. The Property is located on the southern edge of Old Town, which makes it ideally situated for redevelopment. The proposed development will provide new senior housing in Old Town complemented by nearby medical services, cultural venues, recreation, retail, and support services.

### **Environmental Planning Element**

### <u>EP 1</u>

### Protect and enhance Scottsdale's human and Sonoran Desert habitats.

EP 1.3 Require developments to retain and integrate the Sonoran Desert ecosystem.

EP 1.4 Preserve local plants, wildlife, and natural resources to maintain the biodiversity and long-term sustainability of the area's ecology.

### **Response:**

- Project plans to preserve existing native and mature trees as well as provide new native and arid-adapted plant material which contribute to the broader surrounding environmental context.
- A goal of the project is to create a comfortable and walkable experience for users within an urban environment. An enhanced experience is achieved by increasing site shade and providing spaces for respite whether along a public sidewalk or the community paseo.

### <u>EP 2</u>

# Demonstrate and expand the city's leadership in environmental stewardship and sustainability.

EP 2.4 Expand Scottsdale's Green Building Program to maintain regional and national leadership in green and low-impact development.

#### **Response:**

- Use of local building material wherever possible
- Looking at embodied and operational carbon.
- Attention to wellness factor visual and spatial access to courtyards, patios and paseo.
- Attention to respite and access to outdoor areas for resident well being. Common as well as resident areas with access to outdoors.
- Natural lighting for resident well-being.
- Indoor environmental quality and use of low VOC finishes and sealants indoors.
- On site recycling
- On site vehicle charging. Preferred parking for low emission/hybrid vehicles.
- Landscape buffer at major streets.
- Balconies and shading devices provided in envelope. Northeast balconies providing shade to envelope.
- Comfortable outdoor areas that encourage use.
- Attention to acoustics for resident well being
- Attention to biophilia and connection to nature

Resolution No. 12589 Exhibit 1 Page 23 of 114

# <u>EP 3</u> Participate in local and regional efforts to improve air quality.

EP 3.1 Reduce automobile emissions through traffic management; transportation improvements; promotion of a wide variety of mobility options; travel demand reduction strategies; expansion of regional connectivity; and use of electric and alternative fuel vehicles

## **Response:**

- On site vehicle charging. Preferred parking for low emission/hybrid vehicles.
- Attention to Indoor environmental quality and use of low VOC finishes and sealants indoors.
- Inclusion of bike racks and bike storage to connect urban commuters to transit network.
- Access to local and regional mass transit as buses
- Encourage residents to carpool or use shuttles to special events and activities

# <u>EP 5</u>

# **Encourage environmentally sound green buildings and low-impact site plans that support sustainable desert living.**

EP 5.2 Increase the use of green infrastructure, including low-impact development (LID) stormwater management techniques, such as curb openings and permeable pavement.

EP 5.3 Construct durable and sustainable buildings using green building principles.

EP 5.4 Promote passive solar site and building design strategies that recognize and respond to the Sonoran Desert climate.

EP 5.5 Expand Green Building construction standards to include all new and remodeled residential and commercial buildings.

# **Response:**

- Providing LID items such as curb cuts and permeable paving.
- Permeable paving provided near root zones to promote tree and planting vitality and increased soil percolation.

# <u>EP 7</u>

# Identify and reduce heat islands.

EP 7.1 Identify areas most impacted by the heat island effect, and prioritize mitigation for these areas to reduce heat impacts.

EP 7.2 Incorporate development strategies such as shared parking models and the use of "cool materials" (e.g., landscaping, green roofs, reflective pavement, heat reduction asphalt coatings, permeable concrete, and treated dirt areas) to help reduce the heat island effect.

Resolution No. 12589 Exhibit 1 Page 24 of 114 EP 7.3 Develop and support programs, such as a Tree Canopy Plan, that identify and increase vegetation and shading in areas of high pedestrian activity.

EP 7.4 Promote the long-term management and maintenance of urban and open area vegetation and protect and expand the provision of private and public open spaces to reduce the heat island effect.

EP 7.5 Minimize asphalt and promote alternative parking surfaces.

### Response:

- Removal of existing large asphalt parking lot contributes to reduction of heat island. All parking provided in covered/shaded spaces.
- Use of shade network between buildings to provide shaded pedestrian paseo.
- Provide 75% shade cover at public sidewalks with tree shade.
- Use of permeable paving to increase percolation.
- Use of low albedo concrete paving with Solar Reflectance Index value.
- Specification of plant and accent material with low maintenance requirements.
- Recommendation for maintenance practices which promote more shade coverage at ground plane. Recommendation against shared round shrubs as they provide shade less and are not as visibly appealing.
- Proposed multistory structure that minimizes heat absorbing roof area given the total building area
- Light colored roof to minimize heat gain

## <u>EP 8</u>

# Plan, prepare, and adapt for significant climate impacts on city infrastructure and operations.

EP 8.1 Develop, adopt, and implement climate action and resiliency strategies that address areas of climate mitigation planning such as emissions, drought, energy, transportation, and extreme heat.

EP 8.2 Increase energy efficiency in buildings and vehicle fleets.

EP 8.3 Encourage use of clean, renewable energy sources.

EP 8.4 Employ green building and green infrastructure best practices.

EP 8.5 Establish land use and mobility plans that decrease transportation carbon emissions.

EP 8.6 Encourage waste reduction and water conservation.

Resolution No. 12589 Exhibit 1 Page 25 of 114

### **Response:**

- Specification of plant material, which is drought tolerant, arid-adapted and extreme-heat tolerant.
- Proposed water feature at paseo promotes evaporative cooling and a more comfortable climate.
- Inclusion of bike racks and bike storage to connect urban commuters to transit network.
- Potential for flooding reduced with green infrastructure / LID practices.
- Use of local building material wherever possible
- Looking at embodied and operational carbon.
- Exterior ceiling fans for air movement and cooling of spaces where appropriate

### **Conservation Element**

### CONSV 1

# Achieve a sustainable balance between the conservation of natural resources and development of the built environment.

CONSV 1.1 Promote local and regional public and private partnerships to reduce natural resource consumption, such as aggressive conservation, reuse, and recycling programs.

### CONSV 1.4 Encourage landscape

designs that promote water conservation, prevent erosion, reduce the heat island effect, and decrease stormwater runoff.

#### **Response:**

- Specification of plant and accent material with low maintenance requirements.
- Use of shade network between buildings to provide shaded pedestrian paseo.
- Provide 75% shade cover at public sidewalks with tree shade.
- Use of permeable paving to increase percolation.
- Specification of plant material, which is drought tolerant, arid-adapted and extreme-heat tolerant.
- Potential for flooding reduced with green infrastructure / LID practices.

### CONSV 2

### Protect and manage Sonoran Desert biodiversity and native ecosystems.

CONSV 2.1 Preserve, salvage, and/or restore native plants, wildlife habitat, and natural resources to maintain the biodiversity and long-term sustainability of the area's desert ecology and character.

CONSV 2.2 Encourage landscaping that limits the amount of grass and makes optimal use of native desert plants.

Resolution No. 12589 Exhibit 1 Page 26 of 114

### **Response:**

- Project plans to preserve existing native and mature trees as well as provide new native and arid-adapted plant material which contribute to the broader surrounding environmental context.
- Specification of plant and accent material with low maintenance requirements.
- Specification of plant material that is arid-adapted and appropriate for the climate.
- No turf areas proposed for project.

### CONSV 4

#### Conserve water and encourage the reuse of wastewater.

CONSV 4.7 Support rainwater harvesting and stormwater capture in site planning and building design.

CONSV 4.8 Explore new and evolving water conservation and reuse technologies and use them as appropriate.

#### **Response:**

- Sloping rainwater to landscape planters.
- Increased site percolation with incorporation of permeable paving.
- Provide curb cuts to provide supplemental irrigation to landscape planters.
- Drip irrigation and smart controller system to conserve water use and manage precipitation on site.
- Few exterior water features

### **Energy Element**

### <u>E 2</u>

### **Reduce per capita energy consumption and promote energy efficiency.**

E 2.3 Explore emerging smart energy technologies.

E 2.4 Support development of regional waste-to-energy facilities.

E 2.5 Encourage local industries to adopt energy efficiency measures and renewable energy to minimize the environmental impacts of their operations.

#### **Response:**

- Provide energy efficient HVAC systems and equipment
- Provide interior room light sensors to reduce energy consumption

### <u>E 3</u>

Promote building and site designs that maximize energy efficiency.

Resolution No. 12589 Exhibit 1 Page 27 of 114 E 3.1 Encourage the use of natural properties and sustainable building systems (e.g., sun, shade, thick walls, insulation) to reduce the demand for and use of mechanical cooling and heating systems.

E 3.2 Encourage the use of drought tolerant landscaping to reduce summer solar heat gain.

E 3.3 Promote solar energy opportunities in building and site design.

E 3.4 Incorporate healthy, resource- and energy-efficient materials and methods in design, construction, and remodeling of buildings.

E 3.5 Orient buildings and lots in ways that minimize summer solar heat gain, maximize roof solar access and natural ventilation, and limit roof solar access obstructions of neighboring structures.

E 3.6 Improve the energy efficiency of the building envelope, heating and cooling systems, lighting, and appliances.

### **Response:**

- Specification of plant material, which is drought tolerant, arid-adapted and extreme-heat tolerant.
- Use of permeable paving to increase percolation.
- Use of low albedo concrete paving with Solar Reflectance Index value.
- Use of local building material wherever possible
- Looking at embodied and operational carbon.
- Attention to wellness factor visual and spatial access to courtyards, patios and paseo. Attention to respite and access to outdoor areas for resident well-being. Common as well as resident areas with access to outdoors.
- Natural lighting for resident well-being.
- Indoor environmental quality and use of low VOC finishes and sealants indoors.
- On site recycling
- On site vehicle charging. Preferred parking for low emission/hybrid vehicles.
- Landscape buffer at major streets.
- Balconies and shading devices provided in envelope. Northeast balconies providing shade to envelope.
- Comfortable outdoor areas that encourage use.
- Minimize or eliminate building envelope exterior cooling and heat infiltration

### ✤ <u>COLLABORATION & ENGAGEMENT</u>

### **Community Involvement Element**

## <u>CI 1</u>

# Seek early and ongoing community involvement through broad public input in project and policy-making discussions.

CI 1.1 Maximize opportunities for early notification of proposed projects using a variety of methods.

CI 1.2 Use public involvement plans to identify and engage interested parties and provide opportunities for information exchange.

**Response:** Public participation and community outreach is an important part of the rezoning process. Technical Solutions began neighborhood outreach early in the process and maintains ongoing dialogue with the community and stakeholders. Feedback from one-on-one meetings, phone calls, and the required open house is shared with City Staff and memorialized in the Public Participation plan submitted with the zoning application.

### ✤ <u>COMMUNITY WELL-BEING</u>

### **Healthy Community Element**

#### HEALTHY COMMUNITY ELEMENT

Scottsdale has long been viewed as a healthy community. Clean air, sunshine, and natural desert beauty attracted early settlers to the city. The warm, dry desert air made Scottsdale a magnet for health seekers searching for relief from ailments. This trend is still prevalent today, with tourists seeking abundant sunshine, rejuvenation, and medical care in our many resorts, spas, and high-quality healthcare system. This visitation trend is also largely responsible for the development of Scottsdale's excellent healthcare system. The health of a community, however, involves more than just remedy for ailments. A healthy community balances exceptional healthcare services and prevention aids, with the physical, social, cultural, and environmental needs of all community members.

Today, Scottsdale has one of the largest per capita senior citizen populations in the country. The community celebrates and prepares for its increased human longevity through intergenerational opportunities; older adult support; providing a continuum of care; and offering activities that allow seniors to age-in-place. Scottsdale also provides exceptional parks, community centers, and recreational facilities that serve residents and visitors of all ages.

Furthermore, the city has been repeatedly recognized for its efforts to improve the wellbeing of local youth and families, including: classes and programs for children; sports and recreation programs; critical human services; access to informational resources and

> Resolution No. 12589 Exhibit 1 Page 29 of 114

early learning and literacy programs at four library branches; and promoting family self-sufficiency.

# <u>HC 3</u> Build on Scottsdale's leadership role in wellness and healthful living.

HC 3.1 Provide quality recreation, community events, and neighborhood services that foster physical activity and encourage healthful living.

HC 3.4 Continue to foster and market Scottsdale as a resort, wellness, rejuvenation, and healthcare destination.

**Response:** The Property offers all the key ingredients for a residential health care facility given its ideal location with proximity to state of the art medical care, support services, cultural amenities, retail/support services, recreational opportunities, and multimodal transportation alternatives promoting healthful living and maintaining a Scottsdale lifestyle for our seniors. The proposed development offers a continuum of care by providing independent, assisted living, and memory care units with a range of floor plans and options.

Memory care is provided with nurse stations, medical storage room, and its own separate activity and community dining space to keep residents safe from wandering. Assisted living residents require assistance with daily activities of living and are provided shared community space and wellness support along with the independent living residents. Community spaces provided include community dining and great room, fitness, library, music, theater, and game room to promote resident health and wellness as identified on the floor plan.

## <u>HC 5</u>

# Accommodate the physical, social, and economic needs of Scottsdale's senior citizen population in community decisions.

HC 5.1 Address the increasing needs of Scottsdale's senior citizen population by:

- Providing opportunities for older citizens to interact with the community;
- Promoting a variety of choices in residential living options;
- Supporting and promoting the provision of elder care services from public and private providers, including employers;
- Meeting their changing mobility needs; and
- Promoting aging-in-place initiatives.

HC 5.2 Work collaboratively with public and private partners to plan for the needs of Scottsdale's aging population.

**Response:** As the Scottsdale's population continues to age, there will be a growing need for alternative residential options for our residents. Given the demographics and land uses surrounding the Property, the site is ideally situated for adults to age in place. Nearby HonorHealth Osborn medical campus, Granite Reef Senior Center, Civic Center Library, Scottsdale Stadium, Paiute Neighborhood Center, and Indian Bend Wash, provide adults the opportunity to maintain a vibrant

Resolution No. 12589 Exhibit 1 Page 30 of 114 and active lifestyle while living in a residential health care facility that is suited for their range of needs. Volunteer opportunities included, but are not limited to, Museum of the West, HonorHealth, Civic Center Library, and numerous art and gallery opportunities. The nearby established residential communities also foster the opportunity for families to live closely, enhancing a sense of community and comfort for seniors.

### <u>HC 6</u>

# Foster a caring community where people are involved in community life, citizens help each other, and youth, families, and older adults are nurtured and supported.

HC 6.1 Create a sense of belonging among residents and visitors by:

- Promoting opportunities that bring people together;
- Enhancing intergenerational activities;
- Programming that fosters civil dialogue and mutual understanding; and
- Encouraging broad participation in local neighborhoods and community-wide activities.

**<u>Response</u>**: This development enhances the intergenerational aspects and sense of belonging promoted in the General Plan by providing an opportunity for seniors to age in place in the heart of Old Town benefiting from the range of nearby social, entertainment, recreational, volunteer, and medical uses.

### **Housing Element**

### <u>H 3</u>

# Provide housing options that allow for all generations of Scottsdale residents to continue to live here, regardless of life stage or ability.

H 3.1 Develop the full spectrum of senior housing options in locations served by public transportation or within reasonable walking distance to health services and community facilities.

H 3.2 Promote housing opportunities and accessible living environments that allow seniors to age-in-place, either in the same home, assisted living facilities, continuing care facilities, or other housing types within the same community. Sensitively integrate and connect these facilities into neighborhoods.

H 3.3 Encourage intergenerational interaction by linking housing with community facilities.

**Response:** Providing a variety of housing options that address the needs of multiple demographics contributes to a strong economic base. Old Town Scottsdale and surrounding area have a growing senior population but housing options for this cohort are currently limited. This proposal will meet the growing need for senior living and contribute to the long-term economic prosperity of the surrounding area by providing residents the opportunity to age in place. Further, the development will help diversify the local economy and support a sustainable economic future as the City continues to grow, change, and mature.

Resolution No. 12589 Exhibit 1 Page 31 of 114

## **Recreation Element**

# <u>R 2</u>

**Provide and enhance recreational opportunities that meet the diverse needs of Scottsdale's citizens and visitors.** 

R 2.5 Develop and maintain a citywide interconnected network of trails to provide valuable recreation and fitness opportunities for residents and visitors. Where possible, trails should connect to neighborhoods and serve major destinations.

R 2.6 Provide multi-generational recreation programming and facilities, that consider the full spectrum of community and special social or physical needs, interests, and financial resources.

**Response:** The Osborn intends to provide wellness and recreational amenities for its residents within the community itself. However, the site benefits from numerous walkable opportunities throughout Old Town and is located within three-quarters of a mile from the Indian Bend Wash recreation open space system directly to the east of the Property.



## **Safety Element**

## <u>S 6</u>

# **Protect the health, safety, and welfare of the public from the impacts of flooding.**

S 6.1 Identify drainage system needs, and make improvements where flood control problems exist

**Response**: A drainage report is provided with the zoning application addressing the public safety and welfare of residents with respect to drainage systems in conformance with City requirements.

## ✤ <u>CONNECTIVITY</u>

## **Circulation Element**

<u>C 1</u>

Design and improve transportation corridors to safely and efficiently move people and goods.

Resolution No. 12589 Exhibit 1 Page 32 of 114 C 1.1 Support the public transit system to assure adequate and affordable access to and within our community for citizens, employees, visitors, and businesses through the use of future technologies and micro-mobility options.

C 1.2 Coordinate transportation and land use planning to enhance an integrated, sustainable transportation system that promotes livable neighborhoods, economic vitality, safety, efficiency, mode choice, and adequate parking.

C 1.5 Incorporate strategies and technologies that efficiently move people, improve transportation system capacity and enhance mobility choices.

C 1.7 Retrofit aging neighborhood infrastructure and streets and create non-motorized neighborhood connections to enhance livability, safety, accessibility, and comfort.

**Response:** The Property is located on the southwest corner of Scottsdale and Osborn Roads, with immediate access to public transportation, and is less than two miles away from the Loop 101, which provides regional access. Existing public transportation options include both trolley and bus service. Valley Metro bus Route 72 runs along Scottsdale Road immediately adjacent to the site. Trolley route MLHD runs along Miller Road and provides access from the Granite Reef Senior Center north to Mustang Library. Trolley route CM68 runs along Camelback Road and 68<sup>th</sup> Street through Old Town connecting to the Paiute Neighborhood Center in route to Scottsdale Community College. Valley Metro transit Route 50 runs along Camelback Road and Route 41 runs along Indian School Road providing east-west connections through the Valley. Beyond the immediately adjacent context, the Property is located within close proximity to numerous cultural venues, medical, and service-related business. The Property is well situated to benefit and further enhance Old Town's walkable environment through streetscape sidewalk connectivity and the internal pedestrian pathway and public plaza, which connects Scottsdale Road to 71<sup>st</sup> Street.

Resolution No. 12589 Exhibit 1 Page 33 of 114

### <u>Transit Routes</u>



*Source: scottsdaleaz.gov/trolley* 

# <u>C 2</u>

# **Reduce the number, length, and frequency of automobile trips to improve air quality, reduce traffic congestion, and enhance quality of life and the environment.**

C 2.1 Encourage a mix of land uses that will reduce the distance and frequency of automobile trips and support mobility choices.

C 2.2 Integrate a variety of mobility choices along local and regional transportation corridors.

C 2.3 Reduce demands on transportation networks by using trip reduction strategies and travel demand management techniques, including technology and applications, telecommuting, alternative work schedules, carpooling, and transit/bicycling incentives in order to provide travelers with effective choices to improve travel reliability.

C 2.4 Work with employers to provide incentives and encouragement for trip reduction strategies.

C 2.5 Promote non-motorized travel for short neighborhood trips.

**Response:** As mentioned above, the Property is well-situated for regional access while also taking advantage of transit opportunities and promoting walkability. The Osborn implements a range of

Resolution No. 12589 Exhibit 1 Page 34 of 114 General Plan goals including the integration of new high-quality, vibrant architecture, and context appropriate site planning, creating a pedestrian presence with ground level activity and shade through landscaping. The development also provides senior residential housing options within the Old Town mixed-use context, thereby reducing trip generation. A traffic report is provided with the zoning submittal.

## <u>C 3</u>

# **Continue to develop an effective, safe, and connected multimodal transportation system** (e.g., streets, trails, bikeways, shared-use paths, transit).

C 3.2 Create a diversity of mobility choices in Growth and Activity Areas, which have the greatest intensity of development.

C 3.5 Increase accessibility to transit options through non-motorized and other transit connections, such as, neighborhood circulators; on-demand transportation network companies; improved/enhanced sidewalks, multimodal paths, bicycle lanes; and non-motorized options for the final mile to reach public transit services.

C 3.6 Create, preserve, and enhance multimodal connections between residential areas and neighborhood-supporting land uses.

**Response:** The proposed residential health care use is integrated in the heart of the Old Town Growth Area near medical, support services, entertainment, and cultural opportunities with multimodal transportation options as well as transportation services offered for the residents of The Osborn. The well-located site offers convenient connectivity to residential neighborhoods, community buildings/services and recreational opportunities as well.

## <u>C 8</u>

Provide a comfortable and accessible transportation system to increase ability to reach goods, services, and activities. Many factors affect accessibility, including mobility (physical movement), the quality and affordability of transportation options, transportation system connectivity, and land use patterns.

C 8.1 Provide pedestrian safety, comfort, and amenities that reflect streetscape design and character of an area.

C 8.2 Consider the needs of all community members and visitors as well as the special needs of children, seniors, and people with impaired mobility in the planning and design of the transportation system.

**<u>Response</u>**: The streetscape design and ground level activity will allow comfort and ease of walkability for residents, guests and Old Town patrons. Hardscape, landscape, lighting, and wayfinding will respect the user and provide unified connectivity to the established pedestrian network. Streetscapes have been improved to encourage pedestrian comfort, safety, and accessibility with the proposal. Sidewalks have been updated: 8' wide sidewalks along 71<sup>st</sup> street and Osborn are separated from back of curb by 4' of landscape area; the 8' sidewalk along

Resolution No. 12589 Exhibit 1 Page 35 of 114 Scottsdale Road is separated from back of curb by 6' of landscape area. With respect to the Scottsdale Road Street Guidelines, the Property is located within the Scottsdale Road Segment 2 – Downtown. The proposed landscape palette along Scottsdale Road incorporates Pistacia providing strong continuous thread from The Carter property. The tree palette along Osborn Road includes Heritage Live Oak to match and coordinate with existing Ten Wine Lofts to north. The entire frontage is treated as a green space with planting areas and pedestrian activation elements including accent paving, seating, shade, and art installation.

### **Bicycling Element**

## <u>B 1</u>

## Develop continuous, accessible, and interconnected bicycle networks.

B 1.1 Continue to participate in regional bikeway system planning.

B 1.2 Promote convenient connections between on-street and off-street bicycling networks throughout the city and with neighboring jurisdictions.

B 1.3 Continue to integrate bicycle lanes and buffered bicycle lanes through street restriping and other techniques.

B 1.4 Continue to expand and enhance off-street bicycling networks, and connect them to existing and planned on-street bicycle networks.

**<u>Response</u>**: The existing bike lanes along Osborn Road will be maintained, which provide connectivity to the Indian Bend Wash and Arizona Canal path system. Bicycle racks will be provided onsite in conformance with City standards.

# \* <u>REVITALIZATION</u>

## **Neighborhood Preservation & Revitalization Element**

### <u>NPR 1</u>

# Preserve and enhance the character, identity, and quality of Scottsdale's diverse neighborhoods.

NPR 1.1 Support innovative, well-designed, sustainable building construction and rehabilitation to enhance neighborhood character and identity.

NPR 1.2 New construction and exterior remodels or renovations should sensitively address neighborhood character and transition areas.

**<u>Response:</u>** Redevelopment and revitalization of the site for a new residential health care community brings a wide range of amenities including, but not limited to, ground level retail/restaurant space open to the public, enhanced landscape and hardscape, shade, improved

Resolution No. 12589 Exhibit 1 Page 36 of 114 pedestrian connectivity, sensitive edge buffering, vibrant architecture, public art, placemaking and underground parking. Due to unique site constraints, and given its infill nature with three street frontages, the builder is requesting a height amendment from 66-ft to 74-ft (8-ft increase) consistent with the Type 2 development standards and bonus provisions. However, no amended development standards are being requested for setbacks and stepbacks to maintain sensitive edge conditions and transitions to the adjacent built environment.

## <u>NPR 5</u>

### **Promote neighborhood interaction to help create and maintain strong communities.**

NPR 5.1 Preserve existing and create new public gathering spaces within walking distance of residential areas.

NPR 5.3 Encourage physical and social links between non-residential and residential land uses.

**Response:** The Osborn contributes towards a pedestrian oriented Old Town atmosphere by improving the pedestrian realm. This is achieved with activation of the adjacent street frontages and the completion of the pedestrian paseo/public plaza along the southern edge of the property adjoining The Carter development directly to the south. Improving the pedestrian character of redevelopment sites is a key component to maintaining a thriving Old Town.

### Conservation, Rehabilitation, & Redevelopment Element

### <u>CRR 1</u>

# Support high-quality, context-appropriate redevelopment, rehabilitation, and conservation to promote long-term neighborhood stability.

CRR 1.1 Support redevelopment that is sensitive to the identity and character of Scottsdale's maturing neighborhoods.

CRR 1.2 Continue strategic and proactive intervention efforts for property redevelopment, rehabilitation, and maintenance on properties beginning to show signs of decline, so as to prevent further progression of blight, distress, underutilization, or deterioration.

CRR 1.3 Support the proactive participation of affected residents and business owners during the planning and implementation of redevelopment and neighborhood conservation projects.

CRR 1.5 Protect established areas/neighborhoods by promoting context-appropriate infill development; sensitive neighborhood and property assemblage; and innovative adaptive reuse of existing community resources and historic properties.

CRR 1.6 Upgrade substandard infrastructure during redevelopment and rehabilitation projects.

**Response:** The redevelopment of this Property for a residential health care facility will bring new vibrant architecture and design to a suburban-style single user site with a vase asphalt surface parking that was developed under the previous C-2 zoning. The design of this infill development site, which is located in the heart of Old Town, took inspiration from surrounding architecture as

Resolution No. 12589 Exhibit 1 Page 37 of 114 well has the historic Old Town context through building massing, materials, color and detailing while respecting the Southwestern climate. As demonstrated in the Public Participation plan submitted with the zoning application, neighborhood outreach is ongoing throughout the process to ensure dialogue with the community regarding the request.

# <u>CRR 2</u>

# Sustain long-term economic well-being through redevelopment, rehabilitation, and conservation.

CRR 2.1 Support and encourage public and private economic reinvestment in declining areas.

CRR 2.2 Encourage reinvestment that positively impacts the visual impressions and experiences of residents, businesses, and visitors.

CRR 2.3 Promote redevelopment and rehabilitation of older commercial areas to maintain Scottsdale's standing as one of the major retail, restaurant, and entertainment destinations within the metropolitan area.

CRR 2.4 Foster redevelopment and rehabilitation of mature employment centers to enhance Scottsdale's commercial property inventory and provide new job opportunities.

CRR 2.5 Encourage healthy, resource- and energy-efficient building materials and methods during conservation, rehabilitation, and redevelopment efforts.

**Response:** Revitalizing and redeveloping properties is a critical part of the economic vitality of the community as it matures and grows. Integrating additional senior housing options in Old Town is essential for the continuing economic growth and sustainability of Scottsdale. The project implements this General Plan goal by integrating a residential health care community in a mixed-use setting with convenient access to medical, shops, galleries, museums, and major transportation corridors. The Osborn will reinvigorate the intersection of Scottsdale and Osborn and enhance the quality of life for the aging residents of Scottsdale. This redevelopment will stimulate additional taxpayer dollars, provide additional jobs, and encourage more infill development of aging properties. Use of efficient sustainable building materials will be implemented as discussed above under the Environmental Planning Element.

# **Growth Areas Element**

# <u>GA 1</u>

# Direct growth in areas of the city that can support a concentration of development density and intensity, as well as a broad mix of uses.

GA 1.1 Designate Growth Areas in locations:

- With infrastructure capacity to accommodate higher levels of activity and a mix of uses;
- Where infrastructure upgrade/extension will be most cost-effective;
- With multimodal transportation access;
- Needing focused reinvestment;

Resolution No. 12589 Exhibit 1 Page 38 of 114

- Where regional attractions exist or are planned; and/or
- That will reduce development pressures in lower-intensity areas of the city.

GA 1.3Ensure that such development sensitively responds to neighborhoods, infrastructure, and character within and next to Growth Areas.

GA 1.4Accommodate the highest intensity of development in designated Growth Areas. In some cases, Character Area Plans may be more specific on appropriate locations for higher intensity development within both Growth and Activity Areas.

GA 1.5Identify Growth and Activity Area "edges," and incorporate context-appropriate transitions between these "edges" and adjacent neighborhoods to minimize the impacts of higher-intensity development.

**Response:** Integrating a residential health care community in Old Town adjacent to HonorHealth Osborn brings physical and economic synergy, that will continue to enliven and enhance Old Town consistent with the goals and policies of the General Plan and OTSCAP by offering new housing options for seniors. This residential health care use is an ideal fit given the range of surrounding land uses. The building massing is designed to respectfully integrate with the surrounding building heights including Ten Wine Lofts (60-ft) and The Carter (66-ft). Further, the HonorHealth campus is zoned for building heights up to 150-ft.

Redevelopment and revitalization of the site brings a wide range of amenities including, but not limited to, ground level retail/restaurant space open to the public, enhanced landscape and hardscape, shade, improved pedestrian connectivity, sensitive edge buffering, vibrant architecture, public art, placemaking and underground parking. Due to unique site constraints and given its infill nature with three street frontages, the builder is requesting a height amendment from 66-ft to 74-ft (8-ft increase) consistent with the Type 2 development standards and bonus provisions. However, no amended development standards are being requested for setbacks and stepbacks to maintain sensitive edge conditions and transitions to the adjacent built environment.

### <u>GA 2</u>

# Improve access to automobile, transit, and other mobility options to, from, and within Growth and Activity Areas.

GA 2.1 Coordinate a balanced multimodal circulation system that can accommodate changing demographics and patterns of development within identified Growth and Activity Areas.

**Response:** The Osborn contributes towards a pedestrian oriented Old Town atmosphere by improving the pedestrian realm with activation of the adjacent street frontages (Scottsdale Road, Osborn Road, and 71<sup>st</sup> Street) and the completion of the pedestrian paseo/public plaza along the southern edge of the property. Improving the pedestrian character of redevelopment sites is a key component to maintaining a thriving Old Town that minimizes focus on the automobile and encourages multimodal transportation. Additionally, the Indian Bend Wash is located less than one mile to the east of the site and offers recreational opportunities for residents and employees. Old Town is designated as a Growth Area and integrating new senior living within close proximity

Resolution No. 12589 Exhibit 1 Page 39 of 114 to healthcare, support services, and multimodal transportation opportunities provides a greater balance of land uses to better serve the changing needs of a maturing population.

### <u>GA 5</u>

# Recognize and build on the character and diversity of Scottsdale's various Growth and Activity Areas.

GA 5.1 Support land use compatibility with nearby neighborhoods through context- appropriate development within Growth and Activity Areas.

GA 5.2Protect key economic and historic assets from incompatible land uses in designated Growth and Activity Areas.

GA 5.3Support compact development patterns which minimize the need for added public facilities in Growth and Activity Areas.

GA 5.4Promote new development, revitalization, and redevelopment within Growth and Activity Areas that maintains fiscal sustainability, promotes long-term economic development goals, and enhances quality of life.

**OLD TOWN GROWTH AREA** is the commercial, cultural, civic, and symbolic center of the community. Old Town includes a collection of interconnected, mixed-use districts. While one of the city's local and regional draws for shopping, dining, and entertainment, Scottsdale's Old Town is a prime tourist destination. The Old Town Growth Area, through the Old Town Scottsdale Character Area Plan, denotes locations for some of the greatest development intensity within the community. Building heights generally range between two and six stories, depending on location and district context, and may exceed six stories in certain areas identified in the Old Town Scottsdale Character Area Plan. At the center of the Old Town Growth Area is the Downtown Core. The Downtown Core, as identified, described, and defined by specific boundary in the Old Town Scottsdale Character Area Plan, is pedestrian-oriented, and includes downtown's historic legacy and heritage, specialty retail, art galleries, restaurants, public art, and the highest concentration of individually designated historic buildings found in the city. In contrast to the majority of the area, the Downtown Core is comprised of the lowest intensity of development in all of Old Town. The small-lot development pattern, active ground level land uses, and pedestrian focus of the Downtown Core are some of the primary elements that give Old Town its most identifiable character.

**Response**: The proposed development is contextually appropriate with respect to land use and physical improvements including massing, architecture, materials, landscape, hardscape, and lighting. The synergy of uses between the proposed residential health care facility and existing adjacent commercial retail, medical, and employment uses will bolster the economic vitality of the area. Redeveloping and revitalizing an underutilized infill site in the heart of Old Town is key to promoting land use and economic sustainability; allowing reinvestment to strengthen the long-term success of Scottsdale.

Resolution No. 12589 Exhibit 1 Page 40 of 114

### **Cost of Development Element**

## <u>COD 1</u>

# As permitted by State Law, require development to pay its fair share of the cost of public service needs it generates.

COD 1.6 Continue to use water, water resources, and sewer development fees to ensure that new growth pays for itself without adversely impacting existing customers.

**<u>Response</u>**: The development will comply with all City requirement with respect to water and sewer development fees to ensure that development pays for growth.

### <u>COD 2</u>

# **Promote development timing guided by the adequacy of existing and/or expandable infrastructure, services, and facilities.**

COD 2.2 Ensure proposed development commits to construction of primary water, wastewater, and circulation systems, as necessary, before approval.

**<u>Response</u>**: Consistent with City requirements, the builder has submitted water and sewer basis of design reports, as well as a traffic report, with the zoning application to ensure adequate infrastructure and transportation systems are in place to serve the proposed use.

### \* <u>INNOVATION & PROSPERITY</u>

### **Economic Vitality Element**

### <u>EV 1</u>

Foster Scottsdale's resiliency to economic change through support of our core industries (e.g., tourism, healthcare, bio/life sciences, advanced business services), assets, regional competitiveness, and economic diversity.

EV 1.2 Support retention and expansion of established businesses and provide resources for businesses to adapt to changing market conditions.

EV 1.3 Diversify Scottsdale's businesses, focusing on industries that add value to the existing economic environment.

**Response:** Providing a variety of housing options that address the needs of multiple demographics contributes to a strong economic base. Old Town Scottsdale and surrounding area have a growing senior population but housing options for this cohort are currently limited. This proposal will meet the growing need for senior living and contribute to the long-term economic prosperity of the surrounding area by providing residents the opportunity to age in place. Further, the development will help diversify the local economy and support a sustainable economic future as the City continues to grow, change, and mature.

Resolution No. 12589 Exhibit 1 Page 41 of 114

# **OLD TOWN SCOTTSDALE CHARACTER AREA PLAN**

The Downtown Multiple Use Type 2 category supports a variety of major employment and service -uses including, but not limited to, multiple story residential, residential health care facilities, office, tourist accommodations, commercial retail, and support services consistent with the intensity of uses which are typically found in Old Town Scottsdale. Additionally, revitalizing and redeveloping older properties is a critical part of the economic vitality of the community as it matures. Thus, the proposed redevelopment of the site is essential for the continuing economic growth and sustainability of the City as a whole and area small businesses.

The D/DMU-2 PBD DO zoning district is consistent with the General Plan and Old Town Plan land use designation for the Property. The Old Town Plan's goals and policies which relate specifically to the proposed Development Plan for the Property are identified as follows:

# > LAND USE

### <u>GOAL LU 1</u>: MAINTAIN OLD TOWN SCOTTSDALE AS THE COMMERCIAL, CULTURAL, CIVIC, AND SYMBOLIC CENTER OF THE COMMUNITY.

### Policy LU 1.1

As a General Plan designated Mixed-Use Neighborhoods, Old Town Scottsdale should offer access to multiple modes of transportation and major regional designations, accommodate higher density housing combined with complementary office and retail uses, in vertical mixed-use structures, with a focus on pedestrian-scale architectural design at the ground level.

### Policy LU 1.2

As a General Plan designated Growth Area, Old Town should accommodate future growth, new development, and redevelopment, with increased focus on enhanced transportation and infrastructure coordination.

**Response:** The proposed residential health care facility will further strengthen Old Town's urban environment and mixed-use character by integrating additional senior housing options into the downtown core with well-established commercial, medical, cultural, and employment land uses. Please refer to the CD1 under the General Plan discussion above regarding the specific design elements that will bring a vibrant, interactive development to the Property.

### <u>GOAL LU 2</u>: ENCOURAGE THE DEVELOPMENT OF OLD TOWN AS A COLLECTION OF MIXED LAND USES AND DISTRICTS.

Policy LU 2.3

Encourage new development, redevelopment and infill that strengthens Old Town Scottsdale's mix of activities through the development of mutually supportive land uses within **Downtown** 

Resolution No. 12589 Exhibit 1 Page 42 of 114 *Multiple Use* areas. The majority of the properties within the Old Town Plan boundary are Downtown Multiple Use.

**<u>Response</u>**: The Downtown Zoning classification allows for higher intensities in a mixed-use setting to encourage a downtown lifestyle and appropriate balance of land uses with an enhanced pedestrian environment. This application will result in the revitalization of an underutilized property. The existing D/DMU-2 PBD DO zoning and proposed revised development plan and modified stipulations will allow for context appropriate property development standards compared to what is currently allowed pursuant to the C-2 zoning designation under which the Property was originally developed. The application would modify the previously approved D/DMU- Type 2 PBD DO zoning development plan approved with case 1-ZN-2014 as stipulated to allow for the proposed use.

### GOAL LU 3:

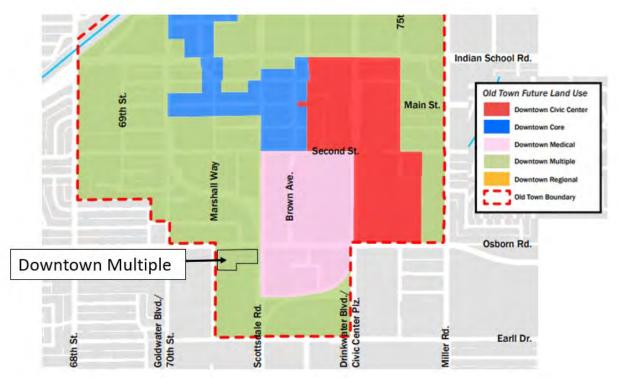
### CONTINUE THE USE OF DEVELOPMENT TYPES TO GUIDE THE PHYSICAL AND BUILT FORM OF OLD TOWN SCOTTSDALE.

### Policy LU 3.2

Support the highest scale Type 2 in the majority of the Multiple Use areas surrounding the Downtown Core.

**<u>Response</u>**: Implementing the purpose of the PBD overlay, the zoning request will allow for redevelopment and revitalization of the Property, integrating desirable senior housing options while bringing a wide range of amenities including, but not limited to, activity along the streetscape, enhanced landscape and hardscape, shade, improved pedestrian connectivity, sensitive edge buffering, vibrant architecture, public art, placemaking and underground parking. Due to unique site constraints and given its infill nature with three street frontages, the builder is requesting a height amendment from 66-ft to 74-ft (8-ft increase) consistent with the Type 2 development standards and bonus provisions. However, no amended development standards are being requested for setbacks and stepbacks to maintain sensitive edge conditions and transitions to the adjacent built environment.

## Old Town Future Land Use Map



Source: Old Town Scottsdale Character Area Plan

### <u>GOAL LU 5:</u> PROMOTE DIVERSITY IN OLD TOWN HOUSING OPTIONS.

### Policy LU 5.1

Develop a variety of housing types such as apartments, condominiums, lofts, town homes, patio homes and live/work units.

### Policy LU 5.2

Recognize the need for housing developments that are large scale projects with numerous units and amenities, as well as small infill projects with a limited number of units.

**<u>Response</u>**: The redevelopment of this site from an underutilized property to a synergistic residential health care community promotes the OTSCAP goals and policies given the surrounding context and well-established mixed-use setting of Old Town. The proposed residences, with a range of floor plans and sizes, along with numerous amenities provide new housing options for the aging residents of Scottsdale, an underserved cohort within our community, specifically in the downtown area.

Resolution No. 12589 Exhibit 1 Page 44 of 114

### <u>GOAL LU 6:</u> ENCOURAGE A MIX OF LAND USES TO SUPPORT A WALKABLE AND SUSTAINABLE DOWNTOWN.

### Policy LU 6.1

Encourage development to provide a mix of uses and active street frontages, particularly in the Downtown Core, along Scottsdale Road, adjacent to primary open space areas and within the more active Old Town districts. For development in peripheral areas such as the Garden District, the Arts District and portions of the Fifth Avenue District west of Goldwater Boulevard, and the Civic Center and Brown and Stetson Districts east of 75<sup>th</sup> Street that may not be able to support a mixed of uses with active frontages, encourage features that create visual interest at the pedestrian level.

### Policy LU 6.2

Support downtown sustainability by encouraging vertical mixed-use development with and uses near one another.

### Policy LU 6.3

Encourage development to make use of existing urban resources such as infrastructure systems, under-utilized sites, buildings, and transportation networks.

### Policy LU 6.4

Support interconnected, pedestrian oriented Old Town districts that are comprised of a balanced mix of activities and land uses within optimal walking distance (approximately one -quarter mile).

**<u>Response</u>**: The Osborn is located on an underutilized parcel with aging restaurant building at the southern end of Old Town across the street from the 45-acre HonorHealth Osborn medical campus, which makes it ideally situated for residential health care development given Old Town's mixed-use context. The location of the proposed building will lend itself to various modes of transportation, such as by foot, bicycle, transit and/or trolley vs. car as the Property is located within close proximity to numerous medical, restaurants, retail, employment, and cultural opportunities. The City's civic complex (offices, library, and museum) is located approximately one-half mile to the northeast, The Waterfront and Scottsdale Fashion Square mall are located approximately one mile to the north and the Indian Bend Wash greenbelt is located less than one mile to the east. The landscape shaded sidewalks proposed for this building will provide a comfortable means to circulate in and around the site promoting a walkable and sustainable downtown. The intersection of Scottsdale Road and Osborn Road will be enhanced providing a greatly improved pedestrian realm to serve residents, visitors, and Old Town patrons.

Resolution No. 12589 Exhibit 1 Page 45 of 114

# CHARACTER & DESIGN

### GOAL CD 1:

# **STRENGTHEN AND ENHANCE OLD TOWN DISTRICT CHARACTER WITH CONTEXTUALLY COMPATIBLE DEVELOPMENT.**

#### Policy CD 1.1

Incorporate the distinctive qualities and character of surrounding and/or evolving, context into building and site design.

#### Policy CD 1.2

Encourage public and private development to establish new urban design and architectural character in areas where downtown development patterns are fragmented or in transition.

#### Policy CD 1.5

Maintain pedestrian oriented small-town character and human scale in the Downtown Core. Incorporate similar elements of pedestrian character and scale at the street level of all downtown districts.

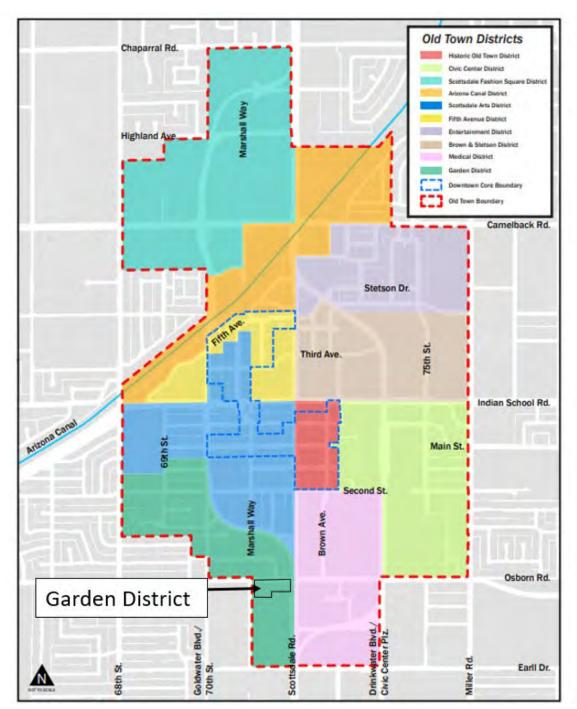
**Response:** The Osborn being located on the southern edge of Old Town within the Garden District and directly adjacent to the Medical District (see Old Town Districts Map below), has a unique opportunity to serve as a connection between a range of established land uses and development types. The streetscape design will embrace the Old Town Scottsdale Urban Design & Architectural Guidelines and provide a welcoming pedestrian environment for Old Town patrons and nearby residents as compared to the more car-centric surface parking that exists today. Redevelopment of which will significantly reduce the urban heat island effect with integration of 20,905 s.f. of open space on the Property and the elimination of the expansive asphalt parking lot. The proposed development will provide a comfortable and safe streetscape designed with humanscale elements, shade and movement through both hardscape and building forms. Trees and shrubs will be used to create a comfortable microclimate as well as providing visual relief that will enhance the pedestrian experience along the street edge and encourage the use of sidewalks to get from one destination to another further enhancing the mixed-use character of Old Town and respecting the existing building context.

#### Old Town Districts

Medical District – Various medical offices and the HonorHealth Osborn Medical Campus comprise the majority of this district.

Garden District – This district includes mid-century apartments and condos as well as new multifamily housing. Restaurants and service oriented businesses serve district residents and visitors.

> Resolution No. 12589 Exhibit 1 Page 46 of 114



# Old Town Districts Map

Source: Old Town Scottsdale Character Area Plan

#### <u>GOAL CD 2:</u> DEVELOPMENT SHOULD SENSITIVELY TRANSITION IN SCALE, HEIGHT, AND INTENSITY AT THE OLD TOWN PLAN BOUNDARY AND BETWEEN ADJOINING URBAN NEIGHBORHOODS OF DIFFERING DEVELOPMENT TYPES.

### CD 2.1

The scale of existing development adjacent to the Old Town boundary should be acknowledged and respected through a sensitive edge transition buffer. This buffer, established on a location specific basis, may include transitional development types, landscape buffers, and/or sensitive architectural design solutions to mitigate the larger building mass and height of downtown development.

### Policy CD 2.2

Sensitive transitions buffers between Downtown District Development Types should be implemented through architectural design that steps down larger building mass and height, to lower development.

**Response:** See response above under Old Town Plan Goal CD 1. In addition, the building massing is stepped horizontally and vertically to help reduce the overall volume and create numerous transitions and additional architectural interest with no requested amended development standards to setbacks and stepbacks. The building design incorporates layers, textures and variety in materials providing four-sided architectural character that responds to the Sonoran Desert climate while also respecting solar orientation and appearance from adjacent properties. Setbacks and stepbacks will adhere to the required zoning development standards, with no amendments.

### <u>GOAL CD 3:</u> OLD TOWN DEVELOPMENT SHOULD RESPECT AND RESPOND TO THE UNIQUE CLIMATE AND CONTEXT OF THE SOUTHWESTERN SONORAN DESERT.

### Policy CD 3.1

Promote downtown urban and architectural design that is influenced by, and responds to, the character and climate of the Sonoran Desert.

### Policy CD 3.2

Enhance outdoor pedestrian comfort through the creation of microclimates that incorporate a variety of shade conditions, landscape, and features that are drought tolerant, as well as offer attractive spaces, and passively cooler temperatures.

### Policy CD 3.3

Pursue building and development strategies that reduce the heat island effect within downtown.

## Policy CD 3.4

Public realm and site design should incorporate techniques for efficient water use. Water, as a landscape element or design feature, should be used judiciously and placed in locations with high pedestrian activity.

Resolution No. 12589 Exhibit 1 Page 48 of 114 **Response:** The landscape character of the proposed development will include a variety of plants that will provide year-round color, shade, and texture for the site in keeping with the Old Town Scottsdale Urban Design & Architectural Guidelines. The proposed plant palette will incorporate hardy plants known to thrive in the heat and sun of the Sonoran Desert climate. Plant selection and landscape design will allow the development to use water efficiently.

### GOAL CD 4:

### CREATE A DYNAMIC AND CONNECTED WALKABLE DOWNTOWN THROUGH URBAN AND ARCHITECTURAL DESIGN.

### Policy CD 4.1

Encourage urban and architectural design that addresses human scale and provides pedestrian comfort.

### Policy CD 4.2

Retain and expand the tradition of covered walkways in Historic Old Town. Encourage the use of covered walkways, cantilevered awnings, and tree canopies in all other districts.

### Policy CD 4.3

Improve the pedestrian experience on arterial roadways with features such as increased and consistent sidewalk width, on-street parking, landscape buffers, landscape medians, and pedestrian refuge islands.

### Policy CD 4.4

Enhance the downtown pedestrian experience through the provision of pedestrian oriented banner, wayfinding, signage, and other related infrastructure.

**Response:** Pedestrian circulation along the streetscape will be enhanced providing seamless interaction with the existing range of Old Town offerings. The building will also implement a widened pedestrian path and public plaza space along the southern property line, adjoining The Carter residential community, providing a connection between Scottsdale Road and 71<sup>st</sup> Street. The building design focuses on enhancements at the human level along with increased open space and new landscape and hardscape elements that provides a comfortable, walkable pedestrian realm. Signage will be woven into the project to improve wayfinding for pedestrians while blending with the architectural character of The Osborn.

Streetscapes have been improved to encourage pedestrian comfort, safety, and accessibility with the proposal. Sidewalks have been updated: 8' wide sidewalks along  $71^{st}$  street and Osborn are separated from back of curb by 4' of landscape area; the 8' sidewalk along Scottsdale Road is separated from back of curb by 6' of landscape area. With respect to the Scottsdale Road Street Guidelines, the Property is located within the Scottsdale Road Segment 2 – Downtown. The proposed landscape palette along Scottsdale Road incorporates Pistacia providing strong continuous thread from The Carter property. The tree palette along Osborn Road includes Heritage Live Oak to match and coordinate with existing Ten Wine Lofts to north. The entire frontage is

Resolution No. 12589 Exhibit 1 Page 49 of 114 treated as a green space with planting areas and pedestrian activation elements including accent paving, seating, shade, and art installation.

### <u>GOAL CD 5</u> ESTABLISH AN INVITING AND INTERCONNECTED DOWNTOWN PUBLIC REALM AND OPEN SPACE NETWORK THAT IS USEFUL, SAFE, INTERESTING, AND COMFORTABLE TO ALL.

#### Policy CD 5.1

Provided high-quality, multi-functional open space areas within Old Town that include central gathering places, a series of smaller, intimate spaces, as well as active and passive recreational use opportunities.

#### Policy CD 5.2.

Private and public development should contribute to the creation of new, and/or the expansion of existing, public realm and open space areas throughout Old Town.

**<u>Response</u>:** Improving the existing sidewalk connections along Scottsdale Road, Osborn Road and 71<sup>st</sup> Street, expanding the east-west public path and plaza space, and integrating shade trees throughout will create a comfortable microclimate for the pedestrian providing a sensory change from the built environment and greatly improving the existing condition which consist of abundant pavement devoid of shade. These practices will enrich the pedestrian experience and encourage the use of sidewalks to get from one destination to the next.

### **<u>GOAL CD 6</u>** CREATE SAFE, COMFORTABLE, AND INTERESTING STREET SPACES.

#### Policy CD 6.1

Create a unified public realm experience through the design of downtown streets, building setback areas, and building frontages.

#### Policy CD 6.2

Connect downtown street spaces with other pedestrian spaces and linkages.

#### Policy CD 6.3

Streetscapes should provide continuity for the pedestrian across different developments along the same street. This continuity can be established through the provision of comprehensive sustainable landscape improvements, shade elements, decorative paving, street furniture, public art, and other integrated infrastructure elements.

#### Policy CD 6.4

Use development standards, related exceptions, and urban design guidelines regarding building location and setback to enhance the context, rhythm, and features of streetspaces.

Policy CD 6.5

Resolution No. 12589 Exhibit 1 Page 50 of 114 Develop walkable blocks by providing new streets, pedestrian paths, courtyards, pocket parks, and plazas that connect with other streets and public or common opens spaces.

### Policy CD 6.6

Create, or maintain, a defined building location to establish the public realm, establish a clear visual identity, and activate storefront areas to increase pedestrian comfort.

**Response:** See response to CD Goals 4 and 5 above. Streetscapes will provide continuity and connectivity from, to and around The Osborn. The design of open space elements will include sustainable, low water use landscape improvements, shade trees, shade elements, hardscape, outdoor furniture and seating spaces, public art, and integrated infrastructure. The primary focus of the site design is walkability and contextually appropriate building placement that caters to the pedestrian and celebrates all that Old Town has to offer. The site is located near the southern edge of Old Town less than one mile directly west of the Indian Bend Wash greenbelt, and as such, is uniquely situated to enhance connectivity between these pedestrian realms.

#### <u>GOAL CD 7</u> INCORPORATE A REGIONAL LANDSCAPE PALETTE THAT COMPLEMENTS THE URBAN AND PEDESTRIAN CHARACTER OF OLD TOWN.

### Policy CD 7.1.

Old Town open space and landscape elements should project a desert oasis character, providing an abundance of shade, color, varied textures and forms.

### Policy CD 7.2

Landscape materials should complement the built environment, land uses, and other downtown activities. Careful selection of downtown plan materials should take into account attributes such as scale, density, placement, arrangement and maintenance requirements.

**Response:** The landscape palette will complement the existing urban context by integrating desert-lush vegetation that provides an abundance of shade, color, texture, and form while providing a setting for the proposed building. Mature desert landscaping and materials will enhance the pedestrian experience and soften the vertical and horizontal surfaces by incorporating natural shading elements. These elements help to delineate walkways providing a unique blend of texture and filtered light to soften the outdoor space. The landscape character will incorporate trees and shrubs that will thrive in their unique urban environment while complementing the architecture and responding to specific microclimatic conditions. The setting unites site furnishings, identifiable hardscape patterns and unique elements that will enliven the pedestrian realm and blend into the context of Old Town.

## <u>GOAL CD 8</u> INTEGRALLY DESIGN LIGHTING INTO THE BUILT ENVIRONMENT.

*Policy CD 8.1 Achieve a balance between ambient light levels and designated lighting needs.* 

> Resolution No. 12589 Exhibit 1 Page 51 of 114

#### Policy CD 8.2

Encourage lighting that is energy efficient and designed to serve both pedestrian and vehicular safety in public and private spaces.

### Policy CD 8.3

Use lighting to provide a safe and inviting nighttime environment for residents, businesses and visitors, and to enhance nighttime special events and activities.

**<u>Response</u>:** Energy efficient lighting will be utilized to provide appropriate levels for wayfinding and building accent while respecting the existing Old Town environment and Scottsdale's lighting standards and lighting levels. Specific exterior lighting standards are still under consideration.

### <u>GOAL CD 9</u> IMPLEMENT HIGH QUALITY URBAN AND ARCHITECTURAL DESIGN IN OLD TOWN.

### Policy CD 9.2

Incorporate the Scottsdale Sensitive Design Principles and the Old Town Urban Design and Architectural Guidelines in all development.

### Policy CD 9.3

Achieve high quality urban and architectural design through the development review process.

#### Policy CD 9.4

Integrate art into downtown urban design and architecture.

**Response:** The building and site design will promote the Scottsdale Sensitive Design Principles and embrace the Old Town Scottsdale Urban Design & Architectural Guidelines as outlined in the sections below. Complementary massing, textures, colors, and materials will create strong aesthetic connections between existing building environment and newly constructed building while still maintaining a unique and identifiable character. Art will be integrated onsite or within the Old Town setting per the Cultural Improvements requirements. Details regarding the specific public art element(s) are still being refined by the builder.

#### GOAL CD 10

**INCORPORATE SUSTAINABLE BUILDING PRACTICES IN OLD TOWN DEVELOPMENT.** 

#### Policy CD 10.2

Incorporate sustainable planning design and building techniques into downtown development and use durable indigenous materials that will endure over time, to minimize environmental and maintenance impacts.

> Resolution No. 12589 Exhibit 1 Page 52 of 114

#### Policy CD 10.3

Encourage green building design strategies such as building orientation, passive solar response, natural day lighting, passive cooling techniques, and the integration of regional plan materials as part of downtown development.

#### Policy 10.4

Promote the use of energy efficient systems, construction methods, and alternative energy sources in downtown development.

#### Policy 10.6

Use existing urban resources, such as infrastructure systems, underutilized sites, buildings, and transportation networks to minimize the use of new resources.

**Response:** The Osborn development plan will meet and/or exceed all International Green Construction Codes as required on the project. Providing an infill redevelopment project within a mixed-use setting speaks directly to sustainability while reinvestment bolsters the economic stability of Old Town. The building and site design encourages walkability, using public transportation, and leaving the private vehicle behind. Additional sustainable strategies and building techniques, which minimize environmental impact and reduce energy consumption, will be utilized where feasible. Building orientation considerations and passive solar response (deep overhangs, shaded and recessed glazing) have been incorporated with site and building design given the Sonoran Desert climate. Also, see 2035 General Plan Sustainability & Environmental section above.

#### Policy 10.8

Maintain sustainable solid waste collection, recycling, and disposal delivery systems downtown. Encourage the use of shared waste containers and compactors among similar downtown businesses (e.g. office and retail) to reduce the number of containers in downtown, and their negative aesthetic, olfactive and circulation impacts.

#### Policy 10.9

Encourage downtown recycling and other waste reduction and diversion programs in civic spaces, at special events, and in commercial and multifamily residential developments.

**Response:** Refuse/ recycling services and loading areas may be screened from public street view as to minimize their impacts. Recycling and waste reduction techniques will be emphasized.

#### GOAL CD 11

**INFRASTRUCTURE DESIGN SHOULD POSITIVELY CONTRIBUTE TO OLD TOWN** IDENITY.

#### Policy CD 11.1

Design infrastructure improvements to unify the overall identity of Old Town, while still contributing to the specific district identity in which they are located.

Resolution No. 12589 Exhibit 1 Page 53 of 114

#### Policy CD 11.2

Develop infrastructure improvements that positively impact the aesthetics and mobility aspects of the pedestrian environment.

#### Policy CD 11. 3

Underground overhead utilities when physically and economically feasible to reduce the negative visual impacts in the downtown.

#### Policy CD 11.4

Minimized the aesthetic and circulation impacts of power and communication system equipment located in rights-of-way.

**Response:** Infrastructure improvements will be unified improving the current condition and pedestrian experience in the area. Above ground mechanical will likely be minimized by utilizing ground vaults, where feasible, and/or screened from view through the use of decorative walls and/or landscaping buffers or other appropriate screening methods.

#### > MOBILITY

#### GOAL M1:

#### DEVELOP COMPLTED STREETS THROUGH PUBLIC AND PRIVATE INFRASTRUCTURE INVESTMENTS AND IMPROVEMENTS.

#### Policy M 1.1

Maintain a well-connected downtown circulation grid comprised of complete streets that are designed and operated to enable safe access for all users, including pedestrians, bicyclists, motorists and transit riders of all ages and abilities. A complete street responds to its community context and may include sidewalks, bicycle lanes and parking, bus lanes, comfortable and accessible public transit stops, frequent and safe crossing opportunities, median islands, accessible pedestrian signals, curb extensions, and narrower travel lanes to enhance connectivity for all. A complete street is also consistent with federal laws and guidelines including those pertaining to accessibility.

#### Policy M 1.2

*Provide pedestrian and bicycle facilities within large projects and development parcels and connect them to adjacent development and the greater downtown circulation system.* 

#### Policy M 1.3

Provide continuity in downtown wayfinding through the addition of landmarks, public art, distinct streetscape improvements, maps, directions, symbols, signage, and information systems for both pedestrians and motorists.

Policy M 1.4

Resolution No. 12589 Exhibit 1 Page 54 of 114 Accommodate the movement of freight goods and services, truck delivery access and operations, and emergency response vehicles on private development sites, and out of the public right-of-way where possible.

#### Policy M 1.5

Encourage use of mobility options downtown, such as: transit, biking, walking, ride share, transportation carts, pedicabs and horse drawn carriages, particularly during special events.

#### Policy M 1.7

Maintain Goldwater Boulevard and Drinkwater Boulevard as the primary routes to accommodate pass-through traffic around downtown.

#### Policy M 1.8

Enhance downtown's pedestrian-oriented environment through reduced vehicular lane widths, design speeds, and intersection lengths, as appropriate.

**Response:** Successful downtown revitalization and redevelopment focuses on a lively pedestrian presence with mixed-use development and quality pedestrian level design and linkages. Streetscape enhancements will be made along Scottsdale, Osborn and 71<sup>st</sup> consistent with City standards creating a presence that prioritizes the pedestrian. Well-placed shade trees will create a more comfortable and inviting pedestrian space along the streetscape vs. the current more autocentric site conditions. Additionally, expansion of the pedestrian path and public plaza is planned along the southern boundary of the site providing an east-west connection between Scottsdale Road and 71<sup>st</sup> Street. This will allow easy use of the established circulation system, in and around the site taking advantage of the multi-modal transportation options available in Old Town.

#### <u>GOAL M 2</u>:

CREATE COMPLETE, COMFORTABLE, AND ATTRACTIVE PEDESTRIAN CIRCULATION SYSTEMS.

#### Policy M 2.1

Design the public realm to include wide sidewalks that accommodate meeting and passing other pedestrians, queuing, pedestrian waiting areas, street furniture, pocket parks, patio areas and other desired levels of activity.

#### Policy M 2.2

Encourage pedestrian oriented design that included pedestrian comfort amenities such as trees, shade from buildings, seating, shelter, wayfinding and lighting, to encourage strolling, lingering and promenading, especially in areas where there is a high concentration of pedestrian activity.

#### Policy M 2.3

Manage existing and design future downtown transportation and related systems with a focus on pedestrian mobility, accessibility, and safety.

Resolution No. 12589 Exhibit 1 Page 55 of 114

#### Policy M 2.4

Develop an attractive, interconnected network of safe and walkable pedestrian linkages to, within, and between downtown districts.

#### Policy M 2.5

Provide enhanced pedestrian access and connections between adjacent developments.

**Response:** Redevelopment of the Property will result in improvements to the pedestrian experience and ground level synergy at the street line creating enhanced connections between the nearby residential neighborhoods/communities and the numerous offerings in Old Town. This will reinforce the interconnected fabric of the entire Old Town area while providing synergy and walkability on a site that currently lacks pedestrian comfort and visual interest.

#### <u>GOAL M 5</u> ENCOURAGE TRANSIT THAT PROVIDES LOCAL AND REGIONAL CONNECTIONS TO, FROM AND WITHIN OLD TOWN SCOTTSDALE.

#### Policy M 5.1

Enhance Old Town Scottsdale's local and regional transit availability and accessibility, by emphasizing high frequency and expanded hours of service within the downtown and connections to adjacent areas.

#### Policy M 5.2

Locate higher density development near major transit routes and venues to facilitate increased use of downtown transit.

#### Policy M 5.3

Link the downtown Old Town Trolley and other transit to existing and future local and regional transit networks to accommodate the needs of residents, employees and visitors.

Response: This Property is located on the southwest corner of Scottsdale and Osborn Roads, with

immediate access to public transportation, and is less than two miles away from the Loop 101, which provides regional access. Public transportation options include both trolley and bus service. Valley Metro bus Route 72 runs along Scottsdale Road immediately adjacent to the site. Trolley route MLHD runs along Miller Road and provides access from the Granite Reef Senior Center north to Mustang Library. Trolley route CM68 runs along Camelback Road and 68th Street through Old Town connecting to



Resolution No. 12589 Exhibit 1 Page 56 of 114

the Paiute Neighborhood Center in route to Scottsdale Community College. Valley Metro transit Route 50 runs along Camelback Road and Route 41 runs along Indian School Road providing eastwest connections through the Valley. Beyond the immediately adjacent context, the Property is located within close range of numerous cultural venues, medical, and service-related business. The Property is well situated to benefit and further enhance Old Town's walkable environment through streetscape sidewalk connectivity and the internal pedestrian pathway and public plaza, which provides a mid-block connection from Scottsdale Road to 71<sup>st</sup> Street.

#### GOAL M 6

### DEVELOP A CONTINUOUS, ACCESSIBLE, AND INTERCONNECTED BICYCLE NETWORK.

#### Policy M 6.1

*Promote convenience connections between the on-street bicycling network and off-street paths and trails.* 

#### Policy M 6.2

Connect the downtown bicycling network to the regional bicycling system via the Arizona Canal, Crosscut Canal, Sun Circle Trail, and Indian Bend Wash multi-use paths.

#### Policy M 6.3

Integrate on-street bicycle lanes and bicycle routes throughout downtown.

**Response:** The Osborn will encourage alternative modes of transportation, such as by foot, bicycle, bus and/or trolley. Bicycle racks/lockers will be provided near building entrances and the existing bicycle route along both Osborn Road will be maintained. Encouraging alternative means of transportation is inherent to Old Town development as the Property is located near numerous medical, dining, retail, and cultural destinations. Additionally, the Indian Bend Wash is located less than one mile east of the site and the Paiute Neighborhood Center is located less than one mile west of the site; both recreational/community assets have direct access from Osborn Road.

#### > ARTS & CULTURE

#### GOAL AC 1

#### INVEST IN CURRENT AND CREATE NEW OPPORTUNITIES TO ADVANCE OLD TOWN SCOTTSDALE AS AN ARTS AND CULTURAL HUB WITH REGIONAL, NATIONAL, AND INTERNATIONAL SIGNIFICANCE.

*Policy AC 1.1 Support a diverse range of arts and culture experiences downtown.* 

Policy AC 1.2

*Revitalize, expand and develop new arts, cultural, and educational facilities that enhance Old Town Scottsdale's artistic landscape.* 

Resolution No. 12589 Exhibit 1 Page 57 of 114

#### Policy AC 1.3

Grow existing and establish new high-quality, signature festivals, events and programming that attract resident and visitor audiences and distinguish Old Town Scottsdale as a premiere arts and culture destination.

#### Policy AC 1.4

Continue to invest in, improve, celebrate, and promote the Scottsdale Arts District, Scottsdale Civic Center, and the Arizona Canal as prominent downtown arts and culture destinations.

**Response:** Scottsdale's identity and brand includes art/culture, recreation, shopping, galleries, and resorts. As required by the PBD, contributions to the Cultural Improvements Program include original works of art valued at one percent of the applicable building valuation at the time of permitting in accordance with Zoning Ordinance Sec. 7.1000, currently estimated at approximately \$560,000+/-.

#### > ECONOMIC VITALITY

#### GOAL EV 1

## SUPPORT OLD TOWN'S PROMINENT ECONOMIC ROLE AS A HUB FOR ARTS, CULTURE, RETAILING, DINING, ENTERTAINMENT, TOURISM, EVENTS, AND EMPLOYMENT.

#### Policy EV 1.1

Encourage land uses, activities, and special events that support downtown as a primary commercial, cultural and tourism destination, to maintain downtown's economic role in the community.

#### Policy EV 1.2

Promote downtown as an environment attractive to both leisure visitors and a skilled workforce.

#### Policy EV 1.3

Attract tourism-supporting land uses, activities and special events to reinforce Old Town as a robust tourism destination.

#### Policy EV 1.4

Proactively address economic and social changes by examining Old Town goals on a regular basis, to ensure responsiveness to shifts in economic, social, environmental, and market conditions.

Resolution No. 12589 Exhibit 1 Page 58 of 114

#### Policy EV 1.5

Appeal to residents, visitors, and workers by creating and delivering programs and services that support a high quality, year-round, successful mix of retail, dining, entertainment, emerging enterprises, and small businesses that contribute to Old Town's unique character.

**Response:** The D/DMU-Type 2 subdistrict supports a variety of land uses including, but not limited to, residential health care, multiple story residential, office, hotel, retail shops, and restaurants. Additionally, revitalizing, and redeveloping properties is a critical part of the economic vitality of the community as it matures. Integrating additional senior residential housing options in Old Town is essential for the continuing economic growth and sustainability of Scottsdale. Further, this residential health care community will provide additional dwellings for the aging demographic near an established medical and support services. The request includes an increase in height of 8-ft through the special public improvement bonus provisions set forth in the Zoning Ordinance (Sec. 7.1200) from 66-ft to 74-ft. However, no other amended development standards are being requested with the application.

#### **GOAL EV 2 PROMOTE PRIVATE INVESTMENT IN, AND ATTRACT NEW DEVELOPMENT TO, OLD TOWN.**

#### Policy EV 2.1

Encourage investment in residential and commercial development that ensures Old Town's economic competitiveness regionally and nationally.

#### Policy EV 2.2

Promote a mix of daytime/nighttime activities year-round through residential and commercial development in Old Town.

#### Policy EV 2.7

Attract and retain a broad array of economic activities that widen the appeal of Old Town and strengthen the city's tax base.

**Response:** The Osborn will bring approximately 247+/- new residential health care units/beds to Old Town, an underserved market for senior housing; no new residential health care units have been built in Old Town in last two decades. The PBD overlay requested with this zoning application will allow for reinvestment in Old Town further stimulating the economic tax base as well as the diversity of land uses and expanded housing opportunities. Below is a more detailed description of how the PBD overlay criteria are being met.

Resolution No. 12589 Exhibit 1 Page 59 of 114

#### PLANNED BLOCK DEVELOPMENT (PBD)

Sec. 6.1301. Purpose. The purpose of the PBD Overlay District is to allow for development flexibility in the Downtown Area to assist the City in achieving the Downtown Plan, developing more Downtown Area public amenities, and adding land uses that would further promote the Downtown Area as a twenty-four (24) hour community.

**Response:** In keeping with the PBD purpose and requirements, a Development Plan has been established to specify parameters for site planning, architecture, and landscaping. The intent of the Development Plan is to define an established style, character, and design quality for the site, while maintaining opportunities for specific needs and a creative identity through future approvals by the Development Review Board (DRB). The Development Plan is intended to invoke a sense of quality and character to ensure compatible development with Scottsdale's Old Town urban character. As part of the Development Plan, the applicant has created a thoughtful set of Property Development Standards consistent with the Downtown Ordinance. The proposed site development standards utilize the property development standards of the D/DMU-Type 2 zoning district except for a request for additional height from 66-ft (base) to 74-ft; an 8-ft increase. The additional height is necessary for the proposed residential health care community, given the unique infill site constraints with three street frontages and no request for amended development standards for setbacks and stepbacks.

#### Summary of Proposed Property Development Standards

Site Area:	3.59 +/- gross acres (156,380 s.f.);			
	2.57+/- net acres (111,993 s.f.)			
Base Building Height:	66 feet			
Proposed Building Height:	74 feet (increase in 8 feet through bonus)			
Non-Residential (includes residential health care facilities: 247+/- units or beds)				
Maximum GFAR:	1.4 or 539,700 s.f. (Site 2 / Case 1-ZN-2014)			
Proposed SF:	270,105 s.f.			
(No amendments)				
Building Setbacks:	Scottsdale Road: 20 feet			
(No amendments)	Osborn Road: 20 feet			
	71 <sup>st</sup> Street: 20 feet			
Building Stepbacks: (No amendments)	Per the Zoning Ordinance			

#### Sec. 6.1304. PBD Overlay District criteria.

- A. Before the first Planning Commission hearing on a PBD Overlay District application, the Development Review Board shall make a recommendation to the Planning Commission regarding the Development Plan based on the following criteria.
  - 1. Criteria for a PBD Overlay District application in a Type 1 Area:

#### **Response:** Not applicable.

2. Criteria for a PBD Overlay District application in a Type 2 or Type 2.5 Area:

### a. Development Plan shall reflect the goals and policies of the Character & Design Chapter of the Downtown Plan; and

**<u>Response</u>**: See Old Town Scottsdale Character Area Plan – Character & Design section above for response to the applicable goals and policies.

#### b. The site development standards and building form shall be in conformance with the Downtown Plan Urban Design & Architectural Guidelines;

**Response:** See Old Town Scottsdale Urban Design & Architectural Guidelines section below.

#### c. The building form shall reflect the planned character of development within which the development will be located;

**Response:** The proposed development provides continuity between newly proposed and existing architecture in the surrounding area. The Downtown Ordinance setback and stepback standards are adhered to with no exceptions including the stricter stepback plane along 71<sup>st</sup> Street which is the Downtown Boundary edge. The only amendment requested is for 8-ft of additional building height from 66-ft to 74-ft including rooftop appurtenances.

The Osborn being located on the southern edge of Old Town adjacent to the 45-acre HonorHealth Osborn medical campus has a unique opportunity to serve as a connection between a range of established land uses and development types. The streetscape design will embrace the Old Town Scottsdale Urban Design & Architectural Guidelines and provide a welcoming pedestrian environment for Old Town patrons and nearby residents as compared to the more car-centric asphalt surface parking that exists today. The proposed development will provide a comfortable and safe streetscape designed with human-scale elements, vibrant architecture, and shade and movement through both hardscape and building forms. Building forms and landscaping will be used to create a comfortable microclimate as well as providing visual relief that will enhance the pedestrian experience along the street edge and encourage the use of sidewalks to get from one destination to another further enhancing the mixed-use character of Old Town and respecting the existing building context.

Resolution No. 12589 Exhibit 1 Page 61 of 114 d. The Development Plan shall incorporate standards for development within three hundred fifty (350) feet of the Downtown Boundary that address appropriate transitions in building heights between the proposed development and the zoning districts abutting or adjacent to the development;

**Response:** As noted, 71<sup>st</sup> Street is the Downtown Boundary and setback and stepback requirement are in 100% conformance with the Downtown Ordinance. This allows for a hierarchy of massing and stepped architecture that results in appropriate transitioning and respects the adjacent properties – specifically the mixed-use residential neighborhood to the east.

#### e. The Development Plan shall incorporate standards for development within one hundred (100) feet of a Type 1 Area, shall address appropriate transitions in building heights, building massing, and landscape materials between the proposed development and the Type 1 Area;

#### **Response:** Not applicable.

#### f. The Development Plan shall incorporate standards for development adjacent to public streets that include sidewalks, pedestrian linkages, building forms and architectural features that address human scale and pedestrian orientation; and

**Response:** Activated frontages are provided along Scottsdale Road, Osborn Road and 71<sup>st</sup> Street in the following ways: 9,900+/- s.f of restaurant/retail on the ground level and direct building access on the Scottsdale and Osborn, efficient vehicle movement (reduction of pavement), integration of new open space and shade trees, and quality landscape/hardscape design to enhance the pedestrian experience. Architecturally, the building will invoke a modern design providing a variety of layered building elements rather than a single, large unarticulated mass. Maintaining and enhancing pedestrian connectivity is key to the overall site design, not only providing access to nearby amenities for the resident, employees, and visitors, but also linking the existing pedestrian network throughout Old Town.

#### g. The pedestrian circulation shall be accessible and easy to navigate, and incorporate open space and pedestrian linkages to the public pedestrian circulation network.

**<u>Response</u>:** In conformance with the Old Town Scottsdale Character Area Plan, the existing network of pedestrian linkages will be celebrated and enhanced with the proposed development. Existing sidewalks along Scottsdale Road, Osborn Road and  $71^{st}$  Street will be tree-shaded and an enhanced pedestrian connection will provide along the southern edge of the site providing an east-west connection between Scottsdale Road and  $71^{st}$  Street

#### 3. Criteria for a PBD Overlay District application in the Type 3 Area:

**Response:** Not applicable.

B. In addition to the criteria used by the City Council to review a zoning district map amendment application, the Planning Commission shall make a recommendation to the City Council, based on the following applicable criteria:

#### 1. Standard criteria:

a. The proposed development supports the land use elements of the General Plan and the Downtown Plan.

**<u>Response</u>**: The proposed development plan supports the land use elements of the General Plan and Downtown Plan/Old Town Scottsdale Character Area Plan as discussed throughout this project narrative.

### 2. Criteria to add land uses to Table 5.3004.D., Land Uses for Each Sub-district of the Downtown District:

- a. Each proposed land use helps maintain a balance of land uses in the Downtown Area in accordance with the Downtown Plan.
- b. Each proposed land use is compatible with the adjacent development, and strengthens the mix of land uses and activities in the Downtown Area.
- c. Each proposed land use substantially implements the pedestrian oriented, twenty-four (24) hour downtown community goals of the Downtown Plan.

**<u>Response</u>:** The applicable use regulations of the Downtown/Planned Block Development district shall apply. No additional changes are requested with this application to the land use table for the Multiple Use sub-district.

#### 3. Criteria to achieve bonus(es):

a. The proposed Development Plan reflects noteworthy investments to provide public benefits, improve the quality of life in the community, and assist in achieving the goals and policies of the General Plan, Downtown Plan and City objectives, primarily in the immediate vicinity of the neighborhood where the development will be located.

**Response:** This application includes a request to increase in height from 66-ft to 74-ft (difference of 8-ft). Bonus calculations are provided above. The body of this document includes justification for these amendments in accordance with both the 2035 General Plan and Old Town Scottsdale Character Area Plan goals and policies. Below is a recap of the key development considerations noted earlier in the narrative, which provide justification for the requested bonus height.

Key development considerations include, but are not limited to the following:

Resolution No. 12589 Exhibit 1 Page 63 of 114

- Implementing architectural elements found throughout Old Town and responding to the Southwestern climate through design, massing, material selection and landscaping
- Offering new senior housing options and continuum of care in the heart of Old Town with direct access to HonorHealth Osborn and numerous medical offices in the area
- Revitalizing Old Town through redevelopment and synergistic land uses
- Providing ground level activity with 9,900+/- s.f. of non-residential uses open to the public along Scottsdale Road and a portion of Osborn Road
- Strengthening the economic success of Old Town through new development while preserving and bolstering area business
- Enhancing pedestrian connectivity through sidewalk connections and public plaza design, further promoting walkability
- Focus on sustainability through design, material selection, and building methods for the well-being of both residents and the community.

#### <u>OLD TOWN SCOTTSDALE – URBAN DESIGN & ARCHITECTURAL</u> <u>GUIDELINES (UDAG) - May 2019</u>

#### ENHANCE THE PEDESTRIAN ENVIRONMENT

1. Create an interconnected, walkable downtown. (Refer to Section 5.3006 of the Scottsdale Zoning Ordinance, the DSPM, & the Americans with Disabilities Act)

Development should enhance the interconnectivity of Old Town.

- 1.1 Provide circulation connections to, from, and within a site to support pedestrian activity and other mobility options, and enhance interconnectivity within Old Town.
- 1.2 Expand the pedestrian network throughout Old Town by incorporating pedestrian links to neighboring developments through the use of covered or shaded walkways, passageways, courtyards, and plazas.
- 1.4 Design street-spaces that support the pedestrian. Incorporate pedestrian amenities such as safe, comfortable surfaces, seating, lighting, shade, landscape and hardscape, crosswalk refuge areas, and curb and sidewalk extensions into Old Town design.
- 1.5 Coordinate the design of pedestrian, auto, parking, and service areas to minimize pedestrian interruption and pedestrian-vehicular conflicts.

**<u>Response</u>**: The Osborn redevelopment plan considers the surrounding context and will become an integral component in revitalizing the area. This residential health care community supports a walkable and sustainable downtown given its established mixed-use setting. This is being accomplished, in part, by reinforcing vital connections for pre-existing pedestrian, vehicular, and existing public transportation networks. Also, see response to Guideline 2. below. Also refer to the pedestrian and vehicle circulation plan submitted with the zoning application.

### 2. Maintain a consistent street edge and continuity of street-spaces. (Refer to Section 5.3006 of the Scottsdale Zoning Ordinance)

- A strong street edge defines and strengthens the pedestrian experience in an urban space.
- 2.1 Align new buildings with existing buildings and minimize the space between buildings to define a continuous building-street edge.
- 2.2 Locate the majority of building frontage to a common setback line and parallel to the street. Variations to the building setback that support the pedestrian experience may be considered.
- 2.3 Create a defined street-space where building frontages do not exist by incorporating design elements such as site walls, landscaping, overhead trellis, or covered walkway.
- 2.4 Convey a unified street appearance through the provision of complementary street furniture, paving, lighting, and landscape plantings.
- 2.5 Locate linear and rhythmic landscape planting at the street edge, and at site features such as intersections, entry drives, sidewalks, and courtyards.

**Response:** The proposed development plan proposes to improve the streetscape and strengthen the pedestrian experience through building design, landscape, hardscape, wayfinding, lighting, and connectivity within the existing context north, south, east, and west of the site.

#### **OPEN SPACES**

#### 3. Incorporate open landscaped spaces in Old Town to encourage human interaction.

Public spaces are an extension of the community and provide a place for human interaction. When cities have thriving civic spaces, residents have a strong sense of connection to one another and the community. The design of public and private open spaces should accommodate different levels of human engagement, from short impactful experiences, to longer interactions. Allow for flexibility within these spaces to be able to provide opportunities for special events, activities, and daily interaction.

- 3.1 Provide open space for public and private outdoor activities, special events, and day-today activities. Incorporate temporary and permanent infrastructure into open space and streetscape designs to support activities and events year-round.
- 3.2 Utilize a cohesive palette of design elements such as fixtures, landscape plantings, hardscape, street furniture, and integrated infrastructure to support design continuity in downtown public spaces.
- 3.3 Design private development to complement and reinforce the design of adjacent public spaces.
- 3.4 Implement design techniques in and around open space areas to reduce the impacts of noise on sensitive uses.

**Response:** In addition to enhanced streetscape elements with shaded detached sidewalks, the building and site design includes an expanded pedestrian path and public plaza space with decorative paving and shade trees to serve as a respite for residents, visitors, and neighbors. The Osborn will result in more open space than what currently exists today and rather than internalizing the open space for residents only, much of it is placed along the perimeter for the enjoyment of Old Town patrons and to provide visual relief from the building. The Property is uniquely positioned in on the southern end of Old Town Scottsdale with walkability to the Indian Bend Wash, the Paiute Neighborhood Center, Civic Center Mall and numerous restaurants, retail, and cultural land uses, which will be enjoyed by the residents.

#### 4. Connect Old Town open spaces to the surrounding context.

Open spaces provide the opportunity for humans to experience the natural environment in an urban, downtown setting. Open space is of vital importance to the desirability of Old Town as a place to visit, work, or live. In addition to being attractive and vibrant places in and of themselves, Old Town open spaces need to be part of a network - or series of networks - that connect neighborhoods within and to Old Town.

4.1 Visually and physically connect open spaces to other spaces such as walkways, gathering and activity areas, and adjacent development sites.

Resolution No. 12589 Exhibit 1 Page 66 of 114

- 4.5 Provide open space at intersections for pedestrian mobility and link these open spaces to other public areas.
- 4.6 When residential units occupy the ground floor, direct access to adjacent open space is encouraged.

**Response:** The Osborn was designed to maintain and enhance an active street frontage reinforcing the Old Town pedestrian environment and encouraging walkability and social interaction. The context includes medical, restaurants/retail, recreational and cultural opportunities all within walking distance of the Property. As stated previously, pedestrian scale landscape and hardscape elements will contribute towards street level interaction and continuity of the existing context providing connectivity to neighboring properties.

#### INTEGRATION INTO THE NATURAL ENVIRONMENT

#### 5. Manage access and exposure to sunlight; provide shade.

Outdoor spaces need a balance of sun and shade, depending on location, the season, and time of day. To create livable and inviting interior and exterior spaces, provide for shade particularly during the summer and allow access to sunlight in the winter.

- 5.1 Design for filtered or reflected daylighting of new buildings.
- 5.2 Manage the seasonal solar exposure of site features through building orientation, vegetation, and architectural design.
- 5.3 Provide shade along pathways, in public and private outdoor spaces, and as part of building design.
- 5.4 Minimize, or shade, materials that absorb and retain heat. Consider utilizing materials that dissipate heat.

**Response:** The building orientation, which is predominately north/south will be energy efficient. Passive solar concepts are integrated by discouraging direct solar heat gain during the hotter months; and encouraging direct solar during the colder months. Recessed and appropriately shaded windows with canopies and deep overhangs will respect such passive solar approaches. Exterior balconies and terraces provide additional shade, reduce heat reflection and glare to the interior spaces and visually softens the building character.

#### 6. Design with context-appropriate vegetation.

*Provide vegetation that will enhance the sense of place and tie the site into the surrounding environment.* 

- 6.1 Emphasize a variety of drought tolerant and Sonoran Desert plants that provide water conservation, shade, seasonal color, and a variety of textures and forms.
- 6.2 Take into account mature vegetation sizes, characteristics, and maintenance requirements with site layout and design.
- 6.3 Design landscape elements and palette to relate closely to the character and function of site architecture and coordinate with neighboring properties and adjacent public areas.

Resolution No. 12589 Exhibit 1 Page 67 of 114

- 6.4 Utilize vegetation that is multipurpose, such as landscaping that reinforces the character of an area by providing shade, wayfinding, heat island relief, prominent site feature emphasis, and/or screens utility equipment and building service areas that are to be hidden from public view.
- 6.5 Incorporate low impact development practices into site design.

**Response:** The proposed landscape character includes a variety of plants that will provide yearround color, shade, and texture for the site. The proposed plant palette incorporates hardy droughttolerant plants known to thrive in the heat and sun of the Sonoran Desert climate. Plant selection and landscape design will allow the site to use water efficiently.

#### INCORPORATION INTO THE BUILT ENVIRONMENT

#### 7. Ensure continuity of site development.

The site plan, building arrangement, and orientation of uses should coordinate with neighboring properties.

- 7.1 Orient buildings and active uses toward streets, pedestrian corridors, and other public areas.
- 7.2 Incorporate courtyards and other outdoor spaces into site design and link them with outdoor spaces on neighboring sites, and to the street.

**Response:** Project open space is oriented towards the streetscape to provide a buffer between the pedestrian realm and proposed residential health care building. Anticipated residential amenities include those that will enhance the senior community with an inviting entry, lobby space and a fitness studio, clubroom, balconies/patios, a landscaped courtyard/herb garden, and swimming pool. The indoor/outdoor transition from the building will also allow residents, visitors and employees to immediately engage with the sidewalk network in Old Town providing for an enhanced pedestrian experience. Further, the ground level will be activated with approximately 9,900+/- s.f. of restaurant/retail space along Scottsdale Road and a portion of Osborn Road that will be open to public.

#### 8. Design new development to be compatible and complementary to existing development.

Development compatibility helps to strengthen the continuity of character throughout Old Town.

- 8.1 Design buildings to reflect and enhance the existing character of an area. Establish new urban design and architectural character where downtown development patterns are fragmented or evolving.
- 8.2 Create a balance between new design elements and existing architectural features and materials.
- 8.3 Design new development to be compatible with historic resources.
- 8.4 Building design that incorporates corporate or user branding is discouraged.

Resolution No. 12589 Exhibit 1 Page 68 of 114 **Response:** The proposed building provides continuity between the newly proposed and existing architecture of the surrounding area, providing contextually appropriate redevelopment and visual fluidity along the street frontages. The building will utilize a combination of of brick, synthetic plaster, composite wall panel, metal wall panel, and metal and glass guardrail systems, among other durable natural materials. In addition to the stepped building form, building massing will be mitigated with varied fenestration patterns and a combination of recessed and cantilevered elements. The color palette invokes a Sonoran Desert inspired range of earth-tone and gray finishes with the use of lighter tones as accents bringing additional visual interest to the design.

#### 9. Minimize the visual and physical impacts of utility equipment and building service areas.

Old Town supports the function of business, resident, and visitor activities. Site and building design should minimize the visual and physical impacts of building systems, equipment, and service areas.

- 9.1 Locate building service areas so as to minimize visibility from public view and reduce potential conflicts with on-site circulation.
- 9.2 Conceal utility equipment, such as mechanical, electrical, solar, and communications equipment, from public view, other on-site users, and neighboring properties.
- 9.3 Locate utility equipment and building service and delivery areas on the development site along the alley or within the site's interior.
- 9.4 Site planning that incorporates rideshare queuing and drop off is encouraged.
- 9.5 Consider building improvements such as lighting and signage on façades that face onto alleyways.

**<u>Response</u>**: All utilities, trash, recycle and delivery services are contained within the site. HVAC will be roof mounted and screened from view. This minimizes the public's interaction with those services which helps to enhance the pedestrian experience. The ground plane has been designed to create a respite for residents, visitors and Old Town patrons.

### 10. Contribute to the ambiance, character, and safety of Old Town through architectural and site lighting. (Refer to Section 7.600 of the Scottsdale Zoning Ordinance).

The design of a nighttime environment that instills feelings of both safety and enjoyment is important to the economic and cultural vitality of Old Town. Lighting is a key factor in creating this urban nightscape.

- 10.1 Reinforce architectural design of a building, and the surrounding context, through complementary exterior decorative light fixtures.
- 10.2 Emphasize architectural features when illuminating building façades via concealed lighting. 10.3 Design lighting systems to minimize glare, excessive brightness, and visual hot spots; and, incorporate transitional light levels between lower and higher illuminance.
- 10.4 Encourage exterior and interior building lights that illuminate windows and doors and contribute to increasing the light levels in pedestrian areas.

Resolution No. 12589 Exhibit 1 Page 69 of 114

- 10.5 Provide pedestrian scale lighting to supplement street lighting and combine street and pedestrian lighting on one support pole.
- 10.6 Provide evenly-distributed lighting beneath covered walkways. Fixtures that produce light at a warm color temperature are preferred (2700- 3000 Kelvin).
- 10.7 Emphasize artwork in the public realm through complementary exterior lighting. (Note: All artwork displayed in the public realm, whether luminal in nature or otherwise, is subject to review by the Scottsdale Public Art Advisory Board and/or the Development Review Board).

**Response:** Lighting has been designed in a manner that is respectful of the surrounding Old Town context while maintaining safety for residents, guests, and patrons. Lighting designs are commensurate with the quality architectural style proposed for the residential health care facility, low-level with no glare or excessive intrusion for adjacent properties. Lighting is placed in a thoughtful way to provide safe pedestrian wayfinding at night and highlight paths leading along street frontages in keeping with the setting. If incorporated onsite, artwork will be tastefully lit to enhance the unique features.

### 11. Utilize signage that supports Old Town character and function. (Refer to Article VIII of the Scottsdale Zoning Ordinance).

Signage should provide clear, concise, and useful information, without becoming a focal point of the aesthetic environment.

- 11.1 Incorporate signage that complements development design and the surrounding area.
- 11.2 Coordinate sign locations with building and landscape design to ensure visibility.
- 11.3 Provide permanent business signage at the primary street frontage.
- 11.4 Provide shingle signs under covered walkways in the Downtown Core. Locate shingle signs perpendicular to the face of the building, and at a height of no less than seven foot and six inches above the sidewalk.
- 11.5 Illuminate wall signs with indirect lighting from a shielded light source.
- 11.6 Illuminated cabinet signs are strongly discouraged in Old Town.

**<u>Response</u>**: Project identification will be contextually appropriate and processed under a separate permit application and approval process. Signage will be placed to ensure visibility respecting the landscaping and ground level experience while complementing the character of the development plan.

#### BUILDING MASS, FORM, & SCALE

12. Design buildings to complement the existing development context. (Refer to Section 5.3006 of the Scottsdale Zoning Ordinance)

New buildings should coordinate building form and height with the surrounding context.

12.1 Provide compatible transition in building scale, height, and mass.

Resolution No. 12589 Exhibit 1 Page 70 of 114

- 12.2 Although new buildings may be different sizes, design the first few stories to visually relate to adjacent buildings and the surrounding context, by integrating architectural elements and design details of similar scale and proportion.
- 12.3 Locate more intense building mass, height, and activity of a development away from existing development at the Old Town boundary.
- 12.4 Utilize building form as the primary method to make compatible transitions between different Development Types, internal to the Old Town boundary. (Refer to Historic Old Town Design District section for specific guidelines relating to transitional design of new development adjacent to this Old Town district)

**Response:** The Osborn is located within a Type 2 development area and is adjacent the Old Town Boundary (71<sup>st</sup> Street) to the east and a Type 3 development area on the west (Scottsdale Road). The Old Town Boundary is required to create a transition through building form and heights as it interfaces with the edge condition beyond downtown. In response to this, a series of building stepbacks (with no amended standards) are provided to mitigate the overall mass, which by design creates a tiered effect to provide visual relief and reduce scale. Additionally, there are recessed balconies that modulate the building form and reduce the scale of the exterior walls. To the south, a pedestrian pathway and public plaza will be widened from the existing condition to provide a view corridor and connectivity between Scottsdale Road and 71<sup>st</sup> Street.

### 13. Reduce apparent building size and mass. (Refer to Section 5.3006 of the Scottsdale Zoning Ordinance)

Reduce the visual mass and height of buildings.

- 13.1 Reducing apparent size and mass of buildings through architectural design that subdivides the building into horizontal components consisting of a base, middle, and top is preferred.
- 13.2 Incorporate setbacks and stepbacks into building design to reduce their visual impact.
- 13.3 Subdivide large building mass through the addition of architectural features and material articulation.
- 13.4 Avoid long or continuous blank wall planes and monotonous wall treatments. Incorporate projections, recesses, or other architectural variation into wall planes to provide strong shadows and visual interest and help the eye divide the building into smaller parts.
- 13.5 Provide physical and visual access points every 100- to 300-feet, subdividing building mass at regular vertical intervals.

**Response:** The building massing elements provide varied architectural components that modulate and articulate the façade both vertically and horizontally, providing a base, middle and top. The ground floor is articulated with the movement, texture, relief and layering of elements creating depth and shade enhancing the pedestrian experience. These features also help to reduce the overall scale of the building and provide visual interest.

Figure 16 - Subdivide Long Walls & Horizontal Building Mass Subdivide long walls and horizontal building mass by incorporating building breaks, off-sets, recesses, and/or horizontal wall plane projections so that an elongated development pattern is physically and visually segmented.



#### **Conceptual Building Design**



Resolution No. 12589 Exhibit 1 Page 72 of 114

#### HIGH-RISE BUILDING DESIGN

### 14. Design high-rise buildings to reflect design excellence and fit within the surrounding context.

New high-rise buildings should reflect design excellence and innovation, acknowledge their important civic role in defining the image of Old Town Scottsdale, and respond to their impacts upon the urban landscape.

14.1 Design the base/podium so that it visually supports the middle/tower and top/ penthouse sections. Incorporate heavier, more textured materials, low walls, planters, wainscot, and other base treatments into the base/podium to visually anchor the structure firmly to the ground plane.

**<u>Response</u>**: The design elements summarized above will ensure a visual differentiation between the base, middle and top of the building as it steps and tapers to the roofline. This is enhanced with material selections and finishes as well as fenestration and solar shading.

#### PARKING

#### 15. Design parking facilities that fit within the surrounding context.

Parking facilities, as infrastructure assets, support the civic, business, and residential functions within Old Town. The design of these facilities should also contribute to the architectural and urban design of the neighborhood in which they are located.

15.1 The preferred location for structured parking is below-grade. Design underground structures to provide natural air and light.

**<u>Response</u>:** Parking for the residential health care community will be provided in parking structure (two levels) accessed via  $71^{st}$  Street. In addition to the required parking for the residences and employees, 59+/- additional parking spaces will be provided onsite for visitors. Further, the required parking for the proposed 9,900+/- s.f. of retail/restaurant space is included in the overall parking requirements with no requested parking reduction for mixed-use.

#### ARCHITECTURAL ELEMENTS & DETAIL

#### 16. Design building façades and architectural features to fit with the surrounding context.

Consider the prevailing architectural rhythm of the surrounding context. Add variety to the present rhythm in order to maintain or enhance visual interest, yet provide enough visual continuity through the alignment of architectural features to strengthen the design of the overall area.

16.1 Design similar floor-to-floor building heights to define the visual continuity of an area.

Resolution No. 12589 Exhibit 1 Page 73 of 114

- 16.2 Align architectural features such as window bands, cornice lines, belt courses, moldings, and other features, as appropriate.
- 16.3 Repeat architectural elements such as covered walkways, recessed bases or similar roof forms to link existing and new development.
- 16.5 Outside of the Downtown Core, provide a continuous shaded walkway along pedestrian corridors.
- 16.6 Utilize variety in building design that integrates surface detail, articulated architectural features, and other elements that enrich character, visual interest, shadow, contrast, and color.

**Response:** The Osborn's materials, massing, and architecture are inspired by the existing Old Town vernacular while also provide a vibrant modern aesthetic. Vertical and horizontal linear elements bring visual interest creating relief, depth, and shade, which reduces the overall scale and mass of the building. Recessed windows and exaggerated overhangs will provide solar relief to the glazing and outdoor spaces. The building facades provide balance and movement, helping to accentuate appearance and offering Old Town a vibrant, visually interesting building character.

#### 17. Design buildings that are inviting.

Building design should be to human scale and add interest to the pedestrian experience.

- 17.1 Activate the ground floor of buildings to provide interest and a safer pedestrian *environment*.
- 17.2 Provide a clearly defined public entrance to the building façade that reflects the existing scale of surrounding building entrances.
- 17.3 Orient the main entrance of a building toward the street.
- 17.4 Provide frequent building entrances to minimize blank walls and other dead spaces. For Type 1 Development, incorporate at least one (1) entrance for every thirty to fifty (30-50) feet of building frontage. For Type 2, 2.5, and 3 Developments, incorporate at least one (1) entrance for every thirty to fifty (30-50) feet of building frontage, but not to exceed 100 feet.

**Response:** The building offers a more transparent interface along Scottsdale Road and Osborn Road with direct access to the restaurant/retail space on the ground level. The ground level of the proposed development plan is activated with tree-shaded sidewalks, abundant outdoor seating, increased open space, improved hardscape, and low-level lighting for safety.

#### MATERIALS

#### 18. Use context-appropriate materials, colors, and textures in Old Town development.

Materials should be of high-quality, durable, easily maintained, and able to withstand the climatic conditions of the desert southwest. Materials should help tie buildings into the composition of the neighborhood. Use of local materials helps to further define sense of place.

18.1 Use materials with colors and coarse textures that are associated with the desert southwest.

Resolution No. 12589 Exhibit 1 Page 74 of 114

- 18.2 Use materials that complement the existing area in texture, finish, scale, color, and other design aspects.
- 18.3 Use colors and materials that emphasize shadow patterns.
- 18.4 Reflective materials that create glare and façades that are more than 80% glass are discouraged.
- 18.5 Emphasize muted desert colors (Main Color) having a value of less than seven (7) and a chroma between three (3) and fourteen (14), as indicated in the Munsell Book of Color. The Light Reflectance Value is to be 70% or less. Intense, saturated colors are only encouraged as accents.
- 18.6 Exterior finish materials such as concrete, brick, and tile to be left in their natural color or colored integrally, as opposed to being painted, stained or coated.
- 18.7 Natural materials are preferred over simulated materials, particularly at the ground level of buildings and other locations where direct contact by pedestrians occur.
- 18.8 Changes in paint color, building material, and/or texture that occur with a change in horizontal wall plane, or with strongly pronounced scoring, expansion joints, reveals or other similar wall details are encouraged. Abrupt changes in materials, colors, and textures are discouraged.
- 18.9 Vertically-stacked materials ordered by perceived material weight, with the "heaviest" materials at the bottom, and the "lightest" materials towards the top, are encouraged. This ordering method contributes to the appearance of the building being anchored to the ground plane, and upper levels being supported by the building base.

**<u>Response</u>**: As noted above, the building materials takes cues from the Old Town context. Vertical and horizontal linear elements also bring visual interest creating relief, depth and shade, that helps to reduce the overall scale and mass of the building.

Resolution No. 12589 Exhibit 1 Page 75 of 114

#### SCOTTSDALE SENSITIVE DESIGN PRINCIPLES

The Character and Design Element of the General Plan states that "Development should respect and enhance the unique climate, topography, vegetation and historical context of Scottsdale's Sonoran Desert environment, all of which are considered amenities that help sustain our community and its quality of life." The City has established a set of design principles, known as the <u>Scottsdale's Sensitive Design Principles</u>, to reinforce the quality of design in our community. The following Sensitive Design Principles are fundamental to the design and development of the Property. In addition to the response below, please refer to Goal CD 1 above for a specific description of the design elements.

## 1. The design character of any area should be enhanced and strengthened by new development.

**Response:** The vibrant, contemporary building character and stepped heights are complementary to the surrounding development pattern. The proposed building will utilize a variety of desert appropriate textures and building finishes, incorporate architectural elements that provide solar relief, shading and deep overhangs, and celebrate the Sonoran Desert climate by creating outdoor spaces and common amenities for its residents and visitors while also tying to the existing pedestrian network throughout Old Town.

## 2. Development, through appropriate siting and orientation of buildings, should recognize and preserve established major vistas, as well as protect natural features.

**Response:** Although the setting of this Old Town site is urban in character and does not have natural features such as washes and natural area open space, the development team has taken special consideration in providing appropriate interaction with the streetscape through building design and attention to the ground-level experience including additional open space, shade canopies, and shade trees.

#### 3. Development should be sensitive to existing topography and landscaping.

**<u>Response</u>**: The Property is an Old Town redevelopment site located on a relatively flat improved parcel of land that is predominately an asphalt parking lot. Landscaping will consist of low-water use desert appropriate landscaping materials in conformance with established guidelines.

### 4. Development should protect the character of the Sonoran Desert by preserving and restoring natural habitats and ecological processes.

**Response:** The proposed redevelopment will include desert appropriate landscaping (as well as integration of native plants). Additional landscaping and increased open space areas will contribute to the Old Town habitat and improved air quality. Also, desert appropriate plants will be able to withstand the variations of the local climate and as they mature, they will become self-sustaining relative to water demand.

Resolution No. 12589 Exhibit 1 Page 76 of 114 5. The design of the public realm, including streetscapes, parks, plazas and civic amenities, is an opportunity to provide identity to the community and to convey its design expectations.

**<u>Response</u>**: Pedestrian circulation along the streetscape is an important feature of this Old Town project, as numerous medical, retail, residential, recreational, and cultural uses are within walking distance.

## 6. Developments should integrate alternative modes of transportation, including bicycles and bus access, within the pedestrian network that encourage social contact and interaction within the community.

**Response:** The Osborn is well situated for residential health care development because it is located within walking distance to a range of supporting land uses including state of art medical care at HonorHealth and supporting medical offices throughout Old Town and Southern Scottsdale. The development has been designed with an emphasis on the ground level pedestrian experience enhancing the land use goals for this area. Developing residential in Old Town with established transportation options (trolley/bus, foot, bicycle) reduces the number and distance of automobile trips and improves air quality, thereby enhancing the quality of life for the entire community.

## 7. Development should show consideration for the pedestrian by providing landscaping and shading elements as well as inviting access connections to adjacent developments.

**<u>Response</u>**: The proposed building will incorporate design elements that respect human-scale, providing shade and shelter through building form, site, and landscape design.

#### 8. Buildings should be designed with a logical hierarchy of masses.

**Response:** Variation in massing (stepped façade), proportion, material contrast, and architectural detailing will be provided establishing a natural hierarchy. The proposed development also provides continuity between the newly proposed and existing architecture in the surrounding area, providing contextually appropriate redevelopment and visual fluidity along the street frontages. Additionally, no amendments are request for building setbacks and stepbacks.

#### 9. The design of the built environment should respond to the desert environment.

**<u>Response</u>:** The proposed building will utilize a variety of Sonoran Desert inspired textures and building finishes, incorporate architectural elements that provide solar relief and deep overhangs, and celebrate the Southwestern climate by creating outdoor spaces, respites, and shade.

## 10. Developments should strive to incorporate sustainable and healthy building practices and products.

**Response:** Sustainable strategies and building techniques, which minimize environmental impact and reduce energy consumption, will be emphasized. The specific sustainable elements are being

evaluated with the design and development of residential building in accordance with IGCC and may include, but are not limited to, well insulated building envelope, recycled materials, energy efficient windows, energy efficient light fixtures, low use water fixtures, and appliances. See 2035 General Plan Sustainability & Environment section above.

### 11. Landscape design should respond to the desert environment by utilizing a variety of mature landscape materials indigenous to the arid region.

**<u>Response</u>:** Context appropriate, mature arid-region plant materials will be utilized with the redevelopment and revitalization of the Property. The desert-lush character will be upheld through the careful selection of plant materials in terms of scale, density, and arrangement.

### 12. Site design should incorporate techniques for efficient water use by providing desert adapted landscaping and preserving native plants.

**Response:** The site design will maintain a low-water use plant palette. Context appropriate desert plant materials will be utilized consistent with the established vegetative pattern found throughout Old Town.

### 13. The extent and quality of lighting should be integrally designed as part of the built environment.

**<u>Response</u>:** Lighting will be designed in a manner that is respectful of the surrounding context while maintaining safety and wayfinding for Old Town visitors and residents.

## 14. Signage should consider the distinctive qualities and character of the surrounding context in terms of size, color, location and illumination.

**<u>Response</u>**: Project identification will be contextually appropriate and processed under a separate approval and permit process.

#### **CONDITIONAL USE PERMIT CRITERIA**

#### Sec. 1.401. - Issuance.

Conditional use permits, which may be revocable, conditional or valid for a specified time period, may be granted only when expressly permitted by this ordinance and, except in the case of conditional use permits for adult uses under Section 1.403(A), only after the Planning Commission has made a recommendation and the City Council has found as follows:

- A. That the granting of such conditional use permit will not be materially detrimental to the public health, safety or welfare. In reaching this conclusion, the Planning Commission and the City Council's consideration shall include, but not be limited to, the following factors:
  - 1. Damage or nuisance arising from noise, smoke, odor, dust, vibration or illumination.

**<u>Response</u>**: Residential health care is a quiet use. No nuisance arising from noise, smoke, odor, dust, vibration, or illumination will occur with the proposed use.

2. Impact on surrounding areas resulting from an unusual volume or character of traffic.

**Response:** Traffic associated with this use will not result in unusual volume or character of traffic.

### B. The characteristics of the proposed conditional use are reasonably compatible with the types of uses permitted in the surrounding areas.

**<u>Response</u>**: The characteristics of the residential health care facility are reasonably compatible the types of uses permitted in the Old Town surrounding area.

C. The additional conditions specified in Section 1.403, as applicable, have been satisfied.

**Response:** See below for additional conditions.

The burden of proof for satisfying the aforementioned requirements shall rest with the property owner.

#### Sec. 1.403 – Additional conditions for specific conditional uses.

#### P. Residential health care facility.

- 2. Specialized residential health care facilities, with the Downtown District zoning.
  - a. The number of beds shall not exceed one hundred (100) per acre of gross lot area.

- 4. Minimal residential health care facilities, with Downtown District zoning.
  - a. Minimum gross lot area: one (1) acre.
  - b. The number of units shall not exceed fifty (50) dwelling units per acre of gross lot area.

**<u>Response:</u>** The Osborn is well below these maximum thresholds as summarized below:

Residential Health Care: 247 units or beds\* on 3.59+/- gross acres

- 115 specialized (assisted living & memory care)
- 32 beds per gross acre
- 132 minimal (independent)
- 37 dwelling units per gross acre

\* Mix of minimal and/or specialized breakdown is conceptual only, but the percentage of specialized beds shall not be less than 35% of the total.

#### Property development standards.

A. Maximums for building height, GFAR and density, are shown on Table A.1.

Table A.1 Building Height, Gross Floor Area Ratio (GFAR), Density Maximums					
Downtown Multiple Use – Type 2	- <del>66</del> 74 feet	<del>1.3-2.0</del> 1.4	50 dwelling units		
Note:         1.         Includes rooftop appurt           2.         See Table 5.3008.B.           2.         539,700 s.f. per 1-ZN-201           3.         68 units per 1-ZN-2014					

#### B. Setbacks from public streets, except alleys.

1. The minimum setback from public streets (except alleys) is shown in Table B.1. The setback is measured from the back of curb.


Table B.1.				
Minimum Setback for Buildings Adjacent to Public Streets, except alleys				
Street	Minimum			
Sileet	Building Setback			
Scottsdale Road in Downtown Multiple Use sub-district*	20 feet			
All other public streets and public street segments in the Type 2 Area*	20 feet			
*This standard shall only apply to new development and shall not				
apply to the existing Olive Garden site or parking lot setback. This				
standard excludes bus stops and bus stop pull-out lanes.				

2. The adjustment of front yard requirements in Article VII. does not apply.

- C. Building location.
  - 1. In a Type 2 Area, a building with a building façade length of 200 feet or more shall be located to achieve a prevailing setback shown in Table C.2. The building façades on a corner lot are calculated separately, and not added together.

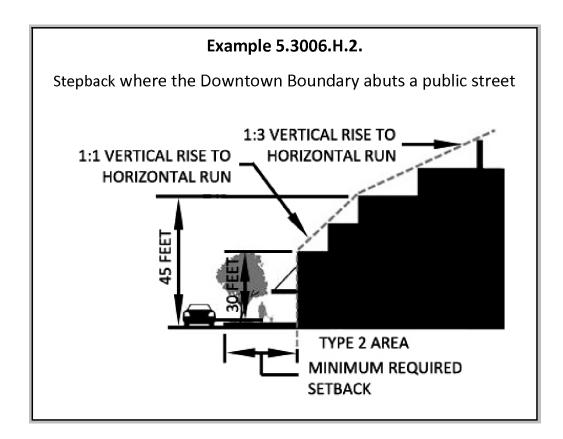
Table C.2.			
Prevailing Setbacks for Buildings Adjacent to a Public Street (except alleys)			
Street	Prevailing Setback		
All public street and public street segments*	Between		
	25 and 45 Feet		
*This standard shall only apply to new development and shall not apply			
to the existing Olive Garden site.			

2. The prevailing setback is equal to the area between the back of curb and the building facade, divided by the length of the building, as shown in Example C.3.



Resolution No. 12589 Exhibit 1 Page 82 of 114

- D. Private outdoor living space.
  - 1. All dwelling units shall include private outdoor living space located beside the dwelling unit.
  - 2. Each private outdoor living space shall be at least six (6) feet deep and sixty (60) square feet in area.
- E. Stepbacks.
  - Downtown Multiple Use Type 2 Areas: The stepback plane shall incline at a ratio of 1:1, beginning 30 feet above (i) the minimum setback from the public street (except alleys), and (ii) all other property lines, to 45 feet; and beginning at 45 feet, incline at a ratio of 2:1.
  - Downtown Boundary—additional requirements for property in a Type 2 Area: Where the Downtown Boundary abuts a public street (except alleys), the stepback plane shall incline at a ratio of 1:1, beginning thirty (30) feet above the minimum setback from the public street (except alleys) to forty-five (45) feet; and beginning at forty-five (45) feet, incline at a ratio of 1:3.



F. Exceptions to setback, prevailing setback and stepback standards.

Resolution No. 12589 Exhibit 1 Page 83 of 114

- 1. Except as provided in Subsection F.5. below, certain exceptions to setback and stepback standards are allowed if the Development Review Board finds the exceptions conform to:
  - a. The Downtown Plan and Downtown Plan Urban Design & Architectural Guidelines; and
  - b. The sight distance requirements of the Design Standards and Policy Manual.
- 2. Subject to design approval by the Development Review Board, the following exceptions to setback and stepback standards are allowed:
  - a. A maximum of five (5) feet for cornices, eaves, parapets and fireplaces.
  - b. A maximum of seven (7) feet for canopies and other covers over sidewalks, balconies and terraces.
  - c. Balcony walls and railings with a maximum inside height of forty-five (45) inches.
  - d. Uncovered balconies, uncovered terraces and patios at and below grade.
  - e. Covered sidewalks and uncovered terraces directly above a sidewalk.
  - f. A maximum of three (3) feet for covered balconies.
- 3. Subject to design approval by the Development Review Board, in a Type 2 Area, a maximum 15 feet exception to stepback and setback standards above the first floor (not specified in F.2. above), is allowed for projections that:
  - a. Are less than 50 percent of the length of the segment of the building facade where the projections occur; and
  - b. Are less than 33 percent of the surface area of the segment of the building façade where the projections occur.
- 4. Subject to design approval by the Development Review Board, an exception to the stepback standard is allowed for stairwells and elevator shafts.
- 5. Exceptions to setback or stepback standards are not allowed:
  - a. To cross a property line; however, exceptions that encroach into the public street may be allowed, subject to the Scottsdale Revised Code.
  - b. To increase the maximum building height.
- G. Shaded sidewalks.
  - The property owner shall provide shaded sidewalks that conform to the Downtown Plan Urban Design & Architectural Guidelines, subject to Development Review Board approval.

Resolution No. 12589 Exhibit 1 Page 84 of 114

#### H. Signs.

1. The provisions of Article VIII. shall apply.

#### I. Off-street parking.

1. The provisions of Article IX. shall apply.

2. Vehicle parking is prohibited in the required setback specified in Table 5.3006.C.

- 3. The underground portion of a parking structure may be built to the property line.
- 4. A development with dwelling units that is required to provide:
  - a. Fifty (50) to two hundred (200) parking spaces for the dwelling units, shall provide at least ninety (90) percent of those parking spaces in a parking structure, podium parking, or tuck-under parking.
  - b. Two hundred one (201) or more parking spaces for the dwelling units, shall provide at least ninety (90) percent of those parking spaces in a parking structure, excluding podium parking and tuck-under parking.
- 5. The Development Review Board may approve an above-ground parking structure, podium parking and tuck-under parking adjacent to a public street if it finds that such parking conforms to the Downtown Plan and Downtown Plan Urban Design & Architectural Guidelines.

#### J. Landscaping.

1. The provisions of Article X. shall apply.

# **EMPIRE GROUP**

## The Osborn



Resolution No. 12589 Exhibit 1 Page 86 of 114

#### **EMPIRE GROUP**

Contact: Geoffrey Jacobs 6617 N Scottsdale Road, Suite 101 Scottsdale, AZ 85250 Main 480.546.7900 Email gjacobs@builtybyempire.com

#### **BERRY RIDDLE**

Contact: John Berry 6750 E Camelback Rd, Suite 100 Scottsdale, AZ 85251 Main 480.385.2753 Email jb@berryriddell.com

### Gensler

Architect of Record Contact: Jay Silverberg, AIA 2575 E Camelback Rd Suite 175 Phoenix AZ 85016 Telephone 602.284.2962 Email jay\_silverberg@gensler.com

#### SYDNOR

Architect Contact: Douglas Sydnor, FAIA 4806 N.78th Place Scottsdale, AZ 85251 Telephone 480.206.4593 Email doug\_sydnor@outlook.com

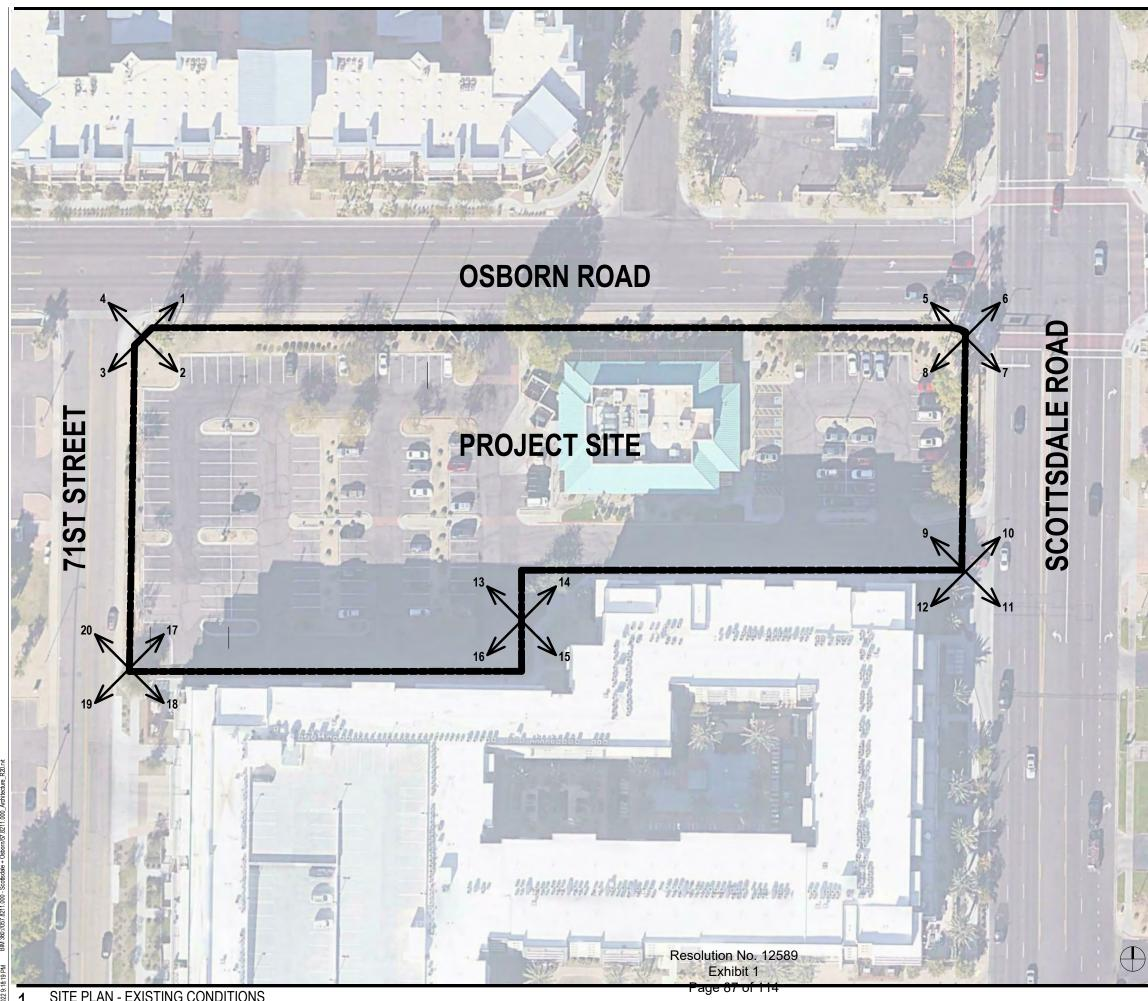
#### SEG

Civil Engineer Contact: Ali Fakih, PhD, PE 8280 E. Gelding Dr., Suite 101 Scottsdale, AZ 85260 Phone 480.237.2507 Email ali@azseg.com

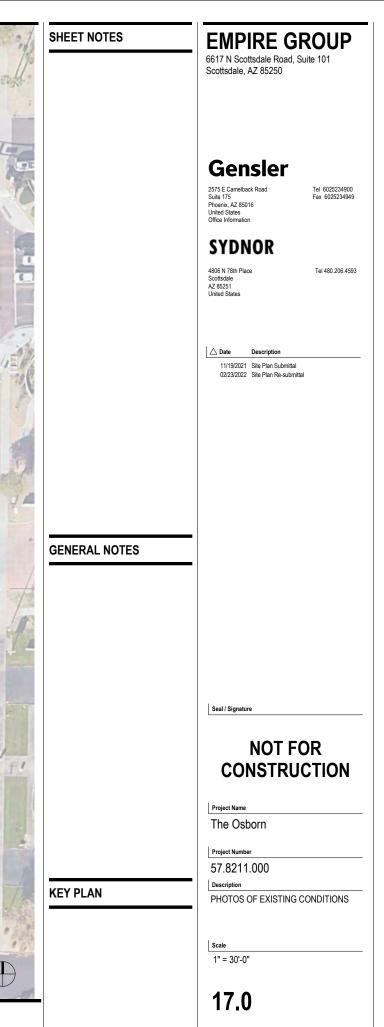
#### **COLWELL SHELOR**

Landscape Architect Contact: Allison Colwell, ASLA, LEED AP 4450 North 12th St, Suite 104 Phoenix, AZ 85014 Telephone 602.633.2195 Email acolwell@colwellshelor.com





SITE PLAN - EXISTING CONDITIONS SCALE: 1" = 30'-0"



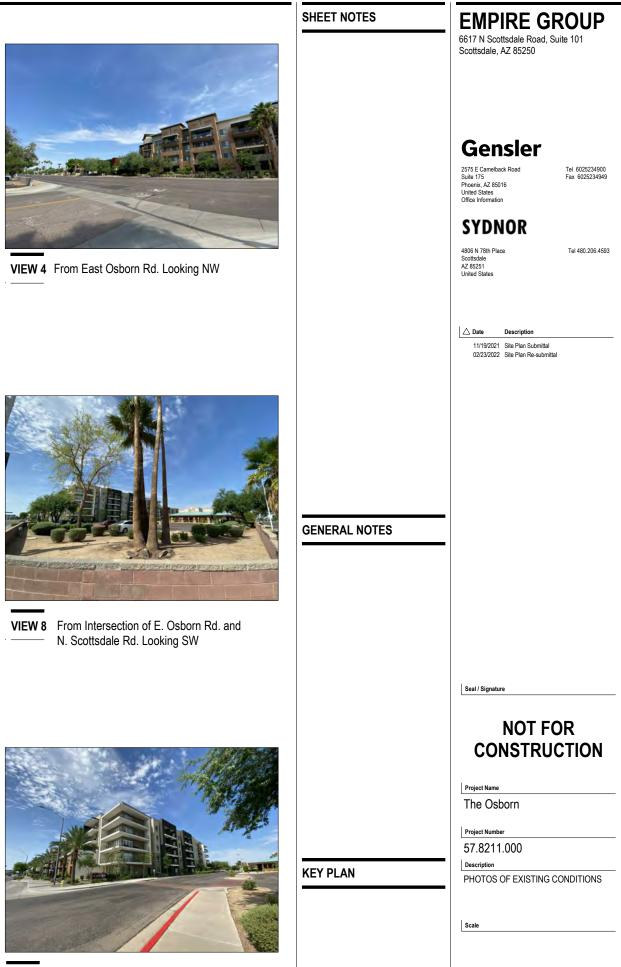
© 2021 Gensle







VIEW 3 From East Osborn Rd. Looking SW



VIEW 1 From East Osborn Rd. Looking NE

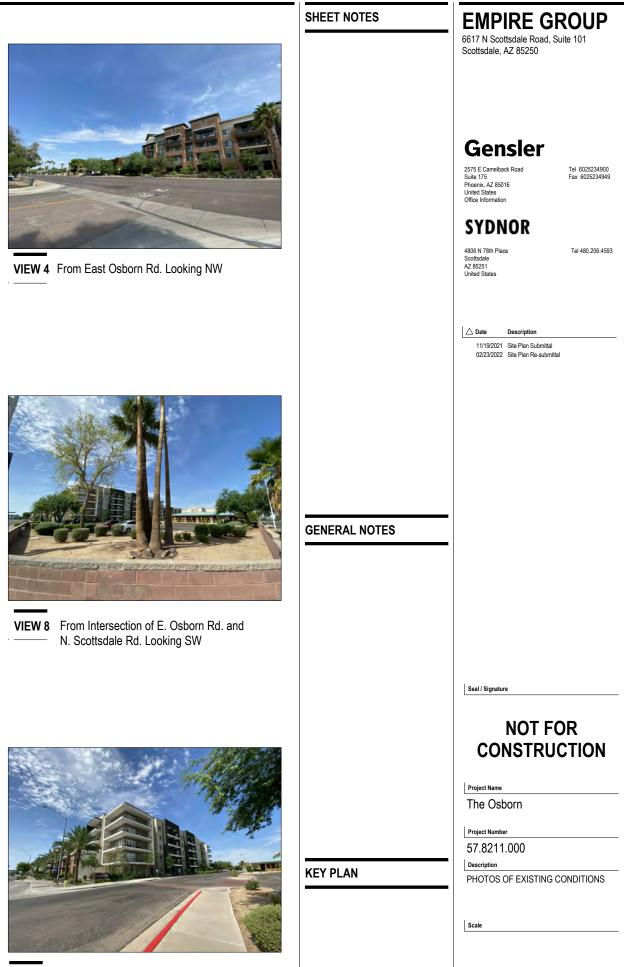
VIEW 2 From East Osborn Rd. Looking SE



- VIEW 5 From Intersection of E. Osborn Rd. and N. Scottsdale Rd. Looking NW
- VIEW 6 From Intersection of E. Osborn Rd. and N. Scottsdale Rd. Looking NE



VIEW 7 From Intersection of E. Osborn Rd. and N. Scottsdale Rd. Looking SE






VIEW 9 From N. Scottsdale Rd. Looking NW



VIEW 10 From N. Scottsdale Rd. Looking NE



Exhibit 1 VIEW 11 From N. Scottsdale Rel Looking SE



VIEW 12 From N. Scottsdale Rd. Looking SW

© 2021 Gensle

17.1







VIEW 15 Along Turn at South Property Line Looking SE



VIEW 13 Along Turn at South Property Line Looking NW

VIEW 17 From N. 71st St. Looking NE

Along Turn at South Property Line Looking NE VIEW 14

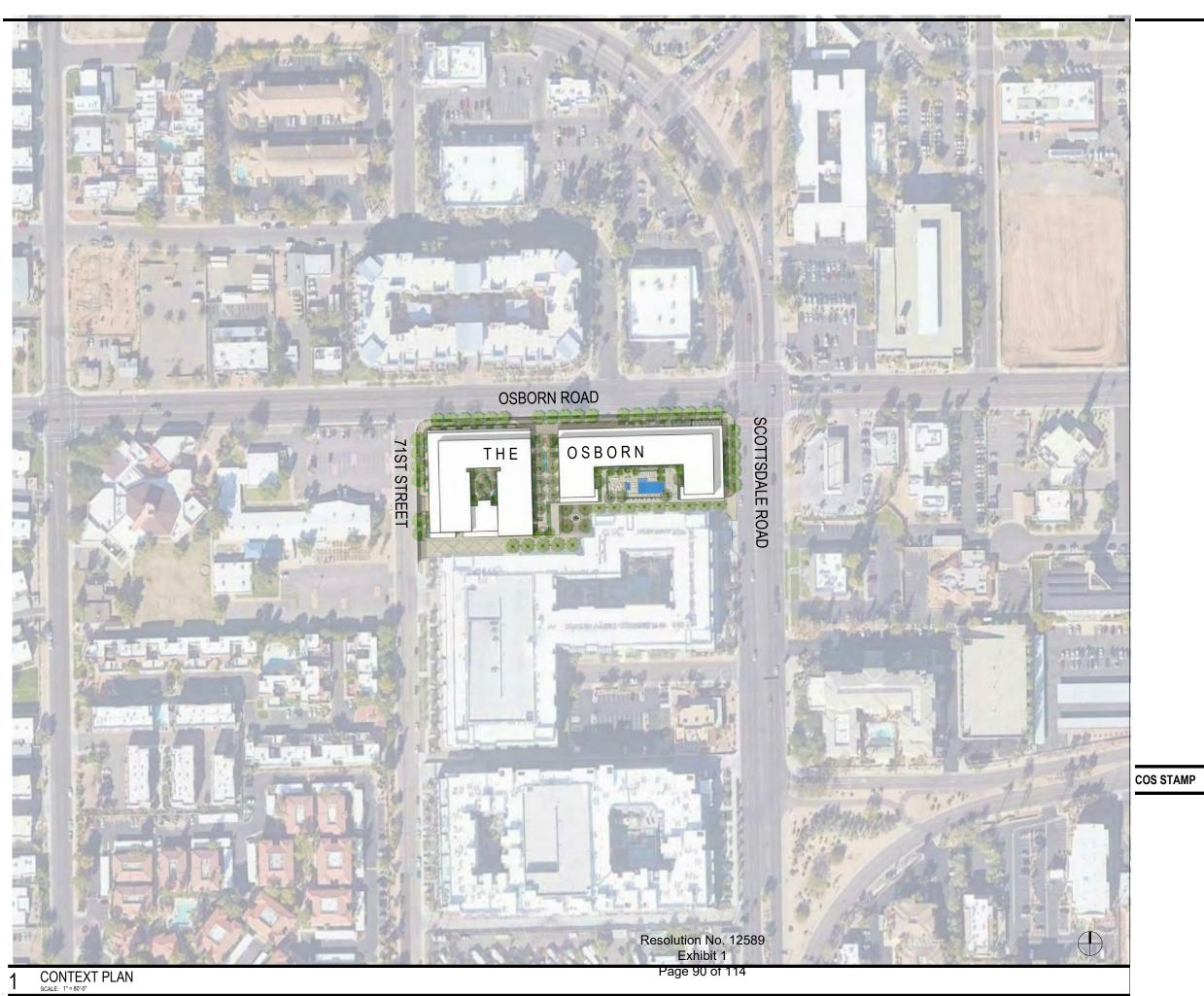
VIEW 18 From N. 71st St. Looking SE



VIEW 19 From N. 71st St. Looking SW



Resolution No. 12589 Exhibit 1 Page 89 of 114



# Gensler

2575 E Camelback Road Suite 175 Phoenix, AZ 85016 United States Office Information

SYDNOR 4806 N 78th Place Scottsdale AZ 85251 United States

Tel 6025234900 Fax 6025234949

Tel 480.206.4593

🛆 Date Description

11/19/2021 Site Plan Submittal 02/23/2022 Site Plan Re-submittal

Seal / Signature

## NOT FOR CONSTRUCTION

Project Name

The Osborn

Project Number

57.8211.000

Description CONTEXT PLAN

Scale 1" = 80'-0"

21.E



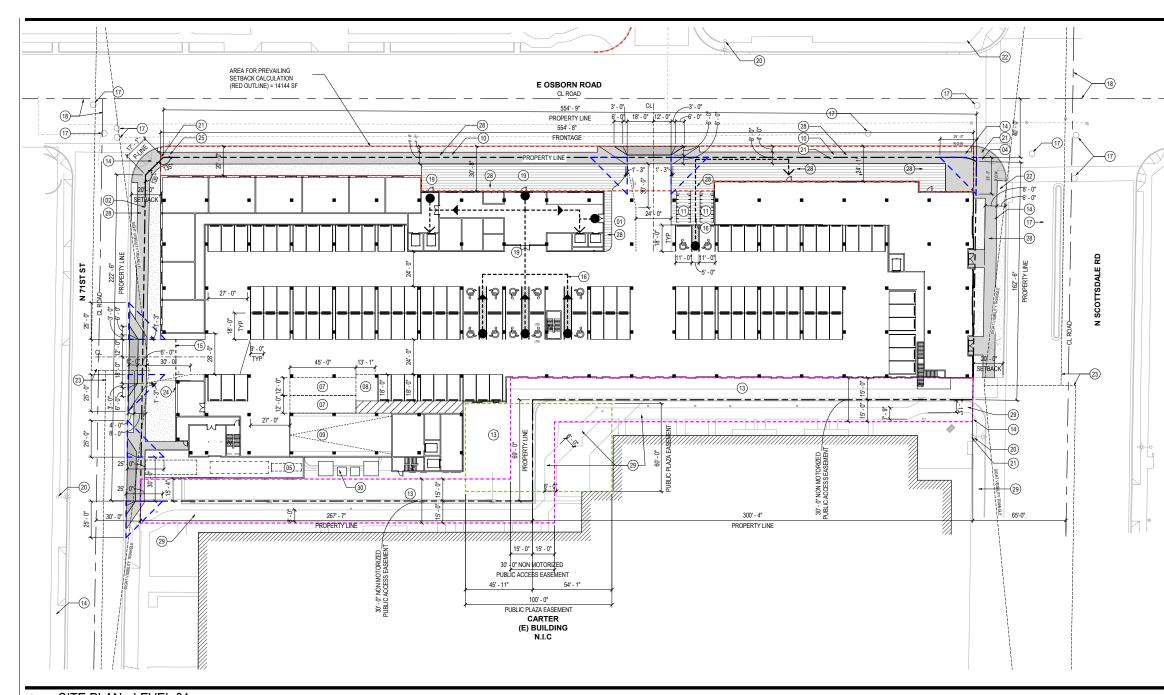
Gensler + SYDNOR

EMPIRE GROUP 6617 N Scottsdale Road, Suite 101 Scottsdale, AZ 85250

Resolution No. 12589 Exhibit 1 Page 91 of 114

# CASE PRE-APP NUMBER - 914-PA-2021 EXHIBIT 4

EMPIRE GROUP | SCOTTSDALE AND OSBORN



### SITE PLAN - LEVEL 01 SCALE: 1" = 30'-0"

ZONING		PARKING		PROGRAM					-
ASSESSOR'S PARCEL NO	130-16-114	VEHICULAR PARKING REQUIRE	<u>D</u>	MEMORY CARE	31.710 GSF				TOAD
PARCEL ZONING:	D/DMU - TYPE 2 PBD DO	ASSISTED LIVING	0.70 PER UNIT	MEMORY CARE			ŕ	al	DEN
DEVELOPMENT	TYPE 2	INDEPENDENT LIVING RESTAURANT	1.25 PER UNIT		38 UNITS			MAL PA	НАМ
PROPOSED BUILDING HEIGHT	74'		ARE (.7 X 115 UNITS) = 81 SPACES	ASSISTED LIVING	74,620 GSF		2 1	E CAMELBACK RO	
BASE BUILDING HEIGHT	66'	INDEPENDENT LIVING RESTAURANT	(1.25 X 132) = 165 SPACES (1 PER 300 FOR 9622 SF OF RESTAURANT)		77 UNITS	ш	RBL,	R RD	9
GROSS LOT AREA	3.59 +/- GROSS ACRES		= 33 SPACES	INDEPENDENT LIVING	126,066 GSF 132 UNITS	STREI	ATE	NTTSDAL	ROA
NET LOT AREA	2.58 +/- NET ACRES	PARKING REQUIRED	= 279 SPACES	RESTAURANT	9,929 SF	BTH S	OLDW		
SETBACKS	SCOTTSDALE ROAD 20'-0" REQUIRED AND PROVIDED 71ST STREET 20' REQUIRED AND PROVIDED	PARKING PROVIDED	338 SPACES	COMMON AREAS	27,780 SF	10 Z	δz	N DRI BOU	N MI
	OSBORN ROAD PREVAILING SETBACK CALCULATION: PER DEVELOPMENT STANDARDS, IN A TYPE 2 AREA, FACADE	LOWER LEVEL 01 LEVEL 01	222 SPACES 116 SPACES	TOTAL GROSS FLOOR AREA =	270,105 SF			E INDIAN SCHOOL RO	G N MILLER
	GREATER THAN 200' SHOULD BE LOCATED SUCH THAT THE PREVAILING SETBACK IS BETWEEN 25' - 35'.	PARKING PROVIDED	338 SPACES					1	
	AREA BETWEEN BACK OF CURB AND BUILDING FACADE =14144 SF FRONTAGE = 554'-8"	ACCESSIBLE PARKING PROVID							1//
	PREVAILING SETBACK = AREA/LENGTH = 13886/553.9 = 25.5, WHICH MEETS REQUIREMENTS.	(THESE ARE INCLUDED IN TOTA					$\sim$		
	mon meeto negon emento.	BICYCLE PARKING REQUIRED = 1 PER EVERY 10 V							
STEPBACKS	PER THE ZONING ORDINANCE NO AMENDMENTS	PER 338 VEHICULAR PARKING				_		E OSBORN ROAD	
GFAR MAXIMUM	1.4 OR 539.700 SF	REQUIRED = (338 X 2)/10 - 68 RE 68 PROVIDED	QUIRED						
GFAR MAAIMUM	1.4 UK 539,700 SF			Resolution	No. 12589	I	SITE		
GROSS FLOOR AREA	270,105 SF			Exhi	bit 1		l l		
				Paue 92	2 of 114				
PROJECT DATA							VICINITY M	٩P	
SCALE: 3" = 1'-0"							SCALE: 1" = 30'-0"		

### SHEET NOTES

- 01 RESIDENTIAL DROP-OFF
- 02 PROPERTY LINE 03 FIRELANE
- 04 ELECTRICAL EQUIPMENT 05 REFUSE COMPACTOR
- 07 45' X 12' LOADING AREA
- 08 13' X 18' LOADING AREA
- To a to Loginito area
   RAMP DOWN TO PARKING LEVEL BELOW
   LIGHT FIXTURES ARE TO BE REPLACED WITH THE CURRENT APPLICABLE STANDARD.
   THESE FIXTURES WILL BE REPLACED AND RELOCATED AS REQUIRED TO ACCOMODATE THE PROPOSED DEVELOPMENT. 11 BICYCLE PARKING
- 13 PASEO
- 14 (E) FIRE HYDRANT
- 15 VEHICULAR ENTRY GATE 16 ADA ACCESS ROUTE
- 17 MANHOLE 18 STREET CENTER LINE
- 19 MAIN ENTRY 20 RECYCLE CONTAINERS
- 21 (E) STREET LIGHT PBOX

- 22 (E) TRAFFIC LIGHT 23 SIGHT VISIBILITY TRIANGLE (SVT) 24 KNOX AND STROBE ACCESS SYSTEM 24 KNOX AND STROBE ACCESS SYSTEM 24 LIGHT FUTURE CONTAINS CELL TOWER ON THE POLE TRUTURE TO REMAIN IN PLACE. IF RELOCATION IS NEEDED. OWNER WILL COORDINATE WILT CELL PROVIDER FOR REQUIRED RELOCATION AND ASSOCIATED COSTS.
- 28 NEW SIDEWALK
- 29 EXISTING SIDEWALK TO REMAIN 30 UTILITY EQUIPMENT

# **EMPIRE GROUP**

6617 N Scottsdale Road, Suite 101 Scottsdale, AZ 85250

# Gensler

2575 E Camelback Road Suite 175 Phoenix, AZ 85016 United States Office Information

# SYDNOR

4806 N 78th Place Scottsdale AZ 85251 United States

Tel 6025234900 Fax 6025234949

Tel 480.206.4593

#### 🛆 Date Description

11/19/2021 Site Plan Submittal 02/23/2022 Site Plan Re-submittal 05/03/2022 Site Plan Re-submittal

### LEGEND

 PREVAILING SETBACK
 NON MOTORIZED PUBLIC ACCESS EASEMENT
 PUBLIC PLAZA EASEMENT
 25' ROW / SAFETY

### COS STAMP

YDEN ROAD

AN A

NORTH  $\hat{\Phi}$ 



Seal / Signature

### NOT FOR CONSTRUCTION

Project Name

The Osborn

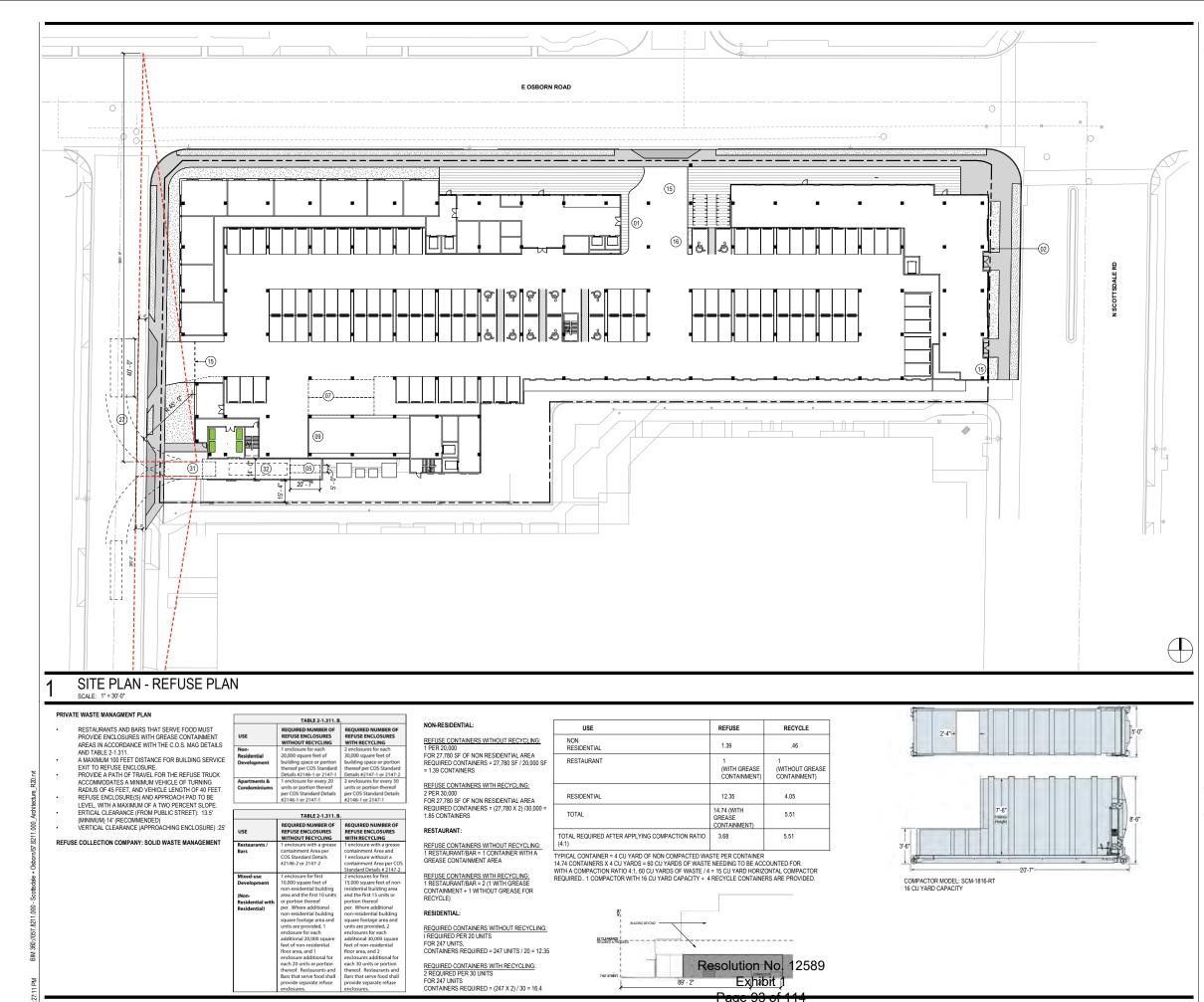
Project Number

57.8211.000

Description SITE PLAN

Scale As indicated

21.F



Exhibit

<del>age 93 of 11</del>

**REFUSE CALCULATIONS** SCALE: 3" = 1'-0

nclosures.

### SHEET NOTES

- 01 RESIDENTIAL DROP-OFF
- 02 PROPERTY LINE 05 REFUSE COMPACTOR
- 07 45' X 12' LOADING AREA
- 09 RAMP DOWN TO PARKING LEVEL BELOW 15 VEHICULAR ENTRY GATE
- 16 ADA ACCESS ROUTE
- 27 REFUSE TRUCK PATH
- 31 RECYCLE TRUCK 32 ROLL OFF AREA

**EMPIRE GROUP** 

6617 N Scottsdale Road, Suite 101 Scottsdale, AZ 85250

## Gensler

2575 E Camelback Road Suite 175 Phoenix, AZ 85016 United States Office Information

Tel 6025234900 Fax 6025234949

SYDNOR

4806 N 78th Place Scottsdale AZ 85251 United States

Tel 480.206.4593

🛆 Date Descriptio

> 11/19/2021 Site Plan Submittal 02/23/2022 Site Plan Re-submittal 05/03/2022 Site Plan Re-submittal

Seal / Signature

### NOT FOR CONSTRUCTION

Project Name

The Osborn

Project Number

57.8211.000

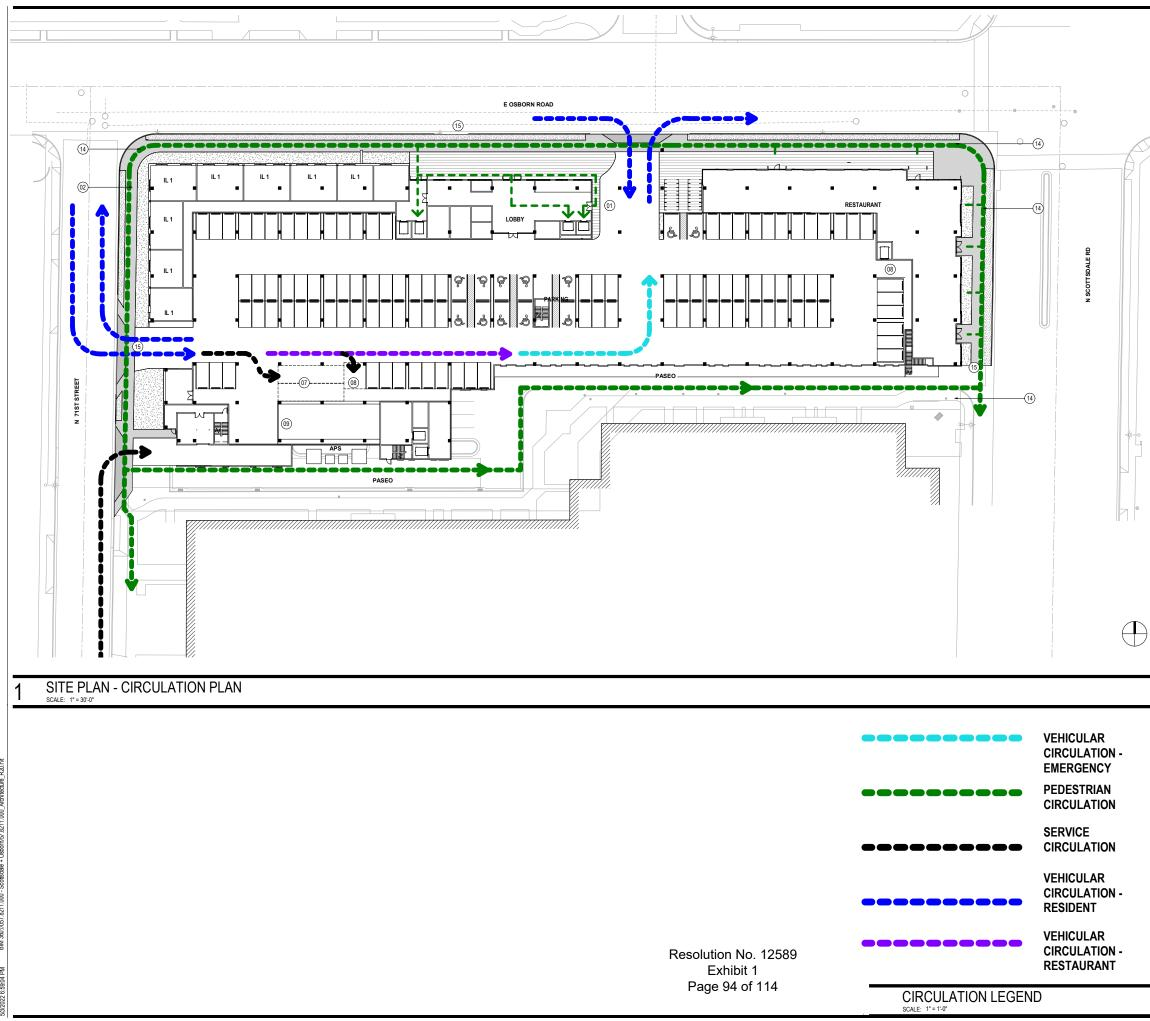
Description REFUSE PLAN

Scale As indicated

21.H

© 2021 Gensle

### COS STAMP



### SHEET NOTES

- 01 RESIDENTIAL DROP-OFF 02 PROPERTY LINE 07 45 X 12 LOADING AREA 08 13 X 18 LOADING AREA 09 RAMP DOWN TO PARKING LEVEL BELOW 14 (75-107 LINCOUNT
- 14 (E) FIRE HYDRANT 15 VEHICULAR ENTRY GATE

# **EMPIRE GROUP**

6617 N Scottsdale Road, Suite 101 Scottsdale, AZ 85250

# Gensler

2575 E Camelback Road Suite 175 Phoenix, AZ 85016 United States Office Information

SYDNOR

Tel 6025234900 Fax 6025234949

4806 N 78th Place Scottsdale AZ 85251 United States

Tel 480.206.4593

🛆 Date Description

> 11/19/2021 Site Plan Submittal 02/23/2022 Site Plan Re-submittal 05/03/2022 Site Plan Re-submittal

Seal / Signature

### NOT FOR CONSTRUCTION

Project Name

The Osborn

Project Number

57.8211.000

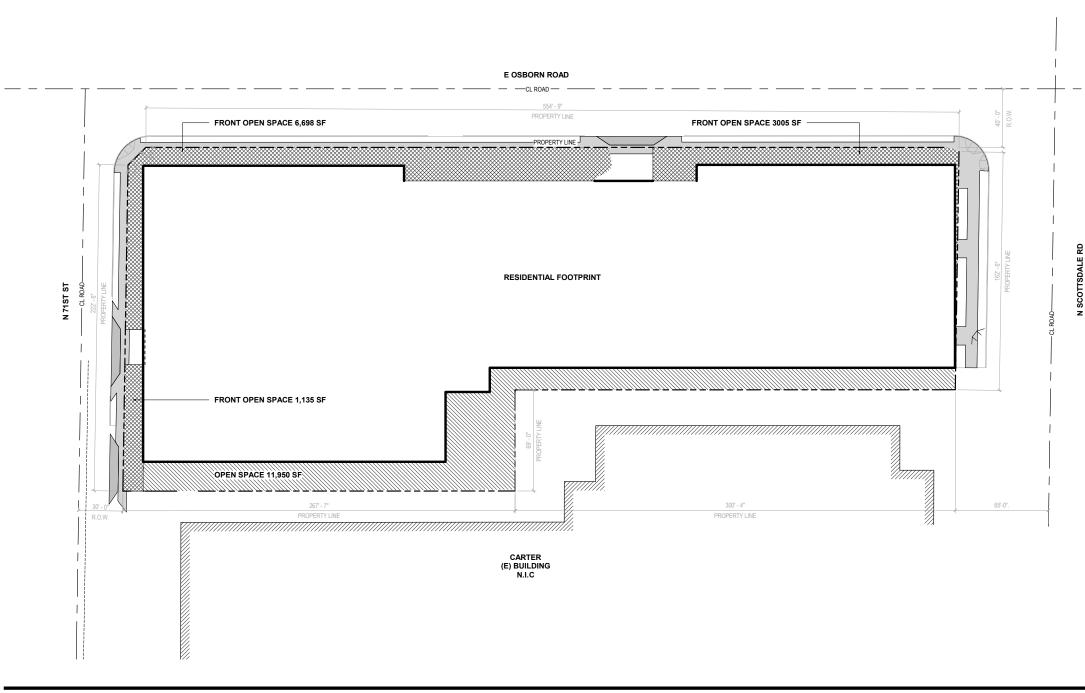
Description PEDESTRIAN AND VEHICULAR CIRCULATION PLAN

Scale As indicated

21.U

© 2021 Gensler

### COS STAMP



# 01 SITE PLAN - LEVEL 01 OPENSPACE

### OPEN SPACE PROVIDED:

OPEN SPACE PROVIDED = 22,788 SF \*PROPERTIES IN DOWNTOWN SCOTTSDALE DO NOT REQUIRE MINIMUM OPEN SPACE

PARKING LOT LANDSCAPING REQUIRED PARKING LOT AREA \* 15% 0 SF X .15 = 0 SF

\*ENCLOSED PARKING GARAGE IS BEING PROVIDED; NO SURFACE PARKING IS PROVIDED ON SITE

Resolution No. 12589 Exhibit 1 Page 95 of 114

# **EMPIRE GROUP**

6617 N Scottsdale Road, Suite 101 Scottsdale, AZ 85250

# Gensler

2575 E Camelback Road Suite 175 Phoenix, AZ 85016 United States Office Information

SYDNOR

Tel 6025234900 Fax 6025234949

4806 N 78th Place Scottsdale AZ 85251 United States

Tel 480.206.4593

△ Date Description

11/19/2021 Site Plan Submittal 02/23/2022 Site Plan Re-submittal

Seal / Signature

## NOT FOR CONSTRUCTION

Project Name

The Osborn

Project Number

57.8211.000

Description
OPEN SPACE PLAN

Scale As indicated

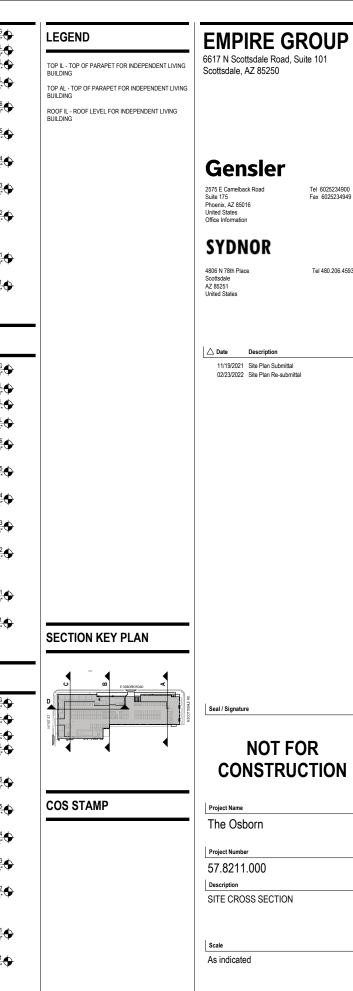
21.I

© 2021 Gensler



### COS STAMP

					T.O. E
				2:1	/
				·····	/
		↓ <b>  </b>		11	
				5	
				Rack OF C	
	·				L OWER I
				hanna taran da kana taran t	LOWER
UILDING SECTION C ALE: 1/16"= 1'-0"					τo
				2:1	/
				۲۴ ۲	
				11	
				9.2	
				20.0° , 20.0°	
				21-2	
		3			LOWER
UILDING SECTION B					
					T.O.
				2:1	/
				44	
				<u>, 9.0</u>	
	·			20-0° - U	
				BACK	OSBOR
		F	Resolution No. 12589 Exhibit 1		
JILDING SECTION A		F	Resolution No. 12589 Exhibit 1 Page 90 of 114		



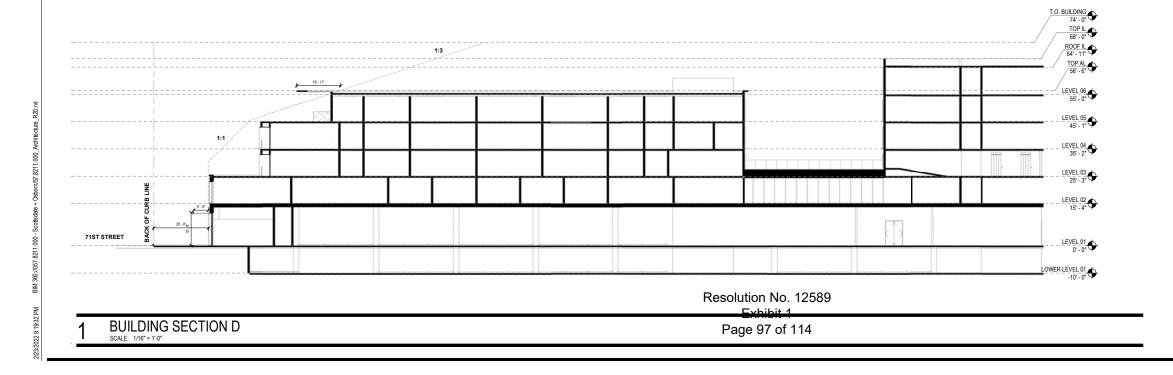
Tel 6025234900 Fax 6025234949

Tel 480.206.4593

# NOT FOR CONSTRUCTION

SITE CROSS SECTION

21.J\_01



### LEGEND

TOP IL - TOP OF PARAPET FOR INDEPENDENT LIVING BUILDING

TOP AL - TOP OF PARAPET FOR INDEPENDENT LIVING BUILDING

ROOF IL - ROOF LEVEL FOR INDEPENDENT LIVING BUILDING

# **EMPIRE GROUP**

6617 N Scottsdale Road, Suite 101 Scottsdale, AZ 85250

# Gensler

2575 E Camelback Road Suite 175 Phoenix, AZ 85016 United States Office Information

SYDNOR

Tel 6025234900 Fax 6025234949

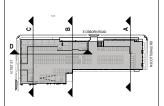
4806 N 78th Place Scottsdale AZ 85251 United States

Tel 480.206.4593

△ Date Description

11/19/2021 Site Plan Submittal 02/23/2022 Site Plan Re-submittal

### SECTION KEY PLAN



COS STAMP

Seal / Signature

# NOT FOR CONSTRUCTION

Project Name

The Osborn

Project Number

57.8211.000

Description
SITE CROSS SECTION

Scale As indicated

21.J\_02



### SHEET NOTES

- 01 ARCHITECTURAL SYNTHETIC PLASTER A
- 02 ARCHITECTURAL SYNTHETIC PLASTER B 03 ARCHITECTURAL SYNTHETIC PLASTER C
- 04 HIGH PERFORMANCE CLEAR GLAZING 05 METAL COPING CAP B
- 06 ALUMINUM WINDOW FRAME EXTENSION B 07 METAL SCREEN GUARDRAIL A
- 08 ARCHITECTURAL CMU VENEER A 09 DRIVE ENTRANCE
- 10 METAL FRAME B
- 12 GATE ENCLOSURE MATCHING ADJACENT WALL COLOR 13 METAL CANOPY B
- 14 METAL CANOPY A 15 COMPOSITE WALL PANEL A
- 16 COMPOSITE WALL PANEL B 17 GLASS GUARDRAIL
- 18 METAL CANOPY A
- 19 BUILDING ENTRANCE
- 20 ARCHITECTURAL CMU B 21 METAL SCREEN TO SUPPORT LANDCSAPING
- METRE SCREEN TO SOFF OR DANK
   LOUVERED SHADE CANOPY
   VERTICAL SHADING ELEMENTS AT WINDOWS, TYPICAL

Note: Encroachments are permitted. Refer to ordinance.

### **EMPIRE GROUP** 6617 N Scottsdale Road, Suite 101

Scottsdale, AZ 85250

# Gensler

# SYDNOR

4806 N 78th Place Scottsdale AZ 85251 United States

Tel 6025234900 Fax 6025234949

Tel 480.206.4593

#### 🛆 Date Description

11/19/2021 Site Plan Submittal 02/23/2022 Site Plan Re-submittal 05/03/2022 Site Plan Re-submittal

TOP IL - TOP OF PARAPET FOR INDEPENDENT LIVING BUILDING

TOP AL - TOP OF PARAPET FOR INDEPENDENT LIVING BUILDING

ROOF IL - ROOF LEVEL FOR INDEPENDENT LIVING BUILDING

### COS STAMP

Project Name The Osborn

Project Number

Seal / Signature

57.8211.000

Description BUILDING ELEVATIONS

NOT FOR

CONSTRUCTION

Scale 1" = 30'-0"


21.V

© 2021 Gensle

LEGEND

# 2575 E Camelback Road Suite 175 Phoenix, AZ 85016 United States Office Information

# **MATERIAL BOARD**




EMPIRE GROUP 6617 N Scottsdale Road, Suite 101 Scottsdale, AZ 85250

Resolution No. 12589 Exhibit 1 Page 99 of 114

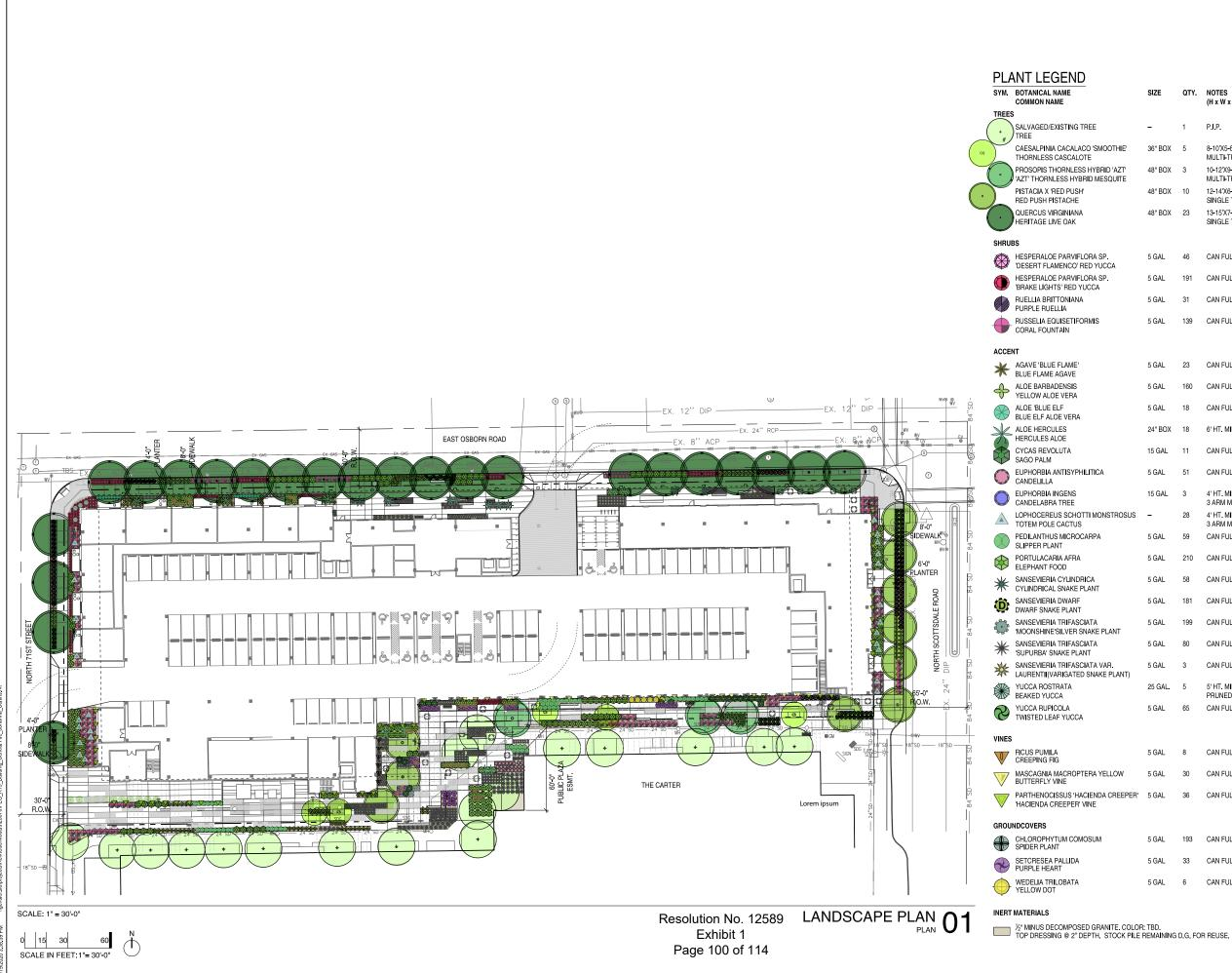






# METAL B COATED DK BRONZE

CASE PRE-APP NUMBER - 914-PA-2021



	SIZE	QTY.	NOTES (H x W x CAL.)
	-	1	P.I.P.
HIE'	36" BOX	5	8-10'X5-6'X1.5-2"MIN. MULTI-TRUNK
AZT' JITE	48" BOX	3	10-12'X9-11'X2.75-3.5'MIN. MULTI-TRUNK
	48" BOX	10	12-14'X6-8'X3-4"MIN SINGLE TRUNK
	48" BOX	23	13-15'X7-9'X3-4"MIN. SINGLE TRUNK
	5 GAL	46	CAN FULL
	5 GAL	191	CAN FULL
	5 GAL	31	CAN FULL
	5 GAL	139	CAN FULL
	5 GAL	23	CAN FULL
	5 GAL	160	CAN FULL
	5 GAL	18	CAN FULL
	24" BOX	18	6' HT. MIN.
	15 GAL	11	CAN FULL
	5 GAL	51	CAN FULL
	15 GAL	3	4' HT. MIN. 3 ARM MIN.
ROSUS	-	28	4' HT. MIN. 3 ARM MIN.
	5 GAL	59	CAN FULL
	5 GAL	210	CAN FULL
	5 GAL	58	CAN FULL
	5 GAL	181	CAN FULL
IT	5 GAL	199	CAN FULL
	5 GAL	80	CAN FULL
ANT)	5 GAL	3	CAN FULL
,,	25 GAL.	5	5' HT. MIN PRUNED TRUNK
	5 GAL	65	CAN FULL
	5 GAL	8	CAN FULL
W	5 GAL	30	CAN FULL
EEPER'	5 GAL	36	CAN FULL
	5 GAL	193	CAN FULL
	5 GAL	33	CAN FULL
	5 GAL	6	CAN FULL

# SCOTTSDALE & **OSBORN**

3380 N SCOTTSDALE ROAD SCOTTSDALE, AZ 85251

# Gensler

2575 E Camelback Road Suite 175 Phoenix, AZ 85016 United States

Tel 602.523.4900 Fax 602.523.4949

# **SYDNOR**

4806 N 78TH Place Scottsdale, AZ 85251 United States

Tel 480.206.4593

COLWELL SHELOR LANDSCAPE ARCHITECTURE 4400 north 12th street, suite 104 phoetik, alterna 85014 6922-852-915

△ Date Description

11/12/21 Development Application 02/23/22 Development Re-Application 05/03/22 Development Re-Application

AREONAN

Seal / Signature



Project Name

SCOTTSDALE & OSBORN SENIOR LIVING

Project Number

21031

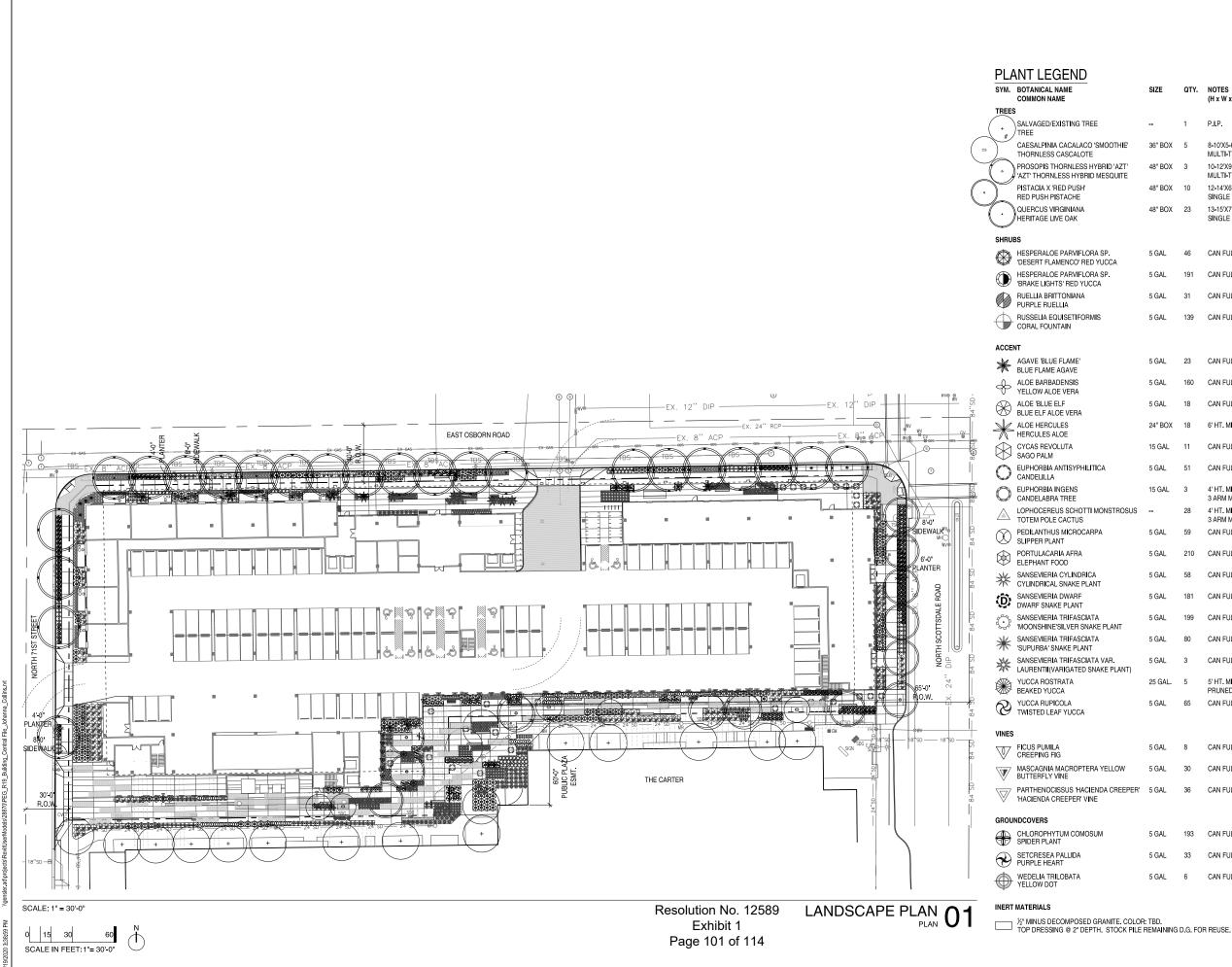
Description

AS NOTED

Scale

LANDSCAPE PLAN

L2.00



05	SB	0	R	Ν
$\mathbf{v}$		$\mathbf{v}$	••	

3380 N SCOTTSDALE ROAD SCOTTSDALE, AZ 85251

**SCOTTSDALE &** 

# Gensler

2575 E Camelback Road Sulte 175 Phoenix, AZ 85016 United States

Tel 602.523.4900 Fax 602.523.4949

### SYDNOR

4806 N 78TH Place Scottsdale, AZ 85251 United States Tel 480.206.4593

COLWELL SHELOR LANDSCAPE ARCHITECTURE 4450 north 12th street, s phoentx, arizona 85014 p 602,633,2195

△ Date Description

Dev
Dev
Dev

evelopment Application evelopment Re-Application velopment Re-Application



Seal / Signature



Project Name

SCOTTSDALE & OSBORN SENIOR LIVING

Project Numbe

21031

Description

AS NOTED

Scale

LANDSCAPE PLAN



SIZE

---

36" BOX

48" BOX 3

48" BOX 10

48" BOX 23

5 GAL

24" BOX

15 GAL

5 GAL

15 GAL 3

5 GAL

25 GAL. 5

5 GAL

5 GAL

5 GAL

5 GAL

5 GAL

5 GAL

QTY. NOTES (H x W x CAL.)

P.I.P.

8-10'X5-6'X1.5-2"MIN

12-14 X6-8 X3-4 MIN

13-15'X7-9'X3-4'MIN

10-12'X9-11'X2.75-3.5"MIN.

MULTI-TRUNK

MULTI-TRUNK

SINGLE TRUNK

SINGLE TRUNK

46 CAN FULL

191 CAN FULL

139 CAN FULL

23 CAN FULL

160 CAN FULL

18 6' HT. MIN.

CAN FULL

CAN FULL

CAN FULL

4' HT MIN

3 ARM MIN

4 HT MIN

3 ARM MIN

CAN FULL

CAN FULL

CAN FULL

CAN FULL

5' HT MIN

CAN FULL

CAN FULL

CAN FULL

CAN FULL

CAN FULL

CAN FULL

193 CAN FULL

PRUNED TRUNK

210 CAN FULL

58 CAN FULL

199 CAN FULL

31

18

11

51

28

59

181

80

3

65

8

30

36

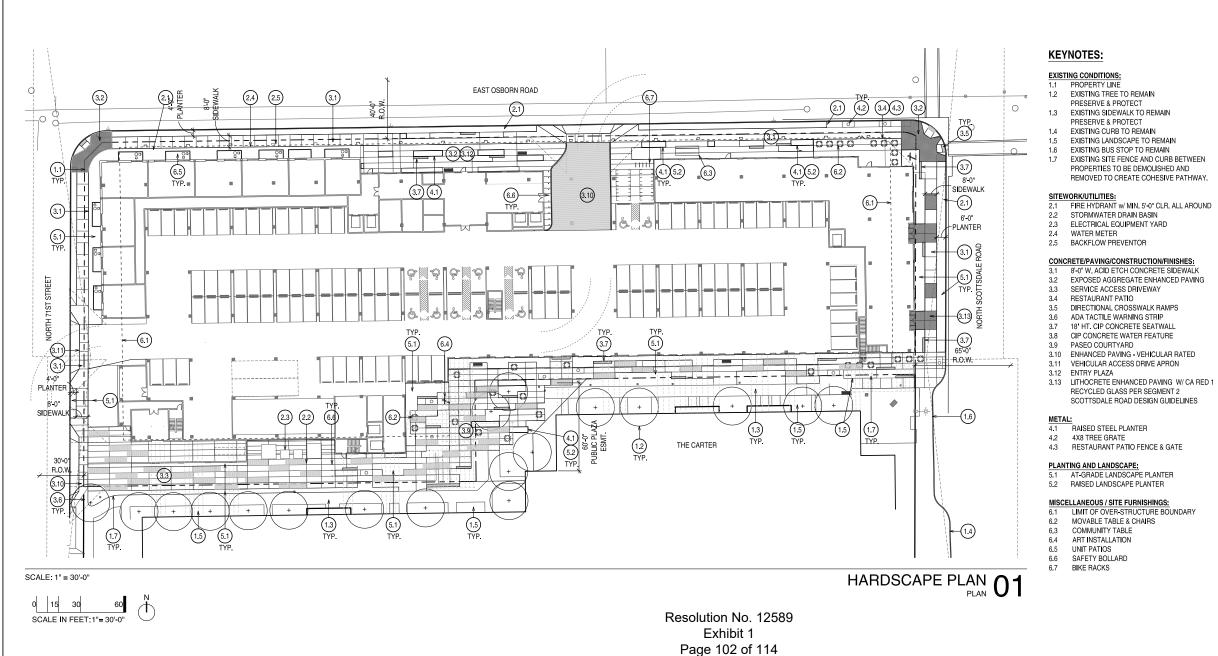
33

6

CAN FULL

1

5



- PRESERVE & PROTECT EXISTING SIDEWALK TO REMAIN
- PRESERVE & PROTECT EXISTING CURB TO REMAIN EXISTING LANDSCAPE TO REMAIN
- PROPERTIES TO BE DEMOLISHED AND

# CONCRETE/PAVING/CONSTRUCTION/FINISHES:

- SCOTTSDALE ROAD DESIGN GUIDELINES

- COMMUNITY TABLE
- ART INSTALLATION

EXISTING BUS STOP TO REMAIN EXISTING SITE FENCE AND CURB BETWEEN REMOVED TO CREATE COHESIVE PATHWAY.

# **SCOTTSDALE & OSBORN**

3380 N SCOTTSDALE ROAD SCOTTSDALE, AZ 85251

# Gensler

2575 E Camelback Road Sulte 175 Phoenix, AZ 85016 United States

Tel 602.523.4900 Fax 602.523.4949

### SYDNOR

4806 N 78TH Place Scottsdale, AZ 85251 United States

Tel 480.206.4593

COLWELL SHELOR LANDSCAPE ARCHITECTURE 4450 north 12th attract, suite 104 phoneth, autona 85014 p 602:e33.210

△ Date Description

11/12/21 Development Application 02/23/22 Development Re-Application 05/03/22 Development Re-Application



Seal / Signature



Project Name

SCOTTSDALE & OSBORN SENIOR LIVING

Project Numbe

21031

Description


### AS NOTED

Scale

HARDSCAPE PLAN




# THE PASEO LANDSCAPE CONCEPT



THE OSBORN / FEBRUARY 23, 2022


**COLWELL SHELOR LANDSCAPE ARCHITECTURE** 

# THE PASEO LANDSCAPE CONCEPT



THE OSBORN / FEBRUARY 23, 2022

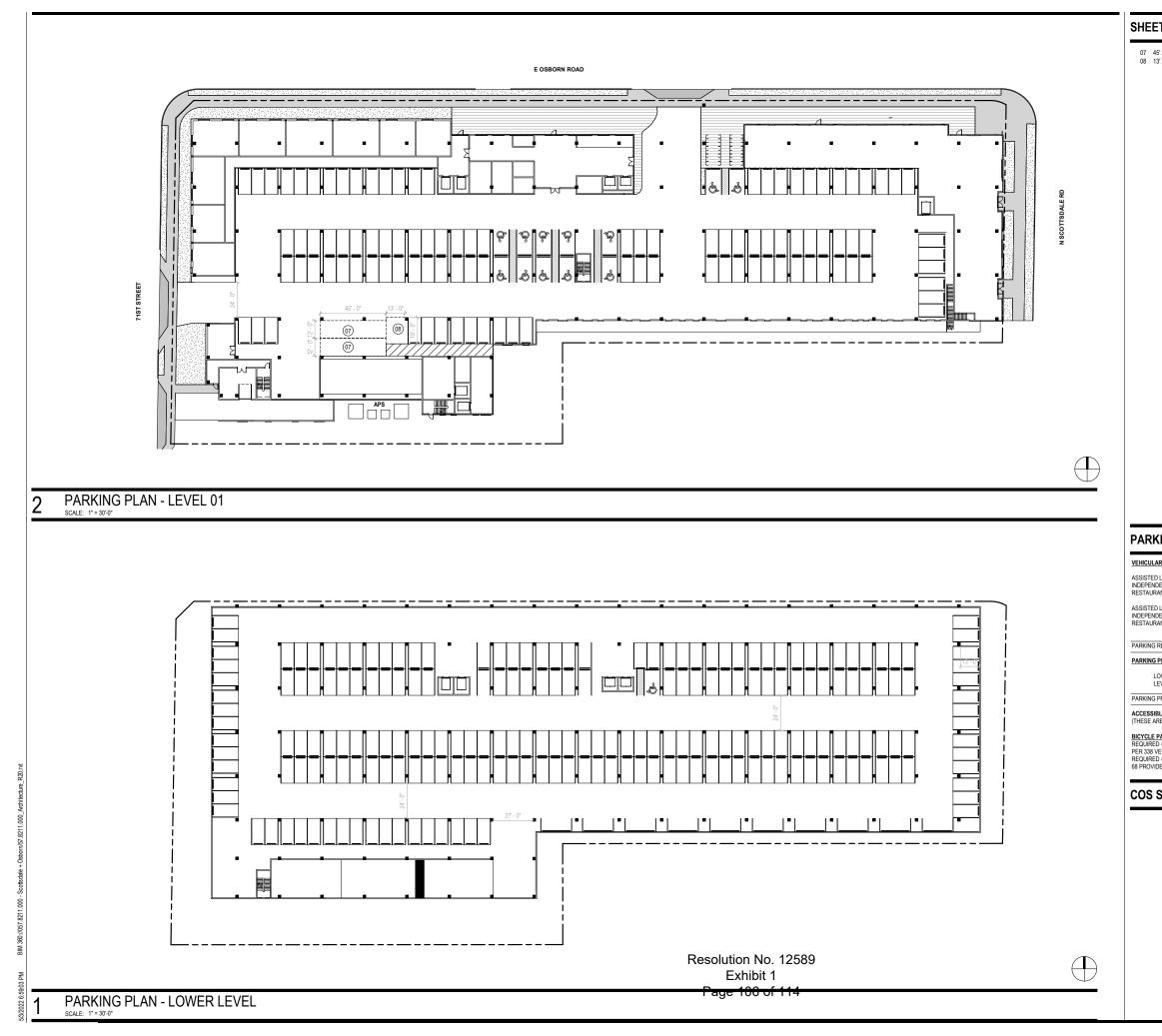
**COLWELL SHELOR LANDSCAPE ARCHITECTURE** 



Resolution No. 12589 Exhibit 1 Page 105 of 114

# EXHIBIT 5

# CASE PRE-APP NUMBER - 914-PA-2021



### SHEET NOTES

07 45' X 12' LOADING AREA 08 13' X 18' LOADING AREA

# **EMPIRE GROUP**

6617 N Scottsdale Road, Suite 101 Scottsdale, AZ 85250

# Gensler

2575 E Camelback Road Suite 175 Phoenix, AZ 85016 United States Office Information

SYDNOR

Tel 6025234900 Fax 6025234949

4806 N 78th Place Scottsdale AZ 85251 United States

Tel 480.206.4593

#### 🛆 Date Description

11/19/2021 Site Plan Submittal 02/23/2022 Site Plan Re-submittal 05/03/2022 Site Plan Re-submittal

### PARKING REQUIREMENTS

#### VEHICULAR PARKING REQUIRED

ASSISTED LIVING INDEPENDENT LIVING RESTAURANT	0.70 PER UNIT 1.25 PER UNIT		
ASSISTED LIVING + MEMORY CAP INDEPENDENT LIVING RESTAURANT	RE (.7 X 115 UNITS) = 81 SPACES (1.25 X 132) = 165 SPACES (1 PER 300 FOR 9622 SF OF RESTAURANT) = 33 SPACES		
PARKING REQUIRED	= 279 SPACES		
PARKING PROVIDED	338 SPACES		
LOWER LEVEL 01 LEVEL 01	222 SPACES 116 SPACES		
PARKING PROVIDED	338 SPACES		
ACCESSIBLE PARKING PROVIDED 13 SPACES (THESE ARE INCLUDED IN TOTAL COUNT NOTED ABOVE)			

BICYCLE PARKING REQUIRED = 1 PER EVERY 10 VEHICULAR PARKING PER 338 VEHICULAR PARKING REQUIRED = (338 X 2)/10 - 68 REQUIRED 68 PROVIDED

### COS STAMP

### NOT FOR CONSTRUCTION

Project Name

Seal / Signature

The Osborn

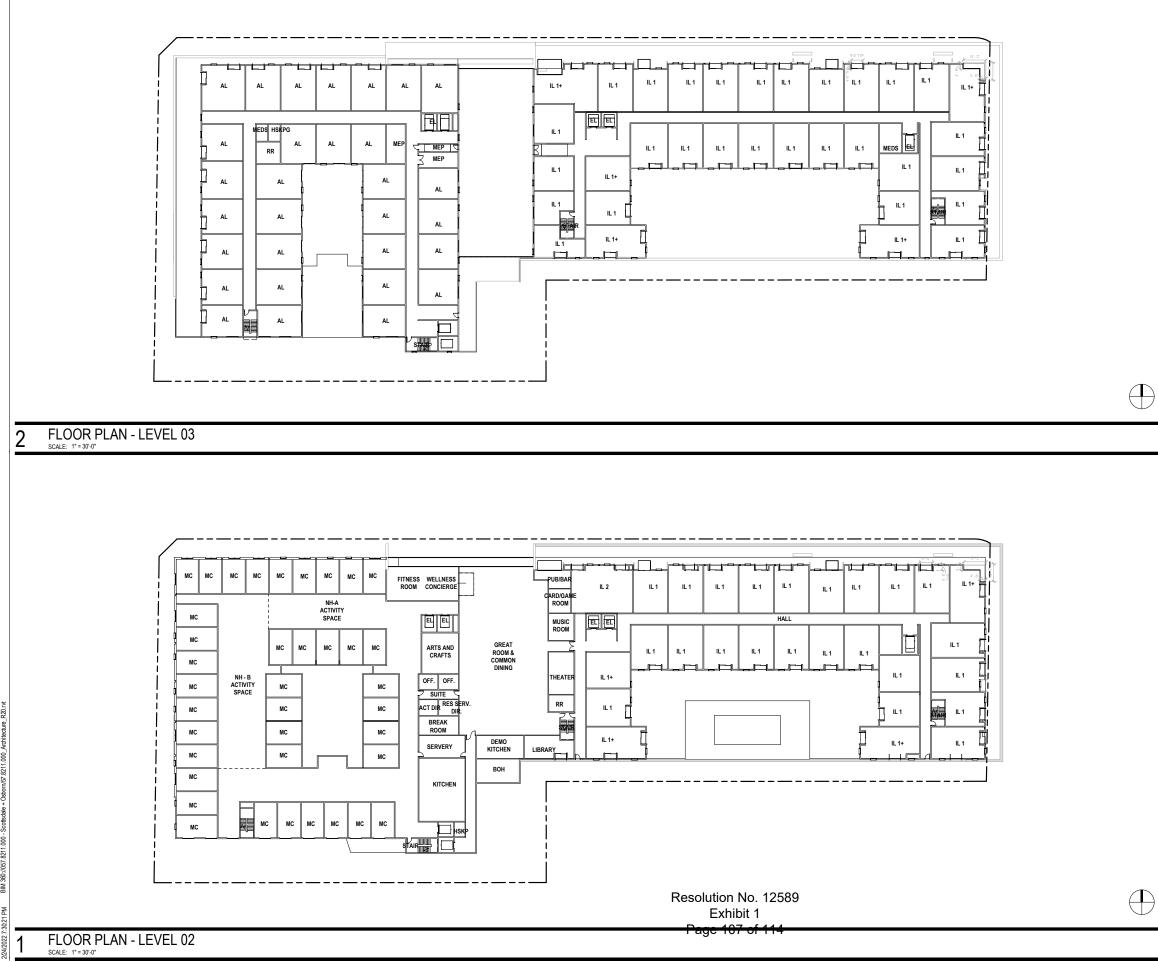
Project Number

57.8211.000

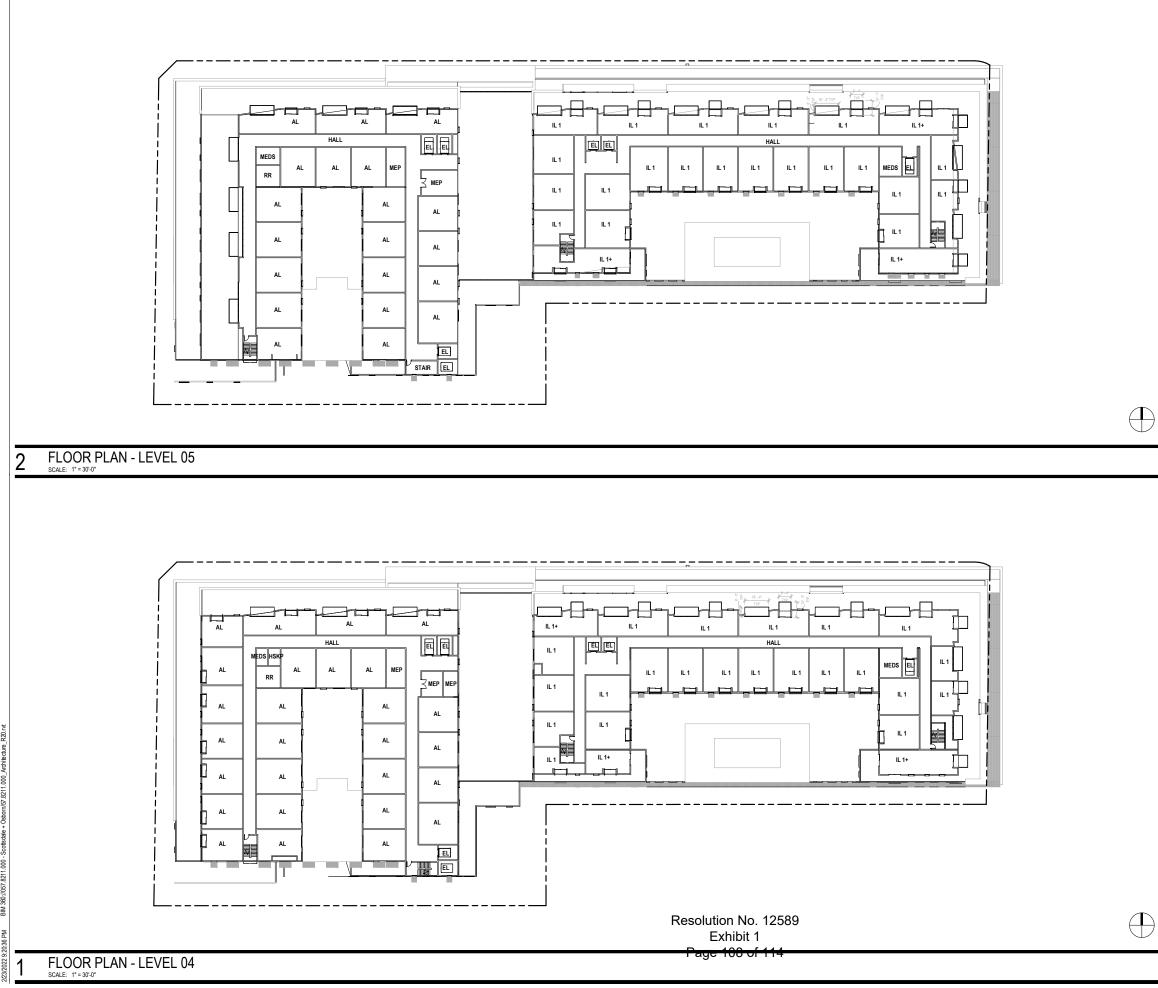
Description PARKING PLAN

Scale As indicated

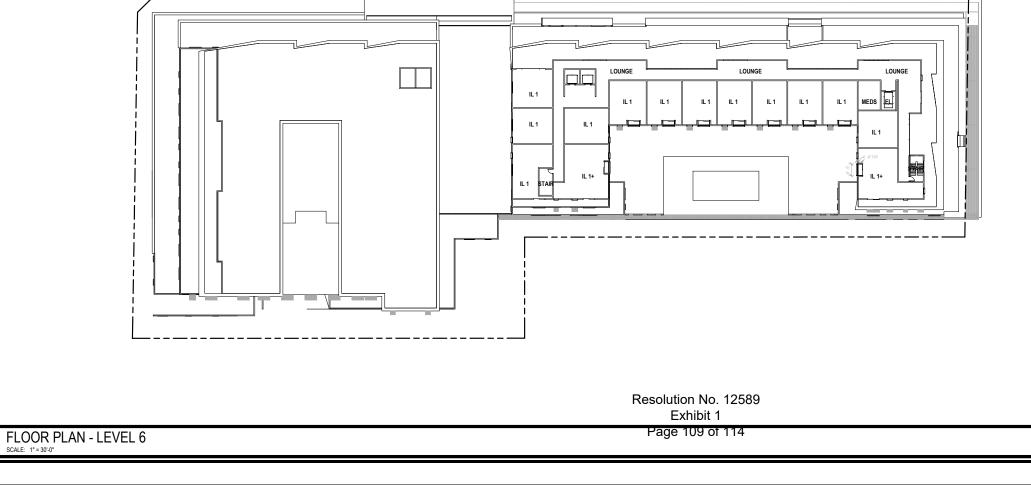
21.S



	SHEET NOTES	EMPIRE GROUP
		6617 N Scottsdale Road, Suite 101 Scottsdale, AZ 85250
		<b>Gensler</b> 2575 E Camelback Road Tel 6025234900
		Suite 175 Fax 6025234949 Phoenix, AZ 85016 United States Office Information
		SYDNOR
		4806 N 78th Place Tel 480.206.4593 Scottsdale AZ 85251
		United States
		$\bigtriangleup$ Date Description
		11/19/2021 Site Plan Submittal 02/23/2022 Site Plan Re-submittal
)		
	GENERAL NOTES	
		Seal / Signature
		NOT FOR CONSTRUCTION
		Project Name The Osborn
		Project Number 57.8211.000
	KEY PLAN	Description FLOOR PLAN - LEVEL 02-LEVEL 03
\ \		Scale 1" = 30'-0"
)		21.Y_02



	SHEET NOTES	EMPIRE GROUP
		6617 N Scottsdale Road, Suite 101 Scottsdale, AZ 85250
		<b>Gensler</b> 2575 E Camelback Road Tel 6025234900
		Suite 175 Fax 6025234949 Phoenix, AZ 85016 United States Office Information
		SYDNOR
		4806 N 78th Place Tel 480.206.4593 Scottsdale AZ 85251 United States
		Date Description     11/19/2021 Site Plan Submittal     Discription
		02/23/2022 Site Plan Re-submittal
)		
	GENERAL NOTES	
		Seal / Signature
		NOT FOR CONSTRUCTION
		Project Name
		The Osborn
		57.8211.000 Description
	KEY PLAN	FLOOR PLAN - LEVEL 04-LEVEL 05
)		
		21.Y_03



# **EMPIRE GROUP**

6617 N Scottsdale Road, Suite 101 Scottsdale, AZ 85250

# Gensler

2575 E Camelback Road Suite 175 Phoenix, AZ 85016 United States Office Information

Tel 6025234900 Fax 6025234949

SYDNOR

4806 N 78th Place Scottsdale AZ 85251 United States

Tel 480.206.4593

△ Date Description

11/19/2021 Site Plan Submittal 02/23/2022 Site Plan Re-submittal

### COS STAMP

 $\bigoplus$ 

NOT FOR CONSTRUCTION

Project Name

Seal / Signature

The Osborn

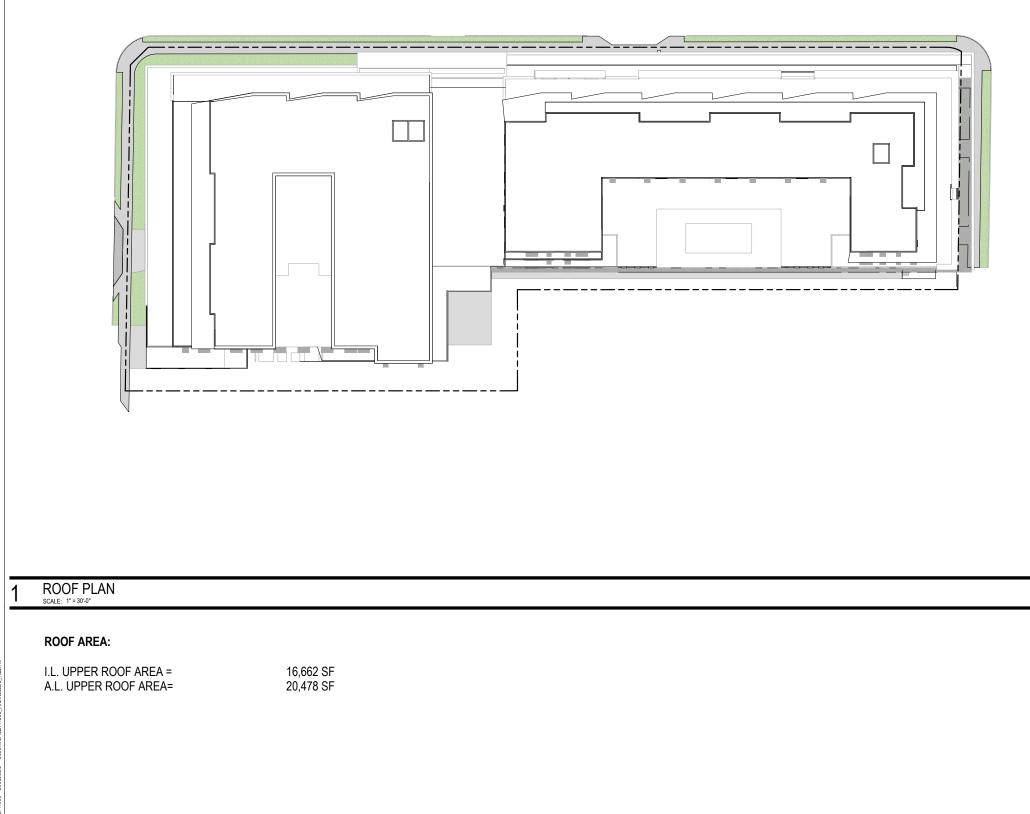
Project Number

57.8211.000

Description FLOOR PLAN - LEVEL 06

Scale 1" = 30'-0"

21.Y\_04



Resolution No. 12589 Exhibit 1 Page 110 of 114 

SHEET I	NOTES
---------	-------

# **EMPIRE GROUP**

6617 N Scottsdale Road, Suite 101 Scottsdale, AZ 85250

# Gensler

2575 E Camelback Road Suite 175 Phoenix, AZ 85016 United States Office Information

SYDNOR

Tel 6025234900 Fax 6025234949

4806 N 78th Place Scottsdale AZ 85251 United States

Tel 480.206.4593

△ Date Description

11/19/2021 Site Plan Submittal 02/23/2022 Site Plan Re-submittal

COS STAMP

Seal / Signature

## NOT FOR CONSTRUCTION

Project Name

The Osborn

Project Number

57.8211.000

Description FLOOR PLAN - ROOF

Scale As indicated

21.AA



Resolution No. 12589 Exhibit 1 Page 111 of 114



# CASE PRE-APP NUMBER - 914-PA-2021 EXHIBIT 1



Resolution No. 12589 Exhibit 1 Page 112 of 114




# CASE PRE-APP NUMBER - 914-PA-2021 EXHIBIT 2



Resolution No. 12589 Exhibit 1 Page 113 of 114

# EXHIBIT 3

CASE PRE-APP NUMBER - 914-PA-2021



Resolution No. 12589 Exhibit 1 Page 114 of 114

# EXHIBIT 5

# CASE PRE-APP NUMBER - 914-PA-2021



### A RESOLUTION OF THE CITY OF SCOTTSDALE, ARIZONA, AUTHORIZING THE MAYOR TO EXECUTE DEVELOPMENT AGREEMENT NO. 2022-137-COS FOR PROPERTY GENERALLY LOCATED AT 3380 N. SCOTTSDALE ROAD.

WHEREAS, A.R.S. § 9-500.05 authorizes the City to enter into development agreements with persons having an interest in real property located in the City; and

WHEREAS, it is in the best interest of the City and owner to enter into Development Agreement No. 2022-137-COS for a development 3380 N. Scottsdale Road; and

WHEREAS, this Development Agreement No. 2022-137-COS is consistent with the portions of the City's general plan applicable to the property on the date this Agreement is executed.

NOW, THEREFORE, LET IT BE RESOLVED, by the Council of the City of Scottsdale, as follows:

<u>Section 1</u>. That Mayor David D. Ortega is authorized and directed to execute Development Agreement No. 2022-137-COS after it has been executed by all other parties.

Section 2. That the City Clerk is hereby directed to record Development Agreement No. 2022-137-COS with the Maricopa County Recorder within ten (10) days of its execution by all parties.

<u>Section 3</u>. The City Council hereby authorizes the City Manager or his designee to execute any other documents and take such other actions as are necessary to carry out the intent of this Resolution and Contract No. 2022-137-COS.

PASSED AND ADOPTED by the Council of Scottsdale this \_\_\_\_\_day of \_\_\_\_\_\_, 2022.

ATTEST:

CITY OF SCOTTSDALE, an Arizona municipal corporation

By:

Ben Lane, City Clerk

By:\_

David D. Ortega, Mayor

APPROVED AS TO FORM: OFFICE OF THE CITY ATTORNEY

By:

Sherry R. Scott, City Attorney By: Joe Padilla, Deputy City Attorney

> Resolution No. 12580 Page 1 of 1 ATTACHMENT #4

Contract No. 2022-137-COS (Placeholder)

# DRAFT

### **RESOLUTION NO. 12570**

A RESOLUTION OF THE CITY COUNCIL OF THE CITY OF SCOTTSDALE, MARICOPA COUNTY, ARIZONA, ADOPTING A CONDITIONAL USE PERMIT FOR A "RESIDENTIAL HEALTH CARE FACILITY" USE ON +/- A 3.59-ACRE SITE, WITH DOWNTOWN/DOWNTOWN MULTIPLE USE TYPE-2 PLANNED BLOCK DEVELOPMENT DOWNTOWN OVERLAY (D/DMU-2 PBD DO) ZONING, LOCATED AT 3380 N SCOTTSDALE ROAD.

WHEREAS, the Planning Commission held a public hearing on August 24, 2022, and

NOW, THEREFORE, LET IT BE RESOLVED, by the City Council of the City of Scottsdale, Maricopa County, Arizona, as follows:

Section 1. That the City Council finds:

- a) that the granting of this conditional use permit per stipulations set forth on Exhibit 2 will not be materially detrimental to the public health, safety or welfare based on, but not limited to, the following factors: damage or nuisance arising from noise, smoke, odor, dust, vibration or illumination and impact on surrounding areas resulting from an unusual volume or character of traffic; and
- b) that the characteristics of the proposed conditional use are reasonably compatible with the types of uses permitted in the surrounding areas.
- c) That the additional zoning requirements necessary for a residential healthcare facility use, set forth on Exhibit 3 have been met.

<u>Section 2</u>. That a description of the conditional use permit is set forth in Case No. 17-UP-2021. The property that is subject to the conditional use permit is shown on Exhibit 1 and the conditional use permit approval is conditioned upon compliance with all of the stipulations that are set forth in Exhibits 2 and 3. All exhibits are incorporated herein by reference.

PASSED AND ADOPTED by the Council of the City of Scottsdale, Maricopa County, Arizona this \_\_\_\_ day of \_\_\_\_\_, 2022.

ATTEST:

CITY OF SCOTTSDALE, an Arizona Municipal Corporation

By:

Ben Lane City Clerk By:

David D. Ortega Mayor

APPROVED AS TO FORM: OFFICE OF THE CITY ATTORNEY

By:

Sherry R. Scott, City Attorney By: Joe Padilla, Deputy City Attorney

> Resolution 12570 Page 1 of 1 ATTACHMENT #6



**Close-up Aerial** 

1-ZN-2014#2

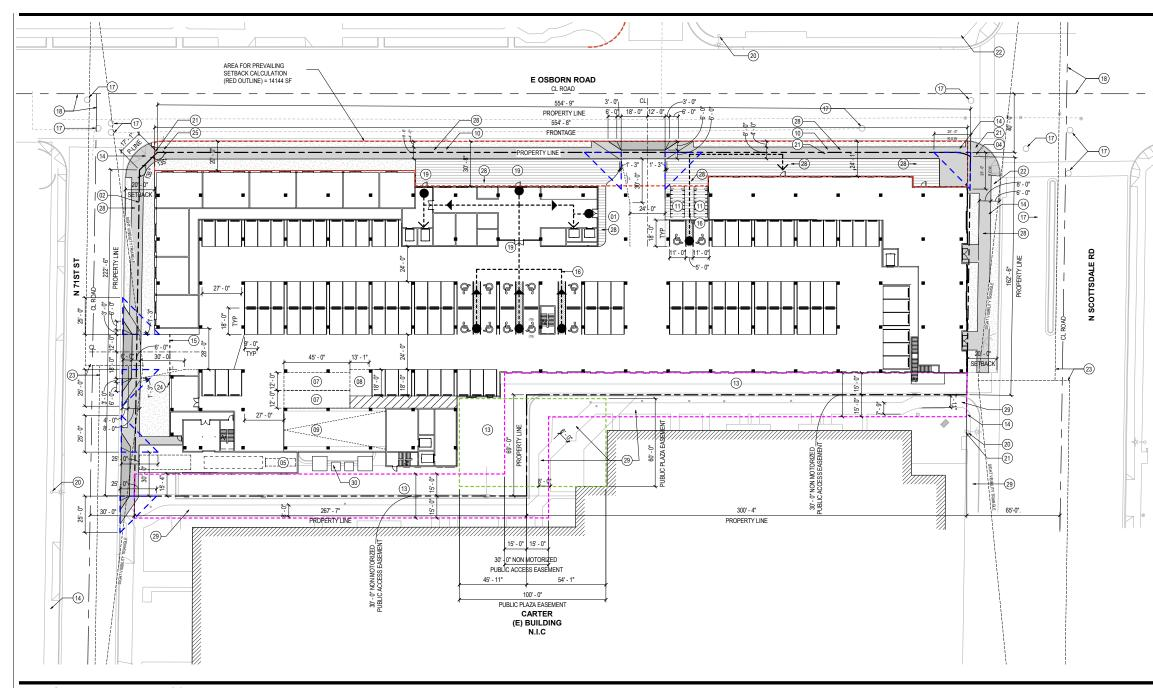
Resolution No. 12570 Exhibit 1

# Stipulations for the Conditional Use Permit For a Residential Healthcare Facility The Osborn Residential Health Care Facility Case Number: 17-UP-2021

These stipulations are in order to protect the public health, safety, welfare, and the City of Scottsdale.

### SITE DESIGN

- 1. CONFORMANCE TO CONCEPTUAL SITE PLAN. Development shall conform with the conceptual site plan provided by The Empire Group, with the city staff date of 5/4/2022, and attached as Exhibit A to Exhibit 2 of Resolution No. 12570. Any proposed significant change to the conceptual site plan as determined by the Zoning Administrator, shall be subject to additional action and public hearings before the Planning Commission and City Council.
- 2. CONFORMANCE TO FLOOR PLAN. The interior layout of the premises shall be in substantial conformance with the floor plans provided by The Empire Group, with a city staff date of 2/28/2022, and attached as Exhibit B to Exhibit 2 of Resolution 12570. Any proposed significant changes to the floor plan, as determined by the Zoning Administrator, shall be subject to additional action and public hearings before the Planning Commission and City Council.
- 3. MAXIMUM DWELLING UNITS/MAXIMUM DENSITY. Maximum density for a residential healthcare facility on the site shall be 115 specialized care beds and 132 minimal care units. The ratio of specialized care beds to minimal care units may be adjusted, however, the percentage of specialized care beds shall not be less than 35% of the total. Any increase in total beds or units shall be subject to Planning Commission and City Council approval as an amendment to this zoning case.
- 4. BUILDING HEIGHT LIMITATIONS. The proposed building shall not exceed 74 feet in height inclusive of rooftop appurtenances, as further detailed in the Development Plan and stipulations for case 1-ZN-2014#2.



### SITE PLAN - LEVEL 01 SCALE: 1" = 30'-0"

ZONING

### ASSESSOR'S PARCEL NO. PAR DEV

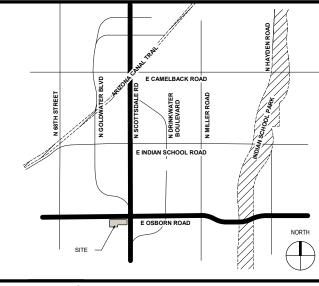
PARCEL ZONING:	D/DMU - TYPE 2 PBD DO
DEVELOPMENT	TYPE 2
PROPOSED BUILDING HEIGHT	74'
BASE BUILDING HEIGHT	66'
GROSS LOT AREA NET LOT AREA	3.59 +/- GROSS ACRES 2.58 +/- NET ACRES
SETBACKS	SCOTTSDALE ROAD 20:07 REQUIRED AND PROVIDED 71ST STREET 20'REQUIRED AND PROVIDED 05800R NOAD PREVAILING SETBACK CALCULATION: PER DEVELOPMENT STANDARDS, IN A TYPE 2 AREA, FACADE GREATER THAN 200'SHOULD BE LOCATED SUCH THAT THE PREVAILING SETBACK IS BETWEEN 25 - 33: AREA BETWEEN BACK OF CURB AND BUILDING FACADE =14144 SF FRONTAGE = 564-36' PREVAILING SETBACK = AREA/LENGTH = 13886/553.9 = 25.5, WHICH MEETS REQUIREMENTS.
STEPBACKS	PER THE ZONING ORDINANCE NO AMENDMENTS
GFAR MAXIMUM	1.4 OR 539,700 SF
GROSS FLOOR AREA	270,105 SF

130-16-114

PARKING		
VEHICULAR PARKING REQUIRED		
	0.70 PER UNIT 1.25 PER UNIT	
ASSISTED LIVING + MEMORY CAR INDEPENDENT LIVING RESTAURANT	E (.7 X 115 UNITS) = 81 SPACES (1.25 X 132) = 165 SPACES (1 PER 300 FOR 9622 SF OF RESTAURANT) = 33 SPACES	
PARKING REQUIRED	= 279 SPACES	
PARKING PROVIDED	338 SPACES	
LOWER LEVEL 01 LEVEL 01	222 SPACES 116 SPACES	
PARKING PROVIDED	338 SPACES	
ACCESSIBLE PARKING PROVIDED 13 SPACES (THESE ARE INCLUDED IN TOTAL COUNT NOTED ABOVE) BICYCLE PARKING REQUIRED = 1 PER EVERY 10 VEHICULAR PARKING PER 338 VEHICULAR PARKING		
REQUIRED = (338 X 2)/10 - 68 REQ 68 PROVIDED	UIKEU	Resolu

PROGRAM	
MEMORY CARE	31,710 GSF
	38 UNITS
ASSISTED LIVING	74,620 GSF
	77 UNITS
INDEPENDENT LIVING	126,066 GSF 132 UNITS
RESTAURANT	9,929 SF
COMMON AREAS	27,780 SF
TOTAL GROSS FLOOR AREA =	270,105 SF

### Resolution No. 12570 Exhibit A to Exhibit 2



**PROJECT DATA** SCALE: 3" = 1'-0"

VICINITY MAP SCALE: 1" = 30'-0"

### SHEET NOTES

- 01 RESIDENTIAL DROP-OFF
- 02 PROPERTY LINE 03 FIRELANE
- 04 ELECTRICAL FOUIPMENT
- 05 REFUSE COMPACTOR
- 07 45' X 12' LOADING AREA
- 08 13' X 18' LOADING AREA
- 3 A 16 LOADING ARCA
   RAMP DOWN TO PARKING LEVEL BELOW
   10 LIGHT FIXTURES ARE TO BE REPLACED WITH THE CURRENT APPLICABLE STANDARD.
   THESE FIXTURES WILL BE REPLACED AND RELOCATED AS REQUIRED TO ACCOMODATE THE REPOROSED DEVELOPMENT.
   11 BICYCLE PARKING
   20 ASEG
- 13 PASEO
- 14 (E) FIRE HYDRANT
- 15 VEHICULAR ENTRY GATE 16 ADA ACCESS ROUTE
- 17 MANHOLE 18 STREET CENTER LINE
- 19 MAIN ENTRY 20 RECYCLE CONTAINERS
- 21 (E) STREET LIGHT PBOX

- 22 (E) TRAFFIC LIGHT 23 SIGHT VISIBILITY TRIANGLE (SVT) 24 KNOX AND STROBE ACCESS SYSTEM 24 KNOX AND STROBE ACCESS SYSTEM 24 LIGHT FUTURE CONTAINS CELL TOWER ON THE POLE TRUTURE TO REMAIN IN PLACE. IF RELOCATION IS NEEDED. OWNER WILL COORDINATE WILT CELL PROVIDER FOR REQUIRED RELOCATION AND ASSOCIATED COSTS.
- 28 NEW SIDEWALK
- 29 EXISTING SIDEWALK TO REMAIN 30 UTILITY EQUIPMENT

# **EMPIRE GROUP**

6617 N Scottsdale Road, Suite 101 Scottsdale, AZ 85250

# Gensler

2575 E Camelback Road Suite 175 Phoenix, AZ 85016 United States Office Information

# SYDNOR

4806 N 78th Place Scottsdale AZ 85251 United States

Tel 6025234900 Fax 6025234949

Tel 480.206.4593

#### 🛆 Date Description

11/19/2021 Site Plan Submittal 02/23/2022 Site Plan Re-submittal 05/03/2022 Site Plan Re-submittal

### LEGEND

 PREVAILING SETBACK
 NON MOTORIZED PUBLIC ACCESS EASEMENT
 PUBLIC PLAZA EASEMENT
 25' ROW / SAFETY

### COS STAMP



Seal / Signature

### NOT FOR CONSTRUCTION

Project Name

The Osborn

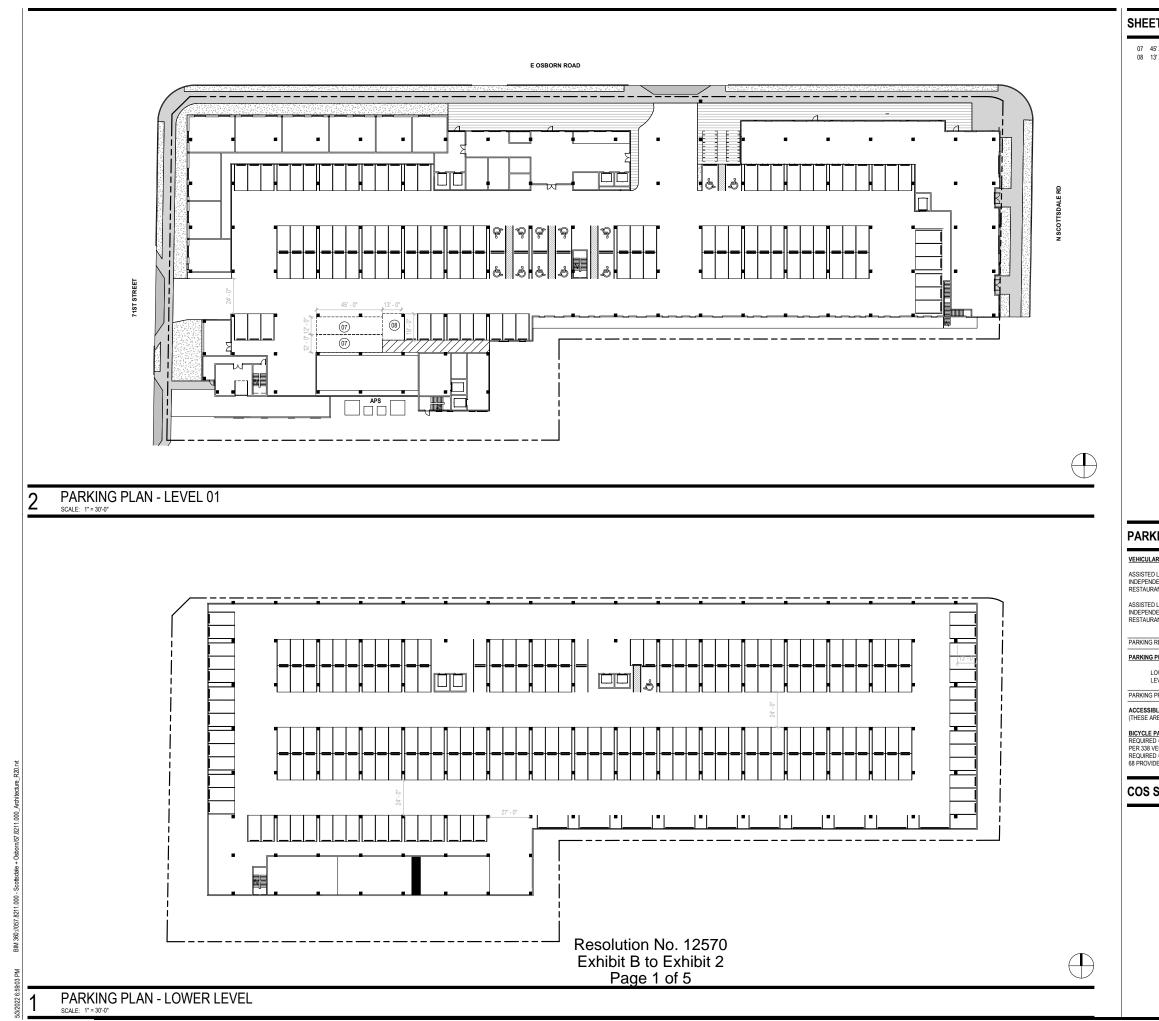
Project Number

57.8211.000

Description SITE PLAN

Scale As indicated

21.F



### SHEET NOTES

07 45' X 12' LOADING AREA 08 13' X 18' LOADING AREA

# **EMPIRE GROUP**

6617 N Scottsdale Road, Suite 101 Scottsdale, AZ 85250

# Gensler

2575 E Camelback Road Suite 175 Phoenix, AZ 85016 United States Office Information

SYDNOR

Tel 6025234900 Fax 6025234949

4806 N 78th Place Scottsdale AZ 85251 United States

Tel 480.206.4593

#### 🛆 Date Description

11/19/2021 Site Plan Submittal 02/23/2022 Site Plan Re-submittal 05/03/2022 Site Plan Re-submittal

### PARKING REQUIREMENTS

#### VEHICULAR PARKING REQUIRED

	0.70 PER UNIT 1.25 PER UNIT
ASSISTED LIVING + MEMORY CAR INDEPENDENT LIVING RESTAURANT	E (.7 X 115 UNITS) = 81 SPACES (1.25 X 132) = 165 SPACES (1 PER 300 FOR 9622 SF OF RESTAURANT) = 33 SPACES
PARKING REQUIRED	= 279 SPACES
PARKING PROVIDED	338 SPACES
LOWER LEVEL 01 LEVEL 01	222 SPACES 116 SPACES
PARKING PROVIDED	338 SPACES
ACCESSIBLE PARKING PROVIDED 13 SPACES (THESE ARE INCLUDED IN TOTAL COUNT NOTED ABOVE)	

BICYCLE PARKING REQUIRED = 1 PER EVERY 10 VEHICULAR PARKING PER 338 VEHICULAR PARKING REQUIRED = (338 X 2)/10 - 68 REQUIRED 68 PROVIDED

### COS STAMP



### NOT FOR CONSTRUCTION

Project Name

Seal / Signature

The Osborn

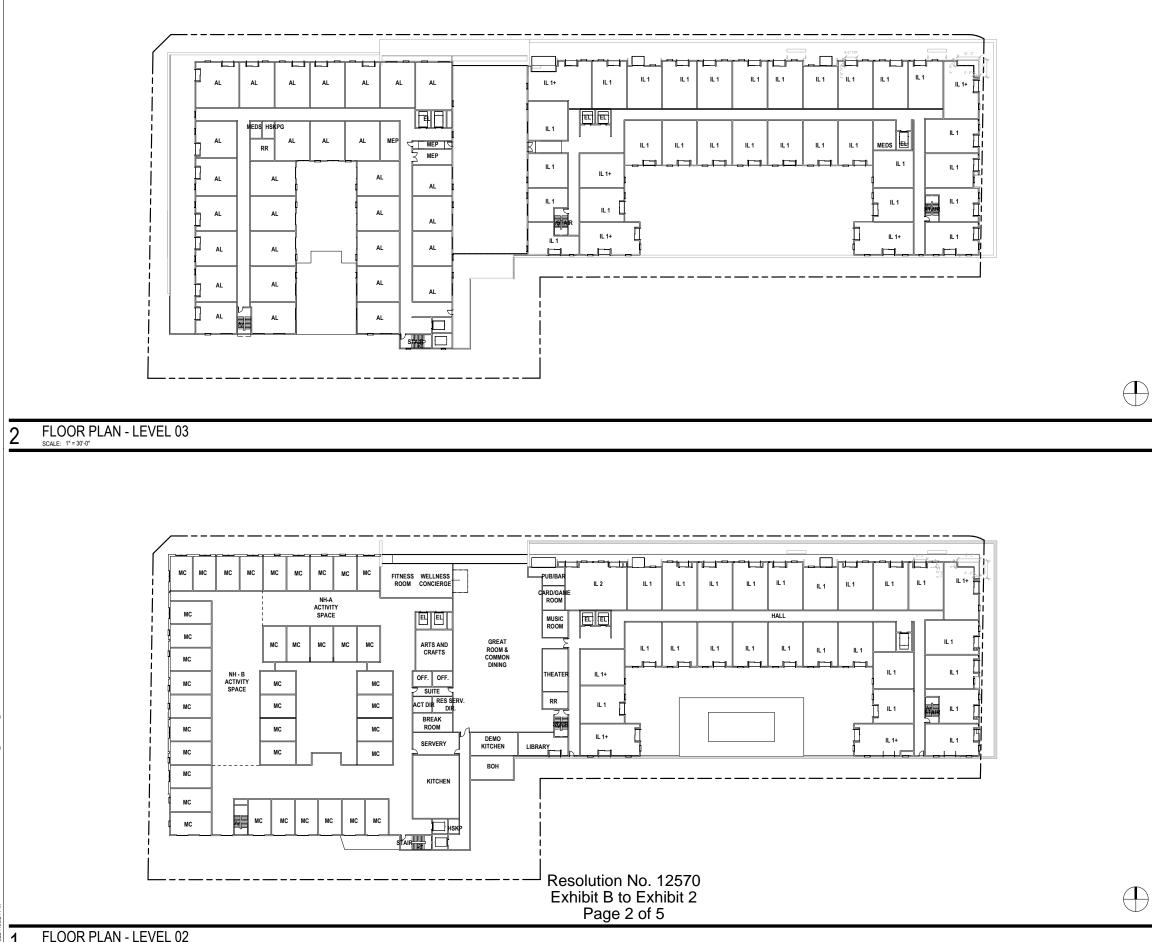
Project Number

57.8211.000

Description PARKING PLAN

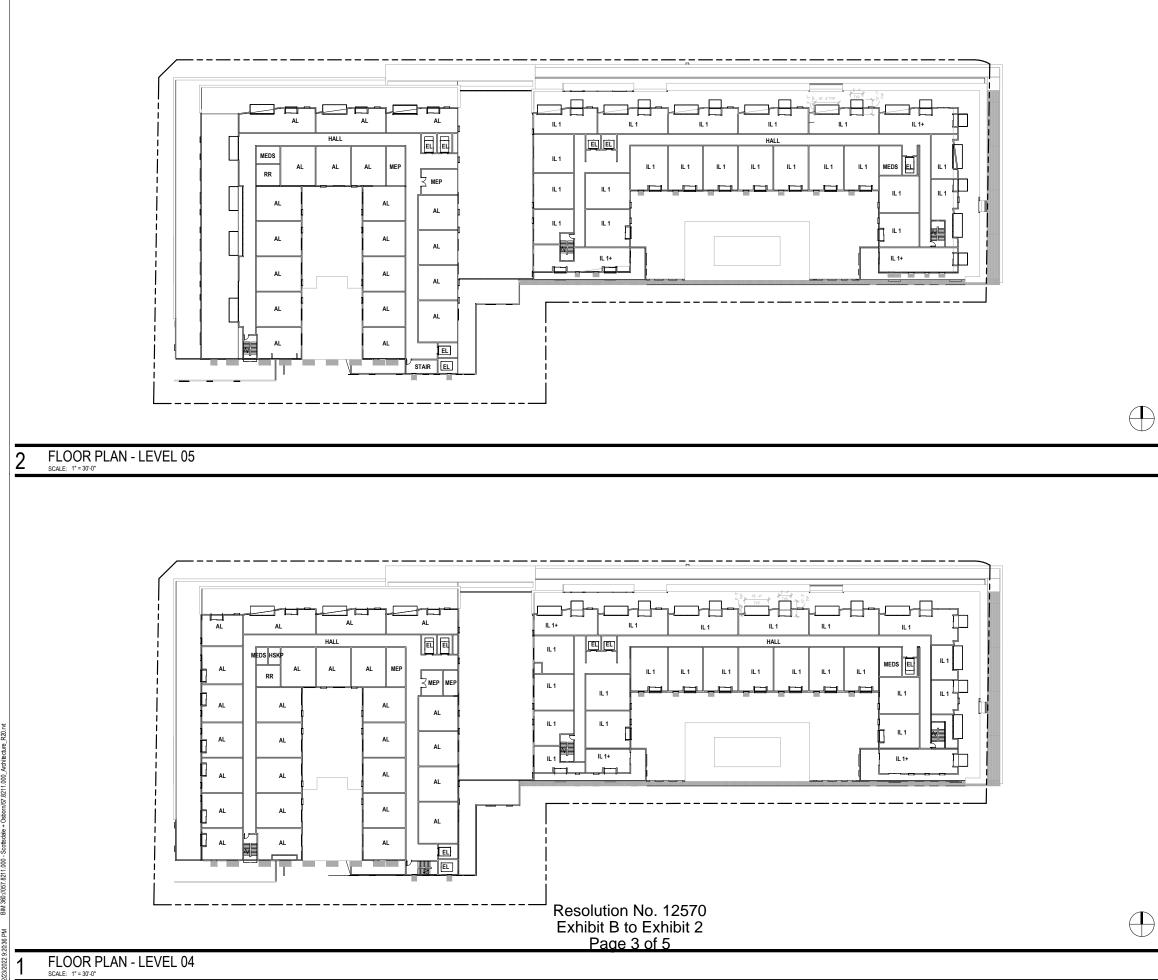
Scale As indicated

21.S

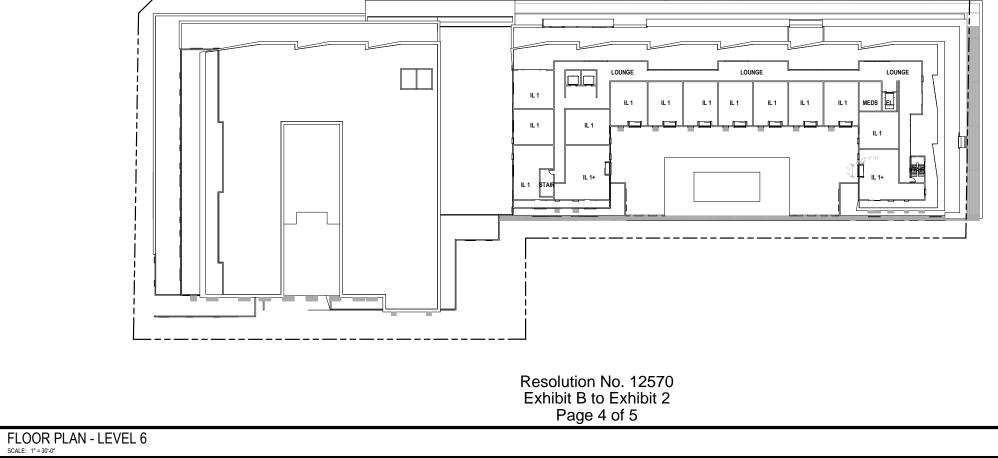


	SHEET NOTES	EMPIRE GROUP 6617 N Scottsdale Road, Suite 101 Scottsdale, AZ 85250
		Gensler           2575 E Camelback Road         Tel 6025234900           Suite 175         Fax 6025234949
		Phoenix, A2 85016 United States Office Information
		4806 N 78th Place Tel 480.206.4593 Scottsdale AZ 85251 United States
		Date Description     11/19/2021 Site Plan Submittal     02/23/2022 Site Plan Re-submittal
)		
	GENERAL NOTES	
		Seal / Signature
		NOT FOR CONSTRUCTION
		Project Name The Osborn Project Number
	KEY PLAN	57.8211.000 Description FLOOR PLAN - LEVEL 02-LEVEL 03
2	1-ZN-2014#2 &	scale 1" = 30'-0"
/	17-UP-2021 2/28//2022	21.Y_02

© 2021 G



	SHEET NOTES	EMPIRE GROUP 6617 N Scottsdale Road, Suite 101
		Scottsdale, AZ 85250
		<b>Gensier</b> 2575 E Camelback Road Sulte 175 Phoenix, A2 85016 United States Office Information
		4806 N 78th Place Tel 480.206.4593 Scottsdale Az 85251 United States
		Date Description     1/1/9/2021 Site Plan Submittal     02/23/2022 Site Plan Re-submittal
)		
	GENERAL NOTES	
		Seal / Signature
		NOT FOR CONSTRUCTION
	KEY PLAN	The Osborn Project Number 57.8211.000 Description FLOOR PLAN - LEVEL 04-LEVEL 05
)	1-ZN-2014#2 & 17-UP-2021 2/28//2022	



# **EMPIRE GROUP**

6617 N Scottsdale Road, Suite 101 Scottsdale, AZ 85250

# Gensler

2575 E Camelback Road Suite 175 Phoenix, AZ 85016 United States Office Information

Tel 6025234900 Fax 6025234949

SYDNOR

4806 N 78th Place Scottsdale AZ 85251 United States

Tel 480.206.4593

🛆 Date Description

11/19/2021 Site Plan Submittal 02/23/2022 Site Plan Re-submittal

COS STAMP

 $\bigoplus$ 



### NOT FOR CONSTRUCTION

Project Name

Seal / Signature

The Osborn

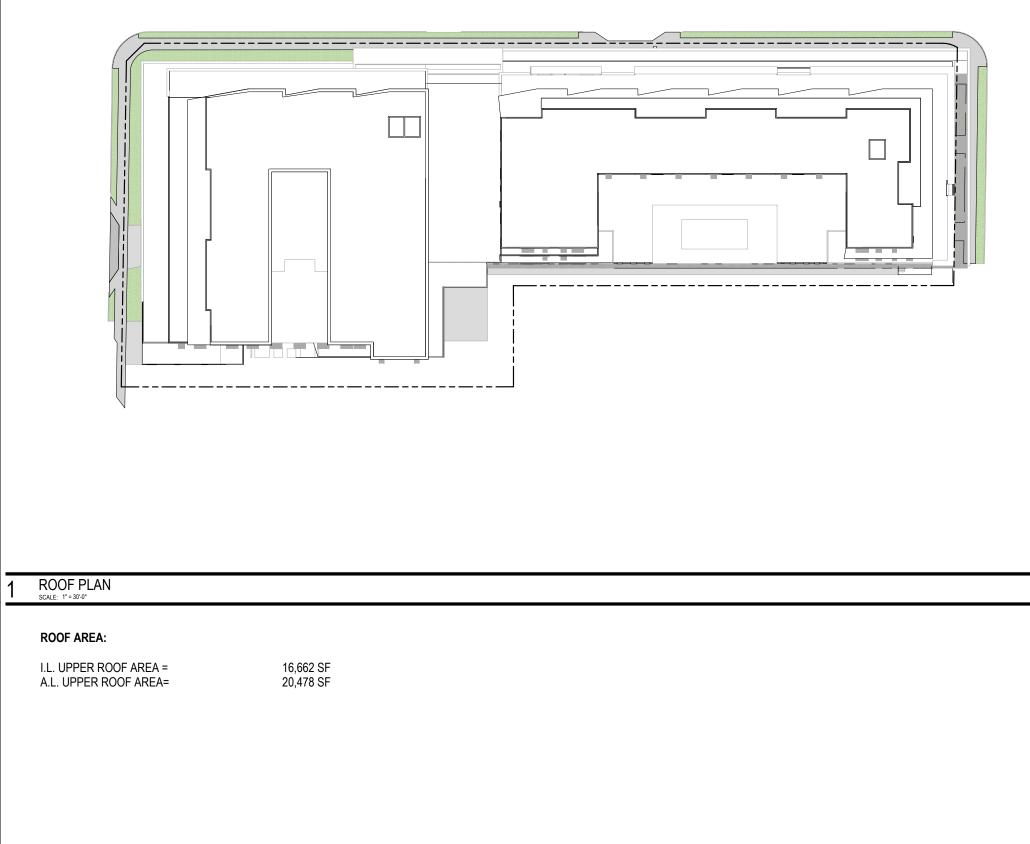
Project Number

57.8211.000

Description FLOOR PLAN - LEVEL 06

Scale 1" = 30'-0"

21.Y\_04



 $\bigoplus$ 

### **EMPIRE GROUP**

6617 N Scottsdale Road, Suite 101 Scottsdale, AZ 85250

### Gensler

2575 E Camelback Road Suite 175 Phoenix, AZ 85016 United States Office Information

SYDNOR

Tel 6025234900 Fax 6025234949

4806 N 78th Place Scottsdale AZ 85251 United States

Tel 480.206.4593

△ Date Description

11/19/2021 Site Plan Submittal 02/23/2022 Site Plan Re-submittal

COS STAMP



### NOT FOR CONSTRUCTION

Project Name

Seal / Signature

The Osborn

Project Number

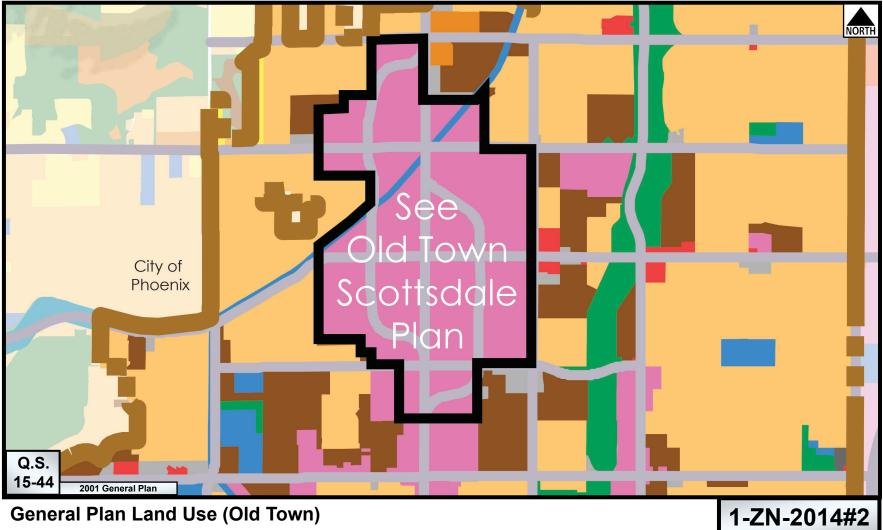
57.8211.000

Description FLOOR PLAN - ROOF

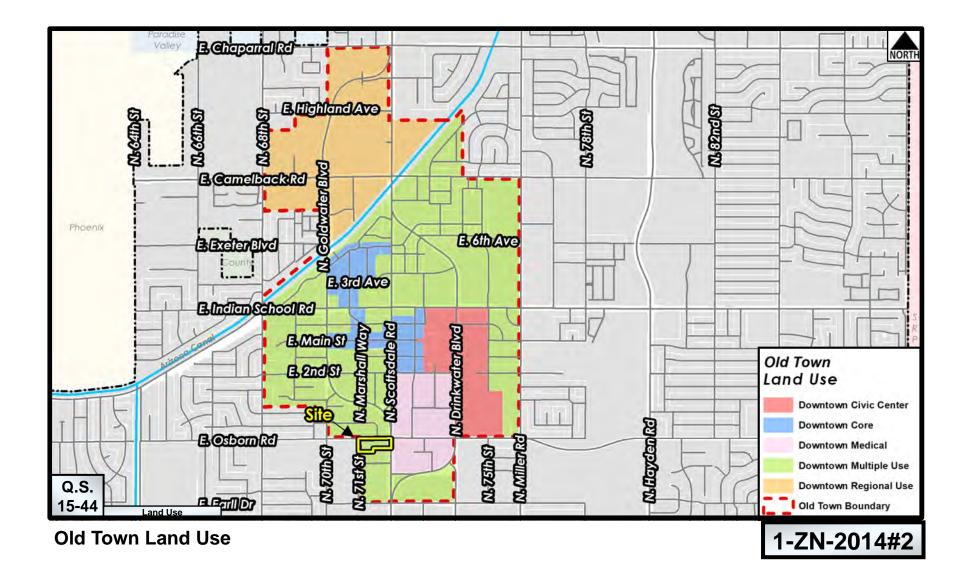
Scale As indicated

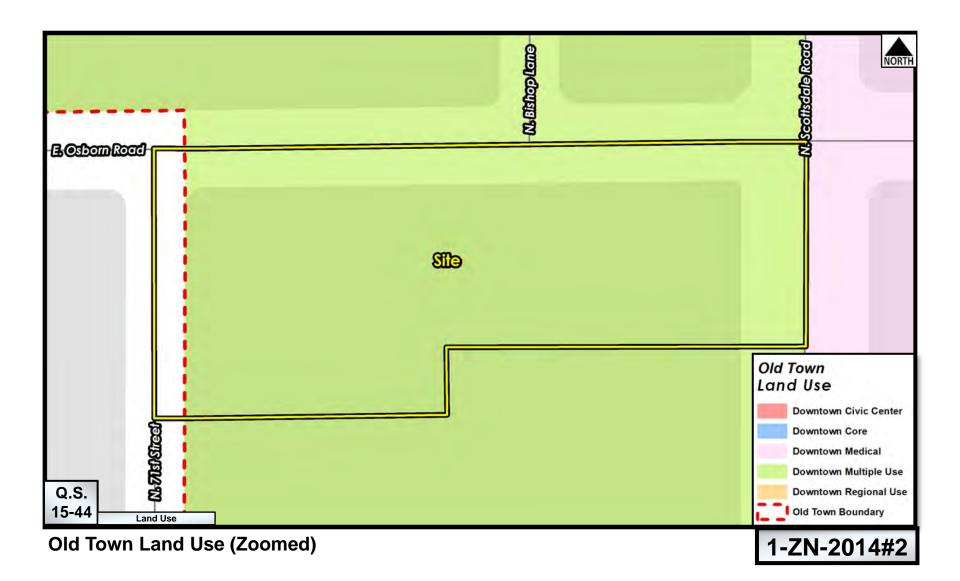
21.AA

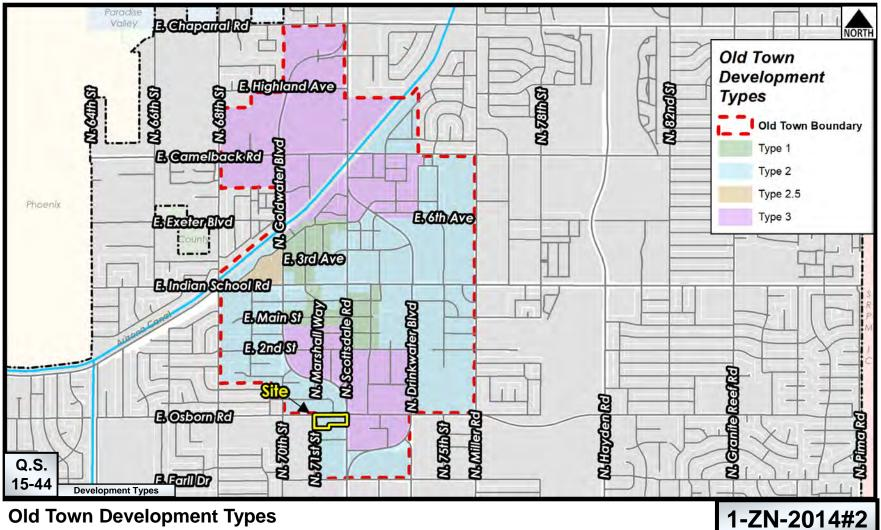
© 2021 Gensler



General Plan Land Use (Old Town)

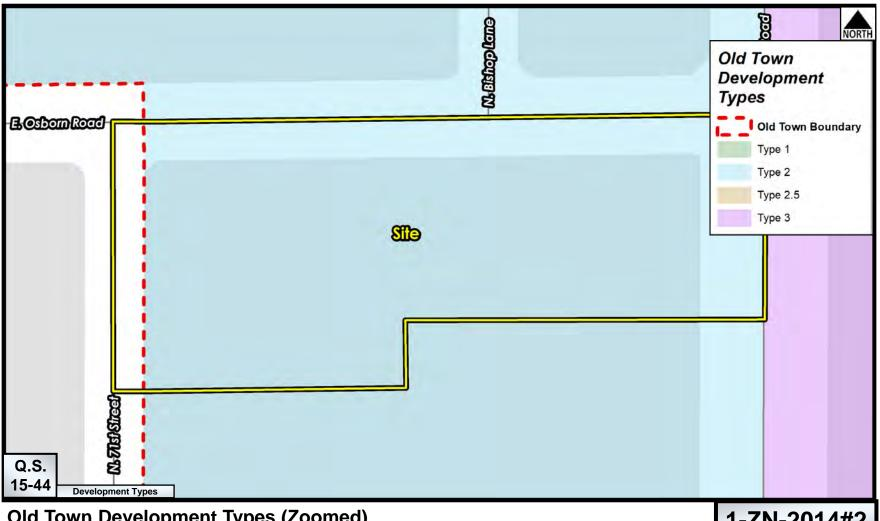






**Old Town Development Types** 

**ATTACHMENT #9** 



Old Town Development Types (Zoomed)

1-ZN-2014#2

### Development Review Board PLANNED BLOCK DEVELOPMENT OVERLAY CRITERIA ANALYSIS

In accordance with Section 6.1304.A. of the Zoning Ordinance, before the first Planning Commission hearing on a Planned Block Development Overlay (PBD) district zoning district map amendment application, the Development Review Board shall make a recommendation to the Planning Commission, regarding the proposed Development Plan (Attachment #3), based on the following criteria for development in a Type 2 Area of the Old Town Area:

1. The Development Plan shall reflect the goals and policies of the Character & Design chapter of the Downtown Plan.

GOAL CD 1: Strengthen and enhance Old Town district character with contextually compatible development.

Staff Analysis:

• The design character of the context area is comprised of a mix of small-scale and mediumscale developments that have developed over the past 50 years and has been evolving to a more contemporary design with recent developments. The proposed building form is comprised of a variety of vertical and horizontal building mass forms that would further introduce a new contemporary urban character in the area.

The Old Town Scottsdale Character Area Plan (OTP) places importance on the character created by new building design, and how it may address adjacent development and still be architecturally interesting (Character & Design Chapter, Goals CD1 and CD 9). The proposed development responds to the downtown urban environment and contextual design area by placing the building near N. Scottsdale Road and E. Osborn Road, and incorporating building forms that are distinctive, complementary, and assist in establishing urban character that respects and contributes to the existing and evolving contextual area, and the Sonoran Desert (OTP Policies CD 1.1, 1.2, and 1.4). Furthermore, the building scale, architectural features, window location, activated ground level space, and balconies assist in incorporating a human scale and a pedestrian-oriented character that accomplishes contextual compatibility and allows smooth design relationships within the established urban form, and the adjacent developments (OTP Policies CD 1.5, and 1.8).

GOAL CD 2: Development should sensitively transition in scale, height, and intensity at the Old Town boundary and between different development types.

Staff Analysis:

The proposed development is in a Type-2 area, bordering the Old Town boundary to the west and other Type-2 on the other three sides. Type-2 development may allow up to 90 feet of building height and a GFAR of 3.0. However, the proposed development plan limits the height to 74 feet and GFAR to 1.4, allowing this development to transition from the Old Town boundary and into the other Type-2 areas to the north, east, and south. With heights ranging from 55 feet to 74 feet, the scale and massing of the building has been designed to comply with the setback and stepback requirements of the Downtown District and PBD, without modification. The taller portions of the building, and location of the requested bonus height, are on the east side of the site, more than 280 feet away from the Old Town boundary.

## GOAL CD 3: Old Town development should respect and respond to the unique climate and context of the southwestern Sonoran Desert.

Staff Analysis:

 The portions of the proposed development that allow for private outdoor living spaces incorporate patios and balconies for residents that provide outdoor pedestrian comfort areas. In addition, most of the patios are recessed, and projecting overhangs allow for shading to enhance the outdoor pedestrian comfort. Inset and offset windows and building projections are incorporated to provide a variety of shade elements. The macro design elements of the buildings assist in addressing the policies of Goal CD 3; however, the finite design elements, such as landscaping, additional shade variety, and site design elements will be addressed with the Development Review Board application for the proposed development.

GOAL CD 4: Create a dynamic and connected walkable downtown through urban and architectural design.

### Staff Analysis:

The proposed development plan maintains the existing pedestrian circulation adjacent to E. Osborn Road, N. Scottsdale Road, and E. 71<sup>st</sup> Street and proposes to enhance these connections with new wider (8 feet) sidewalks with landscaping and shading. In addition, the existing pedestrian paseo that borders the north side of the Carter development, and adjacent to the south side of the subject site, will be expanded and enhanced with landscaping, specialty hardscaping, and amenities such as benches, tables, artwork, and accessible open space. These pedestrian connections around the site will continue to provide seamless interaction with the existing range of Old Town entertainment, museums, and restaurants.

GOAL CD 5: Establish an inviting and interconnected downtown public realm and open space network that is useful, safe, interesting, walkable, and comfortable to all.

### Staff Analysis:

• The proposed development incorporates new sidewalk improvements as well as trees and shrubs, that will create shade and a comfortable microclimate for the pedestrian. The existing pedestrian paseo that borders the north side of the Carter development will be expanded and enhanced with landscaping, specialty hardscaping, and amenities such as benches, tables, artwork, and accessible open space. These improvements will enrich the pedestrian experience on the streets and encourage the use of the sidewalks to get from one destination to the next.

### GOAL CD 6: Create safe, comfortable, and interesting street spaces.

### Staff Analysis:

• The proposed development incorporates new sidewalk improvements as well as trees and shrubs, that will create shade and a comfortable microclimate for the pedestrian. Sidewalks will be separated from the curb where possible to provide a buffer between the pedestrian and the street. The proposed commercial floor area at the northeast corner of the development will activate the ground level pedestrian space. Improvements such as covered walkways, buffered sidewalks, and dense landscaping will enrich the pedestrian experience on the streets and encourage the use of the sidewalks to get from one destination to the next. The proposed plant materials palette complements the evolving character of the urban

Scottsdale Development Review Board Report | Case No. 1-ZN-2014#2

built environment surrounding the site. The public art components that will be integrated with the site will provide interest and draw the public around the site.

GOAL CD 7: Incorporate a regional landscape palette that complements the downtown urban character.

Staff Analysis:

The landscape palette will complement the existing urban context by integrating desert-lush vegetation that provides an abundance of shade, color, texture and form while providing a setting for the proposed buildings. Mature desert landscaping and materials will enhance the pedestrian experience and soften the vertical and horizontal surfaces by incorporating natural shading elements. These elements help to delineate pathways, providing a unique blend of texture and filtered light to soften the outdoor space. The landscape character will incorporate trees and shrubs that will flourish in their unique urban environment while complementing the architecture and responding to specific microclimatic conditions. In review of the Development Plan, the applicant provides a specific, cohesive plant palette for use in streetscaping, pedestrian spaces, and other open space areas. As part of the subsequent Development Review Board application, the final design will demonstrate compliance with the Old Town Scottsdale Urban Design and Architectural Guidelines (OTUDAG), which will assist in promoting a regionally-supportive landscape theme.

GOAL CD 8: Integrally design lighting into the built environment.

### Staff Analysis:

• The proposed illumination levels are anticipated to comply with the Design Standards & Policies Manual for the Downtown Area, which should achieve illuminating public and private spaces, and building accents (OTP Policy CD 7.1). A comprehensive exterior lighting plan will be provided with a future Development Review Board application.

GOAL CD 9: Implement high quality architecture and urban design in Old Town.

### Staff Analysis:

• The development will promote the Scottsdale Sensitive Design Principles and comply with the applicable Old Town Scottsdale Urban Design & Architectural Guidelines. Taking cues from modern architectural design, indigenous building materials, and native landscaping materials that were approved with more recent developments, the development will provide a pedestrian-oriented urban environment with a modern, contemporary vibe. Complementary textures, colors and plant varieties will create strong aesthetic connections between existing and newly constructed developments while still maintaining a unique and identifiable character.

#### GOAL CD 10: Incorporate sustainable building practices in Old Town development.

### Staff Analysis:

 Sustainable strategies and building techniques, which minimize environmental impact and reduce energy consumption, will be emphasized. The developer intends to incorporate sustainable design elements into the building design and plans to develop in accordance with green building standards where feasible. At a minimum, the project will comply with the International Green Construction Code (IGCC) as required by the PBD district. Providing an infill redevelopment project with a mixed-use program speaks directly to sustainability. Building orientation considerations and passive solar response (shaded and recessed glazing) have been incorporated with site and building design given the Sonoran Desert climate.

GOAL CD 11: Infrastructure design should positively contribute to Old Town identity.

Staff Analysis:

- Infrastructure improvements will be unified within the Old Town context, improving the current condition and pedestrian experience in the area. Above ground mechanical equipment will be located within below-grade vaults (OTP Policy 11.3), where feasible, and properly screened through the use of decorative walls and/or landscaping when needed (OTUDAG Guideline 9). Refuse/ recycling services and loading areas will be screened from public street view as to minimize their negative aesthetic, odor and circulation impacts. Recycling and waste reduction techniques will be emphasized within the residential buildings, as well as for the supporting uses.
- 2. The site development standards and building form shall be in conformance with the Downtown Plan Urban Design & Architectural Guidelines.

Staff Analysis:

The proposed building is broken into two main masses with 5-stories on the west side of the property (71<sup>st</sup> Street) and 6-stories on the east (Scottsdale Road). The building height steps away from the west to east accommodating the required building stepback requirements adjacent to the Downtown Boundary. The development complies with all required building setback and stepback requirements as approved with the previous development plan (1-ZN-2014). The request includes an increase in building height from 66 feet to 74 feet by utilizing the bonus provisions of the Planned Block Development District. Other than the increase in building height there are not any amendments proposed to the existing development standards.

The building design provides variation, movement, various textures and hierarchy of massing to create visual interest and varied proportions. The buildings have a strong base to firmly anchor the building to the ground plane. Depending on the orientation, building stepbacks are implemented at the 2<sup>nd</sup>, 4<sup>th</sup>, 5<sup>th</sup> and 6<sup>th</sup> floor levels to further break up the massing. Recessed balconies are provided in some areas, with projecting balconies in others, that modulate the building form and reduce the scale of the exterior walls throughout the project.

The pedestrian environment will be enhanced through the expansion of an existing pedestrian paseo on the south side of the subject site, widened sidewalks that are buffered from the street, and covered walkways.

3. The Development Plan shall incorporate standards for development within 350 feet of the Downtown Boundary that address appropriate transitions in building heights between the proposed development and the zoning districts abutting or adjacent to the development.

Staff Analysis:

 The proposed development is in a Type-2 area, bordering the Old Town boundary to the west. Type-2 development may allow up to 90 feet of building height and a GFAR of 3.0. However, the proposed development plan limits the height to 74 feet and GFAR to 1.4, allowing this development to transition from the Old Town boundary and into the other Type-2 areas to the north, east, and south. With heights ranging from 55 feet to 74 feet, the scale and massing of the building has been designed to comply with the setback and stepback requirements of the Downtown district and PBD, without modification. The taller portions of the building, and location of the requested bonus height, are on the east side of the site, more than 280 feet away from the Old Town boundary.

4. The Development Plan shall incorporate standards for development in the Downtown Regional Use - Type 2 or Downtown Medical - Type 2 Areas, and within 100 feet of the Downtown Multiple Use - Type 2 or Downtown Civic Center - Type 2 Areas, that address appropriate transitions in building heights between the proposed development and the Downtown Multiple Use - Type 2 or Downtown Civic Center - Type 2 Areas.

### Staff Analysis:

- The development is not within the Downtown Regional Use Type 2 or Downtown Medical Type 2 Areas.
- 5. The Development Plan for development within 100 feet of a Type 1 Area shall incorporate standards that address appropriate landscape materials and transitions in building heights between the proposed development and the Type 1 Area.

### Staff Analysis:

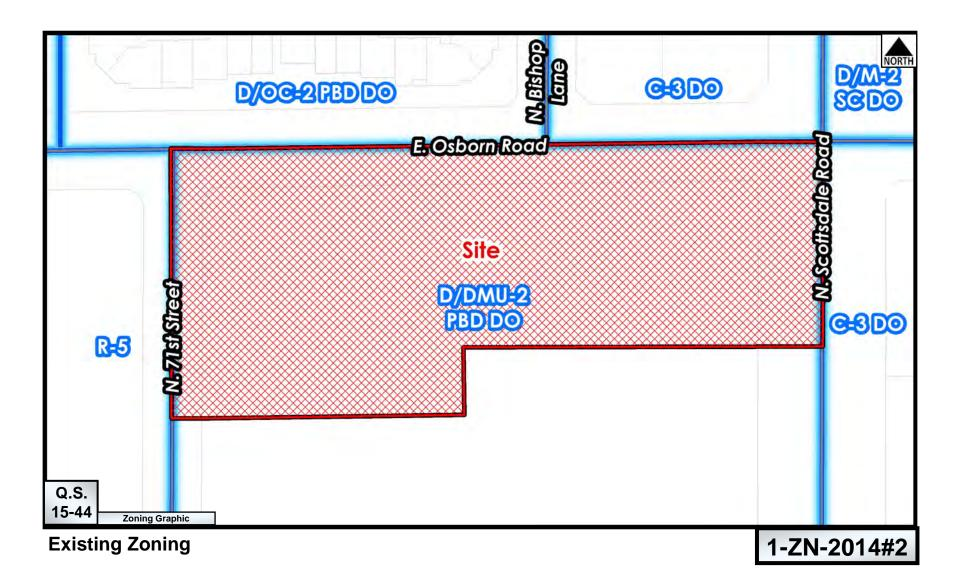
- The Property is not within 100 feet of a Type-1 Area.
- 6. The Development Plan shall incorporate standards for development adjacent to public streets that include sidewalks, pedestrian linkages, building forms, and architectural features, that address human scale and pedestrian orientation.

### Staff Analysis:

- The proposed design of the building incorporates a variety of building forms and architectural features. The variety of building heights, overhangs, windows, patios, balconies, materials, and the building massing assist in providing definition to the building that contributes to providing human scale and a pedestrian oriented active street frontage. Active street frontages with covered walkways are provided along N. Scottdale Road and E. Osborn Road, with access to the commercial space that is planned to be a restaurant. The existing pedestrian paseo that borders the north side of the Carter development will be expanded and enhanced with landscaping, specialty hardscaping, and amenities such as benches, tables, artwork, and publicly accessible open space.
- 7. The pedestrian circulation shall be accessible and easy to navigate and incorporate open space and pedestrian linkages to the public pedestrian circulation network.

### Staff Analysis:

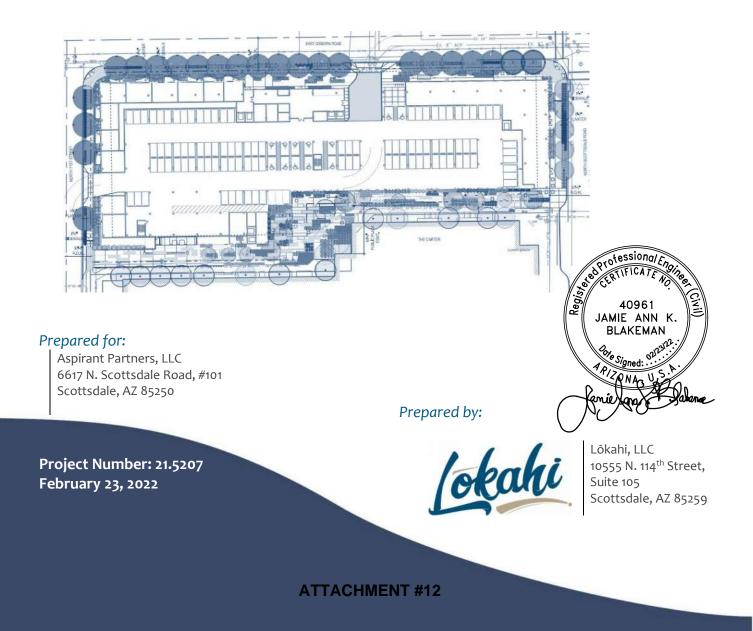
In conformance with the Old Town Scottsdale Character Area Plan, the existing network of pedestrian linkages will be celebrated and enhanced with the proposed development. As previously stated, the proposed development plan maintains the existing pedestrian circulation adjacent to E. Osborn Road, N. Scottsdale Road, and E. 71<sup>st</sup> Street and proposes to enhance these connections with new wider (8 feet) sidewalks with landscaping and shading. In addition, the existing pedestrian paseo that borders the north side of the Carter development will be expanded and enhanced with landscaping, specialty hardscaping, and amenities such as benches, tables, artwork, and accessible open space. These pedestrian connections around the site will continue to provide seamless interaction with the existing range of Old Town entertainment, museums, and restaurants.



# Scottsdale and Osborn Senior

# Living

Transportation Impact & Mitigation Analysis







### 1. INTRODUCTION AND EXECUTIVE SUMMARY

### 1.1. PURPOSE OF REPORT AND STUDY OBJECTIVES

Lōkahi, LLC (Lōkahi) was retained by Aspirant Partners, LLC to complete a Aspirant Partners, LLC for the proposed Scottsdale and Osborn Senior Living development. The objective of this Transportation Impact & Mitigation Analysis is to analyze the traffic related impacts of the proposed development to the adjacent roadway network. See **Figure 1** for the vicinity map.

### 1.2. EXECUTIVE SUMMARY

The Scottsdale and Osborn Senior Living development will be located on the southwest corner of Scottsdale Road and Osborn Road in Scottsdale, Arizona.

The proposed development will include a total of 265 units. At the time of this study, the exact breakdown of the 265 units is unknown at this time. For the purposes of this study, it was assumed there will be 151 independent living units, 76 assisted living units, and 38 memory care units. Additionally, there will be 9,000 square feet of commercial space. The commercial space will be divided into approximately 3,600 square feet of retail and 5,400 square feet of restaurant space.

This Transportation Impact and Mitigation Analysis includes:

- Level of service analysis of existing conditions for the weekday AM and PM peak hours
- Trip Generation for the existing and proposed development
- Trip Generation comparison for the existing and proposed development
- Level of service analysis for the opening year (2023) weekday AM and PM peak hours
  - o 2023 No Build
  - o 2023 Build

The following are the five (5) existing intersections included in this study:

- Osborn Road and 70<sup>th</sup> Street (1)
- Osborn Road and 71<sup>st</sup> Street (2)
- Osborn Road and Bishop Lane (3)
- Scottsdale Road and Osborn Road (4)
- Scottsdale Road and Drinkwater Boulevard (5)



### CITIZEN REVIEW & NEIGHBORHOOD INVOLVEMENT REPORT The Osborn

February 21, 2022

### Overview

This Citizen Review Report is being performed in association with a request for a Conditional Use Permit and modification to the previously approved zoning of Downtown Mixed-Use Type 2 Planned Block Development with Downtown Overlay (D/DMU- Type 2 PBD DO) to allow for a residential health care facility on an approximately 3.59+/- acre site located at the southwest corner of Scottsdale Road and Osborn Road. This proposal is in conformance with the City of Scottsdale's newly adopted 2035 General Plan and the Old Town Scottsdale Character Area Plan. This Citizen Review Report will be updated throughout the process.

The entire project team is sensitive to the importance of neighborhood involvement and creating a positive relationship with property owners, residents, business owners, homeowners associations, and other interested parties. Communication with these parties will be ongoing throughout the process. Work on compiling a list of impacted and interested stakeholders and neighborhood outreach began prior to the application filing and will also continue throughout the process. Communication with impacted and interested parties has taken place with verbal, written, electronic, and door-to-door contact.

### **Community Involvement**

The outreach team has been communicating with neighboring property owners, HOA's, and community members by telephone, one-on-one meetings, and door-to-door outreach since <u>July 2021</u>. The outreach team visited **over 215 residential neighbors and nearby businesses** to get their feedback on the project. A majority of this feedback was favorable to this proposal.

Surrounding property owners, HOAs and other interested parties were noticed via first class mail regarding the project and provided information on a Virtual Open House that was held on Thursday, November 18, 2021. The distribution of this notification **EXCEEDED** the City's 750' radius mailing requirements as specified in the Citizen Review Checklist. A detailed

description and visuals for the project were posted online as well as an opportunity for neighbors to provide comments/questions by phone or by email to the development team. The website and its accessibility date/time were posted on the Early Notification Sign on the property and the website was available for longer than the advertised time. There were 24 views of the online website. The development team did not receive any emails or phone calls with questions or comments. However, the development team will continue to be accessible by phone and email to ensure that surrounding property owners and neighbors have ongoing opportunities to comment and ask questions.

A vital part of the outreach process is to allow people to express their concerns and understand issues and attempt to address them in a professional and timely matter. Again, the entire team realizes the importance of the neighborhood involvement process and is committed to communication and outreach for the project.

<u>Attachments:</u> Notification Letter Notification List Affidavit of Posting



#### SCOTTSDALE DEVELOPMENT REVIEW BOARD KIVA-CITY HALL 3939 DRINKWATER BOULEVARD SCOTTSDALE, ARIZONA Thursday, June 16, 2022 \*SUMMARIZED MEETING MINUTES\*

- PRESENT: Linda Milhaven, Councilmember Barney Gonzales, Planning Commissioner Doug Craig, Vice Chair Shakir Gushgari, Design Member Michal Ann Joyner, Development Member Ali Fakih, Development Member – attended electronically Jeff Brand, Design Member – attended electronically
- ABSENT: None

STAFF:Brad CarrGreg BloembergChris ZimmerEric AndersonBryan CluffLorraine CastroLexie HartleyKatie PoslerMark KertisCaitlyn GulsvigJesús MurilloRyan Garofalo

### CALL TO ORDER

Councilmember Milhaven called the meeting of the Development Review Board to order at 1:01 PM.

### ROLL CALL

A formal roll call was conducted confirming members present as stated above.

#### PUBLIC COMMENT - NON-AGENDIZED ITEMS

Public Comment time is reserved for citizens to comment on non-agendized items that are within the Development Review Board's jurisdiction. No official Development Review Board action can be taken on the items.

## NO SPOKEN OR WRITTEN PUBLIC COMMENT RECEIVED AT HEARING FOR NON-AGENDIZED ITEMS.

### ADMINISTRATIVE REPORT - Brad Carr, AICP, LEED-AP

- 1. Identify supplemental information, if any, related to June 16, 2022 Development Review Board agenda items, and other correspondence.
  - \* Note: These are summary action minutes only. A complete copy of the meeting audio/video is available on the Development Review Board website at: <u>http://scottsdale.granicus.com/ViewPublisher.php?view\_id=36</u>

### **MINUTES**

2. Approval of the June 16, 2022 Development Review Board Meeting Minutes.

VICE CHAIR CRAIG MOVED TO APPROVE THE JUNE 2, 2022 DEVELOPMENT REVIEW BOARD MEETING MINUTES AS PRESENTED, 2ND BY BOARD MEMBER GUSHGARI. THE MOTION PASSED UNANIMOUSLY IN FAVOR BY COUNCILMEMBER MILHAVEN, COMMISSIONER GONZALES, VICE CHAIR CRAIG, BOARD MEMBERS GUSHGARI, JOYNER, FAKIH, AND BRAND WITH A VOTE OF SEVEN (7) TO ZERO (0).

### CONSENT AGENDA

3. 3-PP-2006#3 (Sonoran Sky Replat)

Request for re-approval of a preliminary plat to establish a 13-lot residential subdivision, including amended standards, on a +/- 40-acre site, located between the N. 122nd Street and N. 124th Street alignments, and between E. Paraiso Dive and E. Pinnacle Peak Road, with Single-family Residential, Environmentally Sensitive Lands (R1-130/ESL) zoning.

Staff Contact: Jesus Murillo, 480-312-7849

Applicant Contact: Zach Hill, 602-313-7206

ITEM MOVED TO THE REGULAR AGENDA FOR FULL PRESENTATION. VICE CHAIR CRAIG MOVED TO APPROVE CASE 3-PP-2006#3, 2ND BY BOARD MEMBER JOYNER. THE MOTION PASSED IN FAVOR BY COUNCILMEMBER MILHAVEN, VICE CHAIR CRAIG, BOARD MEMBERS GUSHGARI, JOYNER, FAKIH, AND BRAND WITH A VOTE OF SIX (6) TO ONE (1), WITH COMMISSIONER GONZALES DISSENTING.

### **REGULAR AGENDA**

4. <u>40-DR-2021 (Dual Drive-Thru Restaurants Pima Road)</u>

Request for approval of a site plan, landscape plan, and building elevations for two new drivethrough restaurants on a +/- 1.5-acre-site located at 15236 N. Pima Road, with Highway Commercial (C-3) zoning.

Staff Contact: Katie Posler, 480-312-2703

Applicant Contact: Neil Feaser (602) 955-3900

VICE CHAIR CRAIG MOVED TO APPROVE CASE 40-DR-2021, 2ND BY BOARD MEMBER BRAND. THE MOTION PASSED IN FAVOR BY COUNCILMEMBER MILHAVEN, COMMISSIONER GONZALES, VICE CHAIR CRAIG, BOARD MEMBERS GUSHGARI AND BRAND WITH A VOTE OF FIVE (5) TO ONE (1), WITH BOARD MEMBER JOYNER DISSENTING AND BOARD MEMBER FAKIH RECUSING.

5. <u>49-DR-2021 (Craft Mixed Use Development)</u>

Request for approval of a site plan, landscape plan and building elevations for an addition to an existing 13,996 square foot office/retail building, consisting of 9 new residential units and 822 square feet of commercial floor area, on a +/- 0.58-acre parcel located at 4237 N. Craftsman Court, with Downtown, Retail Specialty, Type 1, Downtown Overlay (D/RS-1 DO) zoning. Staff contact is Greg Bloemberg, 480-312-4306

Applicant contact is Mark Tomecak, 602-619-7751

BOARD MEMBER BRAND MOVED TO APPROVE CASE 49-DR-2021 WITH ADDITIONAL STIPULATIONS FOR INCORPORATING THE NEWEST ELEVATIONS AS PRESENTED AT THE HEARING, AN ADDITIONAL REVEAL ON THE BUILDING, AND EXTENDING THE COVERED WALKWAY ON THE NORTH BUILDING, 2ND BY VICE CHAIR CRAIG. THE MOTION PASSED UNANIMOUSLY IN FAVOR BY COUNCILMEMBER MILHAVEN, COMMISSIONER GONZALES, VICE CHAIR CRAIG, BOARD MEMBERS GUSHGARI, JOYNER, FAKIH, AND BRAND WITH A VOTE OF SEVEN (7) TO ZERO (0). 6. <u>1-ZN-2014#2 (The Osborn Residential Health Care Facility)</u>

Pursuant to the requirements of the Planned Block Development (PBD) overlay district, Zoning Ordinance Section 6.1304.A., the Development Review Board shall provide a recommendation to the Planning Commission regarding the proposed Development Plan, including proposed site development standards, for a zoning district map amendment to amend an existing development plan and zoning stipulations (1-ZN-2014) to allow for development of a residential healthcare facility with +/- 247 units/beds, including both minimal and specialized care, and approximately 9,000 square feet of commercial space on a +/- 3.59 gross acre site located at 3380 N. Scottsdale Road, with Downtown/ Downtown Multiple Use Type-2, Planned Block Development, Downtown Overlay (D/DMU-2 PBD DO) zoning.

Staff Contact: Bryan Cluff, 480-312-2258

Applicant Contact: Michele Hammond, 480-385-2753

BOARD MEMBER JOYNER MOVED TO FORWARD A RECOMMENDATION OF APPROVAL TO THE PLANNING COMMISSION FOR CASE 1-ZN-2014#2, 2ND BY VICE CHAIR CRAIG. THE MOTION PASSED UNANIMOUSLY IN FAVOR BY COUNCILMEMBER MILHAVEN, COMMISSIONER GONZALES, VICE CHAIR CRAIG, BOARD MEMBERS GUSHGARI, JOYNER, AND BRAND WITH A VOTE OF SIX (6) TO ZERO (0), WITH BOARD MEMBER FAKIH RECUSING.

7. <u>30-DR-2021#2 (Portico aka Belgravia One Scottsdale PUII)</u>

Request for approval of the site plan, landscape plan, building elevations, and proposed locations of Public Art for eight (8) new, 5-story multi-family residential buildings with 112 units in 97,000 square feet of building area, on a +/- 5.4-acre site located at 19701 N. Scottsdale Road, with Planned Regional Center, Planned Community Development (PRC PCD) zoning.

Staff Contact: Chris Zimmer, 480-312-2347 Applicant Contact: Kurt Jones, 602-452-2729

BOARD MEMBER GUSHGARI MOVED TO APPROVE CASE 30-DR-2021#2 WITH REVISED STIPULATIONS REQUESTED BY THE APPLICANT AT THE HEARING AND AN ADDITIONAL STIPULATION FOR DELINEATION OF DRIVE AISLES AT THE ENTRY, 2ND BY BOARD MEMBER JOYNER. THE MOTION PASSED IN FAVOR BY COUNCILMEMBER MILHAVEN, VICE CHAIR CRAIG, BOARD MEMBERS GUSHGARI, JOYNER, AND FAKIH WITH A VOTE OF FIVE (5) TO TWO (2), WITH BOARD MEMBER BRAND AND COMMISSIONER GONZALES DISSENTING.

8. <u>33-DR-2021 (Gentry on the Green)</u>

Request for approval of the site plan, landscape plan, and building elevations for Phases 1A and 1B of Gentry on the Green, which includes two new, 4-story buildings totaling 582 dwelling units and approximately 7,300 square feet of commercial space on a +/- 14.7-acre site located at 7979 E. Camelback Road, with Planned Unit Development, Planned Shared Development (PUP PSD) zoning.

Staff Contact: Bryan Cluff, 480-312-2258

Applicant contact: Jessica Damschen, 858-490-2344

BOARD MEMBER GUSHGARI MOVED TO APPROVE CASE 33-DR-2021 FOR APPROVAL OF PHASE 1A ONLY WITH AMENDED STIPULATIONS AND PHASE 1B BUILDING DESIGN TO RETURN AT A LATER DATE TO THE DEVELOPMENT REVIEW BOARD FOR FURTHER REVIEW, 2ND BY BOARD MEMBER JOYNER. MOTION PASSED IN FAVOR BY COUNCILMEMBER MILHAVEN, VICE CHAIR CRAIG, BOARD MEMBERS GUSHGARI, JOYNER, AND BRAND WITH A VOTE OF FIVE (5) TO ONE (1), WITH COMMISSIONER GONZALES DISSENTING AND BOARD MEMBER FAKIH RECUSING.

### **ADJOURNMENT**

With no further business to discuss, the regular meeting of the Development Review Board adjourned at 3:58 PM.

**City Notifications – Mailing List Selection Map** 

The Osborn Residential Health Care Facility

